Dear Colleagues and Friends,

Welcome to Milan! Milan is one of the most important and stylish cities in Italy. In recent times, Milan is experiencing a sort of rebirth: it has received national and international recognitions for being one of the cities with the best quality of life, where the urban redevelopment projects of the last few years have contributed in making it an extremely contemporary and interesting city.

The University o74

Milano-Bicocca was founded as autonomous organization on June 10th 1998. The University was established with the aim of making Research the strategic foundation of all institutional activities. Research is meant as expansion of knowledge, as enhancement of training, a vehicle through which is organized the relationship with the territory, that also gives a strong contribution to the development of the productive system. Today, the University of Milano-Bicocca is a multidisciplinary University which trains professionals in various fields: economics and statistics, legal, scientific, medical, sociological, psychological and pedagogical.

At IALE2019 we are expecting 1000 delegates, from more than 60 countries, to hear 5 plenary presentations. We are hosting about 750 presentations in several parallel sessions and symposia. More than 200 posters will also be displayed during IALE 2019. Together we will focus on different aspects of landscape ecology and the challenges of the Anthropocene. Our sessions and symposia are clustered into twenty broad thematic areas: biocultural landscapes, biodiversity conservation, disturbances in landscapes, education & citizen science, from landscape pattern to functions, future: scenarios and new landscapes, geography and landscape ecology, green and blue infrastructures, history, dynamic and transformations of landscapes, landscape planning, restoration of habitats and landscapes, socio-economic-ecological systems, specific landscapes, technologies and landscape ecology, theory of landscape ecology, urban regions and vegetation science and landscape ecology. From these session, a number of special issues of scientific journals will be produced, illustrating the dedication of IALE community to record the ideas, results and conclusions of their presentations.

All delegates of IALE 2019 world congress are aware of world's current environmental problems, related largely to increases of human population, and the needs of mankind in the Anthropocene. In IALE 2019 we will unite researchers and practitioners from different disciplines to work together towards the common goal of working for an ecologically sustainable planet.

A special thanks to our symposia organizers, and to scientific and organizing committees, for their enthusiasm and for putting and together an exciting and stimulating scientific program. A grateful thanks to IALE International, our sponsors (Cariplo Foundation and MDPI Journals), to volunteer students who help the secretariat, and to the University of Milano-Bicocca.

Finally, we thank you congress delegates, for participating in IALE2019, and for building together an intellectually rich and diverse congress. We hope that you have a fruitful and rewarding week, and that your stay in Milan wil be both scientifically and culturally memorable.

Kind Regards, Emilio Padoa-Schioppa Christine Fürst Gioia Gibelli





Editor-in-Chief Prof. Dr. Andrew Millington

Message from the Editor-in-Chief

Land is the only open access journal covering all aspects of land science, and it is a pioneering platform for publishing on land system science. Our editorial board is comprised of eminent scholars and we aim to publish high quality research and scholarship. By addressing important global issues across the broad sweep of land science, e.g., urbanization, land grabbing and ecosystem services, *Land* promotes an understanding which will lead to solutions that will benefit human wellbeing and environmental sustainability.

Aims and Scope

Land (ISSN 2073-445X) is an international and crossdisciplinary open access journal of land use/land change, land management, land system science and landscape, etc. It publishes reviews, regular research papers, communications and short notes, without restriction on the length of papers. Our aim is to encourage scientists to publish their experimental and theoretical research in as much detail as possible in order that results can be reproduced.

The scope of Land includes:

All aspects of land use and land cover change Land systems science Land-related issues in climate, ecology, environmental sciences and geosciences Land management, including the application of ecosystem services approaches Livelihoods, food security and supply chains in relation to land issues Land tenure, including disputes and land grabs Landscape planning, conservation and management

Editorial Office

Land Editorial Office land@mdpi.com MDPI, St. Alban-Anlage 66 4052 Basel, Switzerland Tel: +41 61 683 77 34 Fax: +41 61 302 89 18 www.mdpi.com mdpi.com/journal/land

Congress chairs

Emilio Padoa-Schioppa (University of Milano-Bicocca, Italy)

Christine Fürst (*Martin Luther University Halle-Wittenberg, Germany; IALE International*) Gioia Gibelli (*SIEP-IALE Italy*)

Scientific committee

Andrew Bennet (La Trobe University, Australia) Danilo Boscolo (University of São Paulo, Brasil) Henry Bulley (University of New York, USA) Veerle van Eetvelde (University of Ghent, Belgium) Francisco Javier Escobedo (Universidad del Rosario in Bogotá, Colombia) Almo Farina (University of Urbino, Italy) Christine Fürst (Martin Luther University Halle-Wittenberg, Germany) Gioia Gibelli (SIEP-IALE Italy) Simona Gradinaru (University of Bucharest, Romania) Jochen Jaeger (Concordia University in Montreal, Canada) Federica Larcher (University of Turin, Italy) Xiuzhen Li (East China Normal University, P.R. China) Isabel Loupa Ramos (Technical University of Lisbon, Portugal) Fausto Manes (University of Rome, Italy) Paola Mairota (University of Bari, Italy) Marc Metzger (Edinburgh University, UK) Jess Neumann (University of Reading, UK) Emilio Padoa-Schioppa (University of Milano) Irene Petrosillo (Unversity of Salento, Italy) Gloria Pungetti (University of Sassari, Italy; University of Cambridge, UK) Robert Scheller (NC State University, USA) Werner Rolf (Technical University of Munich, Germany) Thomas Wrbka (University of Wien, Austria)

Organizing committee

Emilio Padoa-Schioppa (SIEP-IALE, University of Milano-Bicocca, Italy) Gioia Gibelli (SIEP-IALE – Italy) Margherita del Castillo (Opera d'Arte, Congress Secretariat)

Luca Bisogni (SIEP-IALE – Italy) Claudia Canedoli (University of Milano-Bicocca, Italy) Angela Colucci (SIEP-IALE – Italy) Serena D'Ambrogi (SIEP-IALE – Italy) Olivia Dondina (University of Milano-Bicocca, Italy) Rodolfo Gentili (University of Milano-Bicocca, Italy) Elena Gissi (IUAV Venezia) Giovanna Pezzi (SIEP-IALE – Italy) Federica Larcher (SIEP-IALE – Italy) Paola Mairota (University of Bari – Italy) Elisa Morri (University of Urbino - SIEP-IALE) Gloria Pungetti (University of Sassari, Italy; University of Cambridge, UK)

Conference secretariat

Società Cooperativa Opera d'Arte srl via Arese 18 - 20159 MILANO e mail: info@operadartemilano.it

Conference venue

University of Milano-Bicocca – Italy Piazza dell'Ateneo Nuovo 1 – 2016 Milano



Registration & Information desk

The registration/information desk will be located in building U6, ground floor, and will remain open throughout the conference staffed during the following working times:

٠	Monday 1 st July	11:30 - 19:00
٠	Tuesday 2 nd July	08:00 - 18:00
٠	Wednesday 3 rd July	08:00 - 14:00
٠	Thursday 4 th July	08:00 - 18:00
•	Friday 5 th July	08:00 - 16:00

Badges

For security reason and catering purposes please make sure you wear your conference badge.

Conference bags & delegate manuals

Please make sure that you insert a business card or a name card in your bag. Please also write your name in your delegate program, and do not leave either your book or bag unattended at the conference at any time. Free of charge replacements are not available.

Oral presentations

Oral presenters are asked to take the presentation to technician in slide centre as soon as possible after arrival and at least in the morning You are reminded to be in the room 5/10 minutes before the start of your session to meet with the session chair and check final details.

Poster sessions

Poster presenters should refer to information board in registration area to check which board number has been allocated to them. Appropriate material to hang the poster will be provided at registration desk. The organizer do not take any responsibility for posters not removed at the endo of the congress.

Messages

Messages for delegates received at registration desk will be posted on the message board at registration. You are welcome to use the message board to contact fellow delegates

Certificate of attendance

Certificate of attendance are available in your delegate material.

Refreshments & Drinks reception

The registration fee includes the welcome drink on Monday evening, coffee breaks and three light lunch on Tuesday, Thursday and Friday

Luggage room

On Monday and Friday there will be a luggage storage service. Please ask to registration desk.

Excursions and short courses

Instructions for excursions and short courses on Wednesday are available in the envelop distributed during registration

Language

The official language of the congress in English

Congress team contacts

Margherita del Castillo +39 3398047977

E-mail: iale2019.info@unimib.it

Code of Conduct

IALE2019 values the diversity of views, expertise, opinions, backgrounds, and experiences reflected among IALE members and the broader landscape ecology community, and is committed to providing a safe, productive and welcoming environment for all participants of IALE2019 World Congress. IALE meetings and events can serve as an effective forum to consider and debate science-relevant viewpoints in an orderly, respectful, and fair manner. This Code of Conduct is important to promoting diversity and creating an inclusive, supportive, and collaborative environment for all peoples.

All IALE meetings and events participants – including, but not limited to, attendees, speakers, volunteers, exhibitors, IALEstaff, members of the media, vendors, and service providers (hereinafter "participants") – are expected to abide by this IALE 2019 Code of Conduct. This Code of Conduct applies in all venues, including ancillary events and social gatherings, and on-line forums and discussions associated with the IALE2019.

Expected behaviour

- Treat all participants with kindness, respect and consideration, valuing a diversity of views and opinions (including those you may not share).
- Communicate openly, with respect for other participants, critiquing ideas rather than individuals.
- Refrain from demeaning, discriminatory, or harassing behaviour and speech directed toward other participants.
- Be mindful of your surroundings and of your fellow participants. Alert IALE2019 staff if you notice a dangerous situation or someone in distress.
- Respect the rules and policies of the meeting venue, IALE2019-contracted facility, or any other venue.

Unacceptable behaviour

- Harassment, intimidation, or discrimination in any form. Harassment includes speech or behaviour that is not welcome or is personally offensive. behaviour that is acceptable to one person may not be acceptable to another, so use discretion to be certain respect is communicated. Harassment intended in a joking manner still constitutes unacceptable behaviour.
- Examples of unacceptable behaviour include, but are not limited to:
- Physical or verbal abuse of any participant
- Unwelcome or offensive verbal comments or exclusionary behaviour related to age, appearance or body size, employment or military status, ethnicity, gender identity and expression, individual lifestyle, marital status, national origin, physical or cognitive ability, political affiliation, sexual orientation, race, or religion
- Inappropriate physical contact
- Unwanted sexual attention
- Use of sexual or discriminatory images in public spaces or in presentations
- Deliberate intimidation, stalking, or following
- Harassing photography or recording, including taking photographs or recording of another individual's oral presentation or poster without the explicit permission of that individual and of IALE2019
- Sustained disruption of talks or other events
- Bullying behaviour
- Retaliation for reporting unacceptable behaviour

Immediate serious threat to public safety

Anyone experiencing or witnessing behaviour that constitutes an immediate or serious threat to public safety at any time should contact local law enforcement (by calling 112) and immediately notifying facility security.

Reporting Unacceptable Behaviour

If you are not in immediate danger but feel that you are the subject of unacceptable behaviour, have witnessed any such behaviour, or have other concerns, please notify an IALE2019 staff member (as soon as possible) who can work with appropriate IALE leadership to resolve the situation. All reports will be treated seriously and responded to promptly.

Once ESA is notified staff will discuss the details first with the individual filing the complaint, then any witnesses who have been identified, and then the alleged offender before determining an appropriate course of action. Confidentiality will be maintained to the extent that it does not compromise the rights of others.

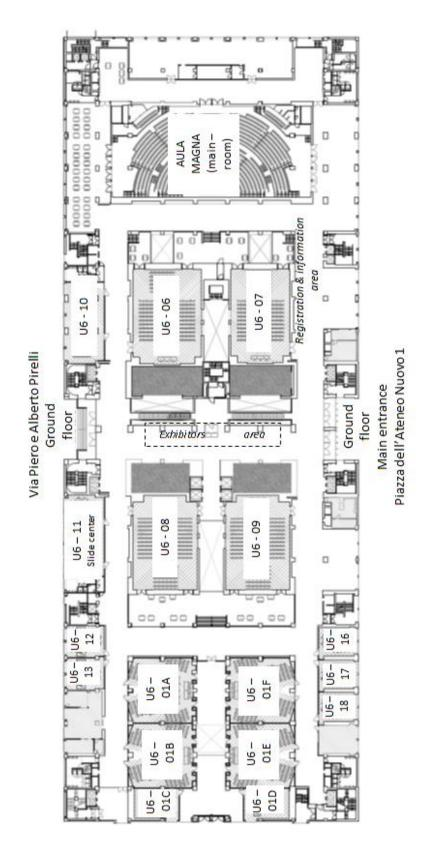
Consequences

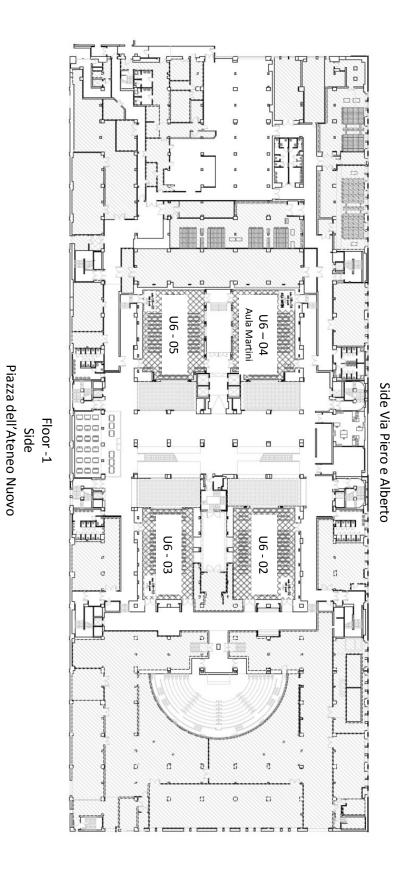
Anyone requested to stop unacceptable behaviour is expected to comply immediately.

IALE2019 staff (or their designee) or security may take any immediate action deemed necessary and appropriate, including removal from the meeting or event without warning or refund.

Floorplans

Floorplans Ground Floor





Plenary Speakers Biography and Abstracts

Landscape Ecology in a Changing Climate: Science, Society and Action

(Monday 1st July)

Harini Nagendra

Azim Premji University, India

In this talk, I look back at changes in the field of landscape ecology, many of which I have personally experienced as a landscape ecologist over the past twenty-five years. Landscape ecology has emerged as a leading area of study over the past decades, focused at the intersection of geography and ecology. This research area has witnessed impressive growth. Stimulated by advances in remote sensing technologies and computing capabilities, a detailed ecological understanding of pattern-to-process relationships has emerged over time. With time, it became clear that the study of landscape transformations requires a deep understanding of social, cultural and economic drivers of change. Understanding the role of biophysical and ecological processes is necessary, but by no means sufficient. Landscape ecology has creatively transformed itself in response to this challenge, blending insights from cultural ecology and human geography. In doing so, landscape ecology has changed in character, from a multi-disciplinarity research domain, to one that is fundamentally inter-disciplinary.

In today's times, when climate change and urbanization are transforming the face of the earth in unprecedented ways, another change is required in the field. Landscape ecology is urgently needed to engage with, inform and stimulate action in diverse, creative, transdisciplinary ways. A major challenge for landscape ecologists is to engage with practice, education and action, and provide transformative research that can respond to these emerging and future needs. I draw on the changing landscape of academic literature, as well as my own work - based in India, but with collaborative research in South Asia, Latin America, Europe and the USA – to discuss changes in landscape ecology over a long time period, and outline some critical challenges for landscape ecologists in future decades.



Harini Nagendra bio sketch

Harini Nagendra is a Professor in Sustainability at Azim Premji University, Bangalore, India, where she anchors the Centre for Urban Sustainability in India. Over the past 20 years, she has been at the leading edge of research examining conservation in forests and cities from the perspective of both landscape ecology and social justice. For her interdisciplinary research and practice, she has received a number of awards including a 2009 Cozzarelli Prize from the US National Academy of Sciences, 2013

Elinor Ostrom Senior Scholar award, and 2017 Clarivate Web of Science award. Her publications include the books "Nature in the City: Bengaluru in the Past, Present and Future" (Oxford University Press, 2016) and "Cities and Canopies: The Tree Book of Indian Cities" (Penguin, 2019) as well as recent publications in Nature, Nature Sustainability, and Science. She writes regularly on public science issues in newspapers, blogs and other fora. Professor Nagendra engages with international science and policy through her current and past participation on the Future Earth Steering Committees of Diversitas, Global Land Project, and Programme for Ecosystem Change and Society.

Managing Earth's Landscapes Towards a Better Future

Erle Ellis

University of Maryland

(Monday 1st July)

For millennia, human societies have been reshaping landscapes to sustain themselves. Now, anthropogenic landscapes cover more than three quarters of Earth's land, wild habitats are shrinking, human populations continue to grow, the planet is heating up, and species are rapidly going extinct. Under such conditions, is it still possible to make enough space for nonhuman nature to thrive together with humanity over the long term? To move towards a better future for life on land we must first recognize that human societies gained the capacity to grow and develop over the long-term not by using up and destroying environments, but rather by evolving ever greater scales of social and material exchange supported by increasingly productive agroecosystems. Can this capacity to evolve economies of scale be leveraged to create a better future not only for humanity but also for nonhuman nature? The answer depends on all of us. The nature we sustain on this planet will be the nature we work to make space for together.



Erle Ellis bio sketch

Erle Ellis is Professor of Geography and Environmental Systems at the University of Maryland, Baltimore County (UMBC) where he directs the Laboratory for Anthropogenic Landscape Ecology (http://ecotope.org/people/ellis). His research investigates the ecology of human landscapes at local to global scales to inform sustainable stewardship of the biosphere in the Anthropocene. His recent work examines long-term changes in Earth's ecology produced by human societies (anthroecology; anthromes). Other projects include online tools for global synthesis of local knowledge (GLOBE) and inexpensive tools for mapping landscapes in 3D

(Ecosynth). He is a member of the Anthropocene Working Group of the International Commission on Stratigraphy, a Fellow of the Global Land Programme and a Senior Fellow of the Breakthrough Institute. He teaches environmental science and landscape ecology at UMBC, and has taught ecology at Harvard's Graduate School of Design. His first book, *Anthropocene: A Very Short Introduction* was published by Oxford University Press in 2018.

Anthropocene Challenges to Urban systems, models, actors, landscapes; Metropolis to Megacity: a dialogue between teacher and scholar.

(Thursday 2nd July)

Grahame Shane bio (the "teacher")

Grahame Shane studied at the Architectural Association, London (AA Dipl 1969), and at Cornell for an M.Arch (Urban Design 1972) and an Architectural and Urban History PhD (1978) with Professor Colin Rowe.

He taught at the AA in the 1970's for Alvin Boyarsky and at Bennington College, before starting at Columbia in the 1980's, in Urban Design since 1991.



He has lectured widely and published in Europe, USA and Asia.

He co-edited "Sensing the 21st Century City: Close-Up and Remote" (Architectural Design 2005) and is the author of Recombinant Urbanism: Conceptual Modeling in Architecture, Urban Design and City Theory (2005) and Urban Design Since 1945; a Global Perspective (2011).

Ed Wall bio (the "scholar")

Ed is Academic Leader Landscape at the University of Greenwich and Visiting Professor at Politecnico di Milano. In 2017 he was City of Vienna Visiting Professor 2017: Urban culture, public space and the future – Urban equity and the global agenda (TU Wien/SKuOR). He is currently an external examiner at the Architecture Association in London.

Ed completed his PhD in the Cities Programme at the London School of Economics (LSE) exploring relations between different ways that public spaces have been made and remade in London. Ed initially trained in landscape architecture in Manchester (MMU) and urban design, under Michael Sorkin, in New York (CCNY).

Ed has written widely, including for journals Urban (2013), Landscape: The Journal of the Landscape Institute



(2011, 2012) and Topos (2011) and essays for Teaching Landscape (2018), Representing Landscapes: Analogue (2018), OASE 98(2017), Questo Metropolitan Architecture (2015), Revising Green Infrastructure: Concepts Between Design and Nature (2014), Educating Architects (2014) and Infrastructural Urbanism: Addressing the In-Between (2011). Ed has written several books, most recently he has co-edited, with Tim Waterman, Landscape and Agency (2017). In 2015 he founded, with Alex Malaescu, Testing-Ground: The Journal of Landscapes, Cities and

Territories. Currently, Ed is guest editing a future landscape issue of Architectural Design (AD).

A voice outside landscape ecology - From genetics to artificial intelligence: the brilliant intuitions of Primo Levi on the destiny of Man

Gianfranco Pacchioni

University Milano-Bicocca (Friday 5th July)

Artificial intelligence, human genetics, brain-machine interface, tissue engineering, are just some of the several technologies that are profoundly modifying the relationship between Man and the surrounding environment at a speed never experienced before. Future scenarios are largely unpredictable, except that our species is rapidly evolving towards something completely different, with no parallel in the entire history of humanity. Perhaps *Homo sapiens* is coming to an end, and is going to be replaced by something that we do not know yet how to define. But there are people who had very keenly sensed this, and who tried to warn us: Primo Levi. In his fantastic novels, written more than half a century ago, the author of *If This is a Man* has clearly predicted processes and technologies that are gradually taking shape, and are becoming reality. With consequences for our society and environment that at the moment we can only try to imagine, not without some anxiety.




Gianfranco Pacchioni bio-sketch

Gianfranco Pacchioni received his PhD at the Freie Universität Berlin in 1984. He worked at the IBM Almaden Research Center, and at the Technical University of Munich. Since 2000 he is Full Professor at the University of Milano Bicocca where he is presently Vice Rector for Research and where he has been Director of the Department of Materials Science for several years. He has published more than 500 papers and given about 400 invited talks on the electronic structure of oxides and their surfaces and interfaces, defects in oxides, supported metal clusters,

and catalysis. His work has received 23.000 citations, with an h-index of 80 (source: Web of Science). He received several awards and is Fellow of the Accademia Nazionale dei Lincei (2014), the Academia Europaea (2012), and the European Academy of Sciences (2009).

Exhibitors



Springer Journal "Landscape Ecology

Springer journal *Landscape Ecology* is the flagship journal of the **International Association for Landscape Ecology**. It publishes theoretical, methodological, and empirical studies that help better understand and improve the ecology and sustainability of landscapes.

Oxford University Press

Oxford University Press publishes some of most respected and prestigious books and journals in the world. A wide range of current and relevant new titles are on display at the meeting. Please visit our booth or <u>www.oup.com</u> to take advantage of a 30% discount (use code EXIALE19 which is valid for 2 months).



We are particularly delighted to announce the publication this week of *Essentials of Landscape Ecology* (by Kimberly With), a major new resource for students and instructors of landscape ecology. The author is attending the conference in person and will be available to sign advance copies of her book.



sustainability

an Open Access Journal by MDPI







an Open Access Journal by MDPI

MDPI

MDPI is an academic open access publisher of peer-reviewed journals established in 1996 and based in Basel, Switzerland. MDPI publishes 205 diverse peer-reviewed, scientific, open access, electronic journals, including Sustainability (launched in 2009; Impact Factor 2.075), Climate (launched in 2013; Scopus 1.95), Land (launched in 2012; Scopus 2.15). MDPI has published the research of 263,500 individual authors, and become one of the leading open access publishers in the world. All our content is open access, distributed under a Creative Commons License. MDPI is a member of COPE, STM and OASPA

CONGRESS PROGRAM

MONDAY, 1st July 2019

11.30	Registration opening Building U6, ground floor
14:30 -15:00	
	Congress Opening
	Room: Aula Magna
15:00 - 15:45	PLENARY TALK
	Room: Aula Magna
	Landscape Ecology in a Changing Climate: Science, Society and Action
	Harini Nagendra
	Azim Premji University, India
	Coffee break
16:15 - 17:00	PLENARY TALK
	Room: Aula Magna
	Managing Earth's Landscapes Towards a Better Future
	Erle Ellis
	University of Maryland, USA
17:00 - 18:30	IALE missions, visions, awards and travel supports
	Chaired by Christine Fürst and Rob Scheller
18:30 - 19:00	Poster session 1
	Groundfloor
19:00	Welcome cocktail

TUESDAY, 2 th July 2019	
	PLENARY TALK
8.30- 10.00	Anthropocene Challenges to Urban systems, models, actors, landscapes; Metropolis to Megacity: a dialogue between teacher and scholar.
	Grahame Shane and Ed Wall

Tuesday, 2 July 2019	
10.30-12.30	
	Symposium 19 - Promoting Ecosystem Services for Sustainable Development Goals Room: Aula Magna Session Organisers: Wenwu Zhao ¹ , Yihe Lu ² , Manish Kumar Goyal ⁵ , Francesco Cherubini ³ , Walter Musakwa ⁴ , Richard Ross Shaker ⁶ , Stefani Daryanto ⁷ ¹ Faculty of Geographical Science, Beijing Normal University, ² Research Center for Eco-Environmental Sciences, Chinese Academy of Sciences, ³ Norwegian University of Science and Technology, ⁴ University of Johannesburg, ⁵ Indian Institute of Technology Indore, ⁶ Ryerson University, ⁷ Indiana University – Purdue University Indianapolis
10.30-10.45	
10.45-11.00	T_0982 The impact urban expansion on the environment in Harare, Zimbabwe Walter Musakwa ¹ , Innocent Chirisa ² , Emmanuel Fundisi ^{3 1} Department of Town and Regional Planning, University of Johannesburg, ² University of Zimbabwe, ³ Department of Geography and Energy Studies University of Johannesburg
11.00-11.15	T0042 Linking ecosystem services with Sustainable Development Goals based on expert knowledge Wenwu Zhao ¹ , Siqi Yang ¹ , Ting Hua ¹¹ Beijing Normal University
11.15-11.30	T0055 Effects of vegetation exposure on the well-being of urban inhabitants Cynnamon Dobbs ¹ , Carolina Cordova ¹¹ Center for modeling and monitoring ecosystems, Universidad Mayor
11.30-11.45	T0126 Spatiotemporal patterns, relationships, and drivers of China's agricultural ecosystem services from 1980 to 2010: A multiscale analysis Deyong Yu ¹¹ Beijing Normal University
11.45-12.00	T0521 The role of Landscape sustainability science within the framework of forest Biodiversity and global change impacts Luque Sandra ¹¹ IRSTEA-National Research Institute of Science and Technology for Environment and Agriculture UMR TETIS Land, environment, remote sensing and spatial information
12.00-12.15	
12.15-12.30	T0332 Pathways from payments for ecosystem services to positive socioeconomic outcomes Xutong Wu ¹¹ Peking University

	Tuesday, 2 July 2019
10.30-12.30	
	Symposium 30 - Mapping and monitoring farmland biodiversity and ecosystem
	services
	Room: U6 - 02
	Session Organisers: Felix Herzog ¹ , Yunhui Liu ² , Majid Iravani ³ , Tian Xiang Yue ⁴
	¹ Agroscope, ² China Agricultural University, ³ University of Alberta / Alberta Biodiversity Monitoring
	Institute, ⁴ Chinese Academy of Sciences
10.30-10.45	Introduction to Symposium 30
10.45-11.00	T0743 The past present and future fragmentation in the Swedish landscape, as contribution to loss
	of biodiversity
	Anna Allard ¹ , Henrik Hedenås ¹ , Marcus Hedblom ² , Sven Adler ¹ , Pernilla Christensen ¹¹ Landscape
	Analysis, Forest Resource management, SLU, Umea, ² Landscape Analysis, Forest Resource
	management, SLU, Uppsala
11.00-11.15	
	monitoring "ÖBM Kulturlandschaft" Stefan Schindler ¹ , Gebhard Banko ¹ , Dietmar Moser ¹ , Martin Neuwirth ¹ , Stefan Lackner ¹ , Roland
	Grillmayer ¹¹ Environment Agency Austria
11.15-11.20	
11.15-11.20	analyses of two data-sets of BINATS I and II
	Kathrin Pascher ¹ , Christa Hainz-Renetzeder ² , Bärbel Pachinger ³ , Thomas Frank ¹ ¹ University of Natural
	Resources and Life Sciences, Vienna (BOKU), Department of Integrative Biology and Biodiversity
	Research, Institute of Zoology, ² University of Natural Resources and Life Sciences, Vienna (BOKU),
	Department of Landscape, Spatial and Infrastructure Sciences, Institute of Landscape Development,
	Recreation and Conservation Planning (ILEN), ³ University of Natural Resources and Life Sciences,
	Vienna (BOKU), Department of Integrative Biology and Biodiversity Research, Institute of Integrative
	Nature Conservation Research
11.20-11.25	
11 25 11 20	Petra Dieker ¹ , Heike Kappes ¹ , Sebastian Klimek ¹ , Jens Dauber ^{1 1} <i>Thünen Institute of Biodiversity</i>
11.25-11.30	T0813 Linking farmland bird species to land use data in a national landscape monitoring programme
	Christian Pedersen ¹ , Svein Olav Krogli ¹¹ Norwegian Institute of Bioeconomy Research
11.30-11.45	
	Felix Herzog ¹ , Klaus Ecker ² , Alex Indermaur ¹ , Gisela Lüscher ¹ , Susanne Riedel ¹ , Eliane Meier ¹
	¹ Agroscope, ² Swiss Federal Institute for Forest, Snow and Landscape Research WSL
11.45-12.00	T0731 Assessing farmland ecosystem services in Canadian prairies: contributing knowledge to
	decision-making systems
	Majid Iravani ^{1,2} , Marian Weber ³ , Shannon R. White ² , Monireh Faramarzi ¹ Watershed Science
	Modelling Laberatory, Department of Earth and Atmospheric Sciences, Faculty of Science, University
	of Alberta, Canada, ² Alberta Biodiversity Monitoring Institute, Department of Biological Sciences,
	University of Alberta, Canada, ³ InnoTech Alberta, Canada
12.00-12.15	T0675 Exploring long term monitoring data to establish agro-ecological patterns in grassland at
	landscape scales for comparison with innovative grassland farming practices.
	Lisa Norton
12.15-12.30	
	farmland biodiversity
	Armin Benzler ¹ , Daniel Fuchs ^{2 1} Federal Agency for Nature Conservation (BfN) Germany, ² PAN GmbH

	Tuesday, 2 July 2019	
10.30-12.30		
	Symposium 10 - Using landscape simulation models to help balance conflicting	
	goals in a changing forest: from timber production to carbon sequestration and	
	biodiversity conservation	
	Room: U6 - 03	
	Session Organisers: Anouschka Hof ¹ , Miguel Montoro Girona ² , Caren Dymond ³	
	¹ Wageningen University, ² Swedish University of Agricultural Sciences, ³ Ministry of Forests, Lands and	
	Natural Resource Operations, Government of British Columbia	
10.30-10.45	Introduction to Symposium 10	
10.45-11.00		
	carbon in New England, USA Matthew Duveneck ¹ , Jonathan Thompson ¹¹ Harvard Forest, Harvard University	
	Watthew Daveneck , Jonathan monipson <i>Marvara rolest, narvara oniversity</i>	
11.00-11.15	T0421 Are there potential conflicts among renewable energy, biodiversity, and ecosystem services?	
	Scenario analysis of land use management and selection among renewable energy alternatives	
	Chihiro Haga ¹ , Marimi Maeda ¹ , Takanori Matsui ¹ , Takashi Machimura ^{1 1} Osaka University	
11.15-11.30		
	Caren Dymond ¹ , Krysta Giles-Hansen ² , Patrick Asante ¹ Government of British Columbia, ² Ecora	
11.30-11.45	T0510 Forest decision support system as tools for multi-objective landscape level planning - applications of the Swedish Heureka system	
	Johanna Lundström ¹ , Karin Öhman ¹ , Tomas Lämås ^{1 1} Swedish University of Agricultural Sciences	
11.45-12.00		
	predictions of a forest landscape model	
	Jun Ma ¹ , Xiangming Xiao ² , Rencang Bu ³ , Yuanman Hu ^{3 1} Fudan University, ² University of Oklahoma,	
	³ Institute of Applied Ecology, Chinese Academy of Sciences	
12.00-12.15	T0108 Disturbance interaction research within forested landscapes Fortin Marie-Josee ¹ , Brian Sturtevant ^{2 1} University of Toronto, ² Institute for Applied Ecosystem Studies,	
	Northern Research Station, USDA Forest Service	
12.15-12.30		
	Johan Svensson ¹ , Jakub Witold Bubnicki ² , Bengt Gunnar Jonsson ³ , Grzegorz Mikusinski ¹¹ Swedish	
	University of Agricultural Sciences, ² Mammal Research Institute Polish Academy of Sciences, ³ Mid	
	Sweden University	

Tuesday, 2 July 2019	
10.30-12.30	
	Symposium 09 - Scoping with future challenges in mountain landscapes
	Room: Aula Martini (U6 - 04)
	Session Organisers: Uta Schirpke ^{1,2} , Genxu Wang ³ , Jie Gong ⁴ , Ulrike Tappeiner ^{1,2} , Georg Leitinger ¹ , Emilio Padoa-Schioppa ⁵ , Fausto Manes ⁶ , Per Angelstam ⁷
	¹ University of Innsbruck, Department of Ecology; ² Eurac Research, Institute for Alpine Environment, ³ Institute of Mountain Hazards and Environment, Chinese Academy of Sciences, ⁴ Lanzhou University, ⁵ University of Milano-Bicocca, ⁶ University of Roma - La Sapienza,
	⁷ Swedish University of Agricultural Sciences
10.30-10.45	Introduction to Symposium 09
10.45-11.00	P0135 Benefits beyond borders: global progress with transboundary conservation in mountain
	areas

	Bastian Bertzky ¹ , Lucy Bastin ¹ , Melanie Weynants ¹ , Daniel Viviroli ¹¹ European Commission, Joint Research Centre (JRC), Ispra, Italy
11.00-11.15	T0881 Ecosystem services in the European Alps – a comparison across different socio-ecological
11.00 11.15	sites
	Riccardo Santolini ¹ , Lukas Egarter Vigl ² , Stefan Marzelli ³ , Mauro Masiero ⁴ , Annemarie Polderman ⁵ ,
	Tadej Kogovsek ^{6 1} Università di Urbino, ² EURAC, ³ Ifuplan, ⁴ Università di Padova, ⁵ Institute for
	Interdisciplinary Mountain Research Austrian Academy of Sciences, ⁶ The Institute of the Republic of
	Slovenia for Nature Conservation
11.15-11.30	T0753 Networks of Protected Areas as governance instrument for sustainable territorial
	development and green economy
	Andrea Omizzolo ¹ , Luca Cetara ¹ , Maria Prezioso ² , Maria Coronato ² ¹ Eurac Research, ² University of
	Rome "Tor Vergata"
11.30-11.45	T0326 Land use intensification rather than land cover change affects ecosystem services provision
	in the river Adige basin (Italy)
	Mattias Gaglio ¹ , Elisa Soana ¹ , Vassilis Aschonitis ² , Giuseppe Castaldelli ¹ , Elisa Anna Fano ¹¹ Department
	of Life Sciences and Biotechnology, University of Ferrara, ² Institute of Soil and Water Resources,
	Hellenic Agricultural Organization Demeter
11.45-11.50	T0947 Valuation of ecosystem services in an alpine protected area: the case of the Gran Paradiso
	National Park
	Emilio Padoa-Schioppa ¹ , Bruno Bassano ² , Ramona Viterbi ² , Claudia Canedoli ¹¹ Department of Earth
	and Environmental Sciences, University of Milano-Bicocca, ² Gran Paradiso National Park
11.50-11.55	T0026 Biodiversity conservation as a condition for sustainable livelihoods
	Agnieszka Nowak ¹¹ Institute of Geography and Spatial Management, Jagiellonian University in Kraków
11.55-12.00	T0221 Changes in the food supply capacity of alpine grassland ecosystem: A dialectic synthesis of
	natural and anthropogenic drivers
	Yi-ping Fang ¹¹ Institute of Mountain Hazards & Environment, Chinese Academy of Sciences
12.00-12.15	T_8813 Plant responses in reproductive phenology to warming and cooling in alpine grassland
	community
	Yan Yang ¹ , Fei Ran ¹ , Genxu Wang ¹¹ Institute of Mountain Hazards and Environment, CAS
12.15-12.30	T0775 Drivers of orchid population changes in the Alps under a warming climate
	Costanza Geppert ¹ , Giuseppe Melchiori ¹ , Giorgio Perazza ² , Filippo Prosser ² , Lorenzo Marini ^{1 1} DAFNAE,
	University of Padova, Viale dell'Università 16, 35020 Legnaro, Padova, Italy, ² Museo Civico di
	Rovereto, Borgo Santa Caterina, 41, 38068 Rovereto, Trento, Italy

Tuesday, 2 July 2019	
10.30-12.30	
	Symposium 50 - Disturbance, degradation, and restoration in fragile ecosystems: Implications for resource distribution and ecosystem service Room: U6 - 05 Session Organisers: Junran Li ¹ , Sujith Ravi ² , Shiliang Liu ³ , Yihe Lv ⁴ ¹ The University of Tulsa, Tulsa, OK, USA, ² Temple University, Philadelphia, PA, USA, ³ Beijing Normal University, ⁴ Research Centre for Eco-environment Sciences, Chinese Academy of Sciences
10.30-10.45	Introduction to Symposium 50
10.45-11.00	T0005 Landscape identity post-wildfire in mediterranean ecosystems: study cases at the coastal range in central Chile Edilia Jaque Castillo ¹ , Sandra Fernández ¹ , Carolina Ojeda Leal ^{2 1} Universidad de Concepcion, ² Universidad Católica de la Santísima Concepción
11.00-11.15	T0029 The effects of landscape pattern evolution in Liaohe estuary to changes on water quality Jing Kang ^{1 1} National Marine Environment Monitoring Center

11.15-11.30	T0041 Degradation, disturbance and restoration of dragon's blood forests on Socotra Island Petr Maděra ¹ , Daniel Volařík ¹ , Zdeněk Patočka ¹ , Hana Kalivodová ¹ , Petr Vahalík ¹ , Hana Habrová ¹
	¹ Mendel University in Brno
11.30-11.45	T0053 Landscape changes of Dianchi Lakesides driven by ecological restoration projects, Southwest China
	Zhaolu Wu ¹ , Huiling Shi ¹ , Yanan Zhang ¹¹ School of Ecology and Environmental Sciences & Yunnan Key Laboratory for Plateau Mountain Ecology and Restoration of Degraded Environments, Yunnan University
11.45-12.00	T0143 Construction land expansion and its impact on regional vegetation dynamics in Southwest China
	Shiliang Liu ¹ , Yongxiu Sun ¹ , Lumeng Liu ¹ , Yuhong Dong ¹ , Shikui Dong ¹ , Yi An ^{1 1} Beijing Normal University
12.00-12.15	T0208 Cascading effects of tropical deforestation on pollen-mediated gene flow in a hummingbird- pollinated plant species
	Felipe Torres-Vangas ¹ , Adam S. Hadley ² , F. Andy Jones ² , Matt G. Betts ² , Helene H. Wagner ^{1 1} University of Toronto, ² Oregon State University
12.15-12.30	T0220 Forest cover change after 17 years of Participatory Forest Management implementation in Malawi
	Monica Fides Gondwe ¹ , Moses Azong Cho ² , Paxie Wanangwa Chirwa ^{1 1} Department of Plant and Soil Sciences, University of Pretoria, Plant Sciences Complex, Pretoria 0002, South Africa, ² Earth Observation group, Natural Resources, and Environment, Council for Scientific and Industrial Research (CSIR), Building 33 CSIR Pretoria, P.O. Box 395, Pretoria, South Africa

Tuesday, 2 July 2019	
10.30-12.25	
	Symposium 45 - Conservation in the city
	Room: U6 -06
	Session Organisers: Heather Sander ¹
	¹ University of Iowa
10.30-10.40	Introduction to Symposium 45
10.40-10.45	P0018 Changes in spider assemblages and their preys along an urbanization gradient in the city of Torino (NW-Italy)
	Elena Piano ¹ , Marco Isaia ¹¹ Department of Life Science and Systems Biology, University of Turin
10.45-10.50	
	Sophie Breitbart ¹ , Helene Wagner ¹ , Marc Johnson ¹¹ University of Toronto Mississauga
10.50-10.55	
	Mayara Machado Guimarães ¹ , Mayara Machado Guimarães ¹ , Rodrigo Studart Corrêa ¹ , João Carlos
	Castro Pena ²¹ Universidade de Brasília, ² Unesp, Brazil
10.55-11.00	
	buildings and artificial light
	Marcela Suarez-Rubio ¹ , Susanne Reier ¹ , Emilia Höfinger ¹ , Alexander Bruckner ¹¹ University of Natural
11.00-11.15	Resources and Life Sciences (BOKU) T0523 Disentangling the influences of urban environmental attributes on bird morphological and
11.00-11.15	life-history traits
	João Carlos Castro Pena ¹ , Otso Ovaskainen ² , Ian MacGregor-Fors ³ , Camila Palhares Teixeira ⁴ , Milton
	Cezar Ribeiro ¹¹ Spatial Ecology and Conservation Lab, UNESP, ² University of Helsinki, ³ Instituto de
	Ecología A.C., ⁴ Unifem
11.15-11.30	T0319 Dimming of LED street-lights facilitates dark corridors for nocturnal insects and bats

	Bolliger Janine ¹ , Pazur Robert ^{1 1} WSL Swiss Federal Research Institute
11.30-11.45	T0826 Microhabitat Pattern for Biological ConservationTaking the Planning and Design of Beijing
	Daxing Country Park as an Example
	Tingting Huang ¹ , Ying Zhang ¹ , Ruodong Han ¹¹ Beijing Forestry University
11.45-12.00	T0327 The effect of landscape history on contemporary conservation efforts in urban landscapes
	Marié J. du Toit ¹ , Johan Kotze ² , Sarel Cilliers ¹¹ Unit for Environmental Sciences and Management,
	North-West University, ² Faculty of Biological and Environmental Sciences, Ecosystems and
	Environment Research Programme, University of Helsinki
12.00-12.15	T0911 Restoration Ecology techniques to improve Urban Nature: A literature review.
	Chiara Catalano ¹ , Francesca Bretzel ² , Nathalie Baumann ¹ , Riccardo Guarino ^{3 1} IUNR, Zurich University
	of Applied Science, Wädenswil, ² IRET, Italian National Council of Research, Pisa, ³ STEBICEF, University
	of Palermo, Palermo
12.15-12.20	P0028 Social and ecological drivers of change over time in urban forest patches across five North
	American cities
	Anita T Morzillo ¹ , Michelle Johnson ² , Lea Johnson ³ , Lindsay Campbell ² , Myla Aronson ^{4 1} University of
	Connecticut, ² US Forest Service, ³ University of Maryland, ⁴ Rutgers University
12.20-12.25	P0108 Consistent versus episodic management and the long-term fate of ecological restoration in
	urban forest patches
	Lea Johnson ¹ , Steven Handel ² ¹ University of Maryland, ² Rutgers University

	Tuesday, 2 July 2019
10.30-12.30	
	Symposium 13 - Addressing the challenges of the Anthropocene with strategic
	planning: novel ways to couple ecological sciences and territorial governance
	Room: U6 - 07
	Session Organisers: Hersperger Anna M. ¹ , Grădinaru Simona R. ² , Pierri Daunt Beatriz ³
	¹ Swiss Federal Research Institute WSL, ² University of Bucharest, ³ State University of São Paulo
10.30-10.45	Introduction to Symposium 13 – Anna Hersperger
10.45-11.00	T0724 From strategic to operational: innovative approaches to integrate ecosystem service
	knowledge in urban planning
	Chiara Cortinovis ¹ , Davide Geneletti ¹¹ University of Trento
11.00-11.15	T0733 A National Strategic Plan for Ecological Security for China
	Liyan Xu ¹ , Xuesong Xi ² , Ke Liu ¹ , Dihua Li ¹ , Kongjian Yu ¹¹ Peking University, ² China Agricultural
	University
11.15-11.30	T0896 Urban and rural Landscape Plans at the municipal level. Towards a nature based
	planning/designing action.
	Carmela Canzonieri ¹¹ Independent researcher
11.30-11.45	
	Richard T. T. Forman ¹¹ Harvard University
11.45-12.00	T0012 Biodiversity Offsets - European Perspectives on No Net Loss of Biodiversity and Ecosystem
	Services
	Wolfgang Wende ¹¹ Leibniz Institute of Ecological Urban and Regional Development
12.00-12.15	T0063 The role of land-use and environmental policies in a landscape of forest persistence and
	tourism-induced urban growth
	Ana Beatriz Pierri Daunt ¹ , Thiago Sanna Freire Silva ¹ , Matthias Bürgi ² , Anna M. Hersperger ² <i>São Paulo</i>
10.15.10.00	State University, Geography Department, ² Swiss Federal Research Institute WSL
12.15-12.30	T0386 Socio-economic development, knowledge transmission and territorial governance of Social-
	Ecological Systems at the regional level: the case of the Green Infrastructure Strategy in Galicia
	(NW Spain)
	Emilio R. Diaz-Varela ¹ , María Amparo Ferreira-Golpe ¹ , Ana Isabel García Arias ¹ , María do Mar Perez-
	Fra ¹ , Edelmiro Lopez-Iglesias ¹ , Beatriz Rodriguez-Morales ¹ ¹ ECOAGRASOC - University of Santiago de Compostela
	composieiu

Tuesday, 2 July 2019	
10.30-12.30	
	Symposium 11 - From urban agriculture to edible cities – challenges and chances for approaching sustainable urban socio-ecological systems Room: U6 - 08 Session Organisers: Martina Artmann ¹ , Jan Vávra ² , Rommel Marius ³ ¹ Leibniz Institute of Ecological Urban and Regional Development (IOER), ² University of South Bohemia (USB), ³ ZOE, the Institute for inclusive and sustainable economies
10.30-10.45	Introduction to Symposium 11
10.45-10.50	T0018 Edible cities – a leverage for urban food supply and human-food connection? Martina Artmann ¹ , Katharina Sartison ^{1 1} Leibniz Institute of Ecological Urban and Regional Development
10.50-10.55	T0320 Urban gardens as a source of self-grown food in Czech towns and cities Jan Vávra ¹ , Petr Daněk ² , Petr Jehlička ³ , Miloslav Lapka ^{1 1} Department of Regional Management, Faculty of Economics, University of South Bohemia in České Budějovice, ² Department of Geography, Faculty of Science, Masaryk University, ³ Department of Geography, Faculty of Arts and Social Sciences, The Open University
10.55-11.00	
11.00-11.15	T0432 An evaluation of cultural ecosystem services delivered by urban micro-farms: the research project SEMOIR Giulia Giacche ¹ , Anne-Cécile Daniel ¹ , Jean-Noel Consalès ² , Baptiste Jean-Paul Grard ³ , Antoine Lagneau ⁴ , Claire Chenu ¹ ¹ Exp'Au/AgroParisTech, ² Laboratoire TELEMME, Aix Marseille Université, ³ Laboratoire de Sciences du sol, UMR ECOSYS, INRA-AgroParisTech, ⁴ Agence régionale de la biodiversité, IAU IdF
11.15-11.30	T0611 Urban micro-farms: an assessment of ecosystem services provided by in situ soils and constructed Technosols Baptiste Grard ¹ , Sophie Joimel ¹ , Geoffroy Séré ² , Laure Vieublé ¹ , Sabine Houot ¹ , Claire Chenu ¹¹ UMR ECOSYS (AgroParisTech - INRA), ² Laboratoire Sols et Environnement, UMR 1120, INRA
11.30-11.45	
11.45-12.00	
12.00-12.15	T0830 Potential of abandoned agricultural land for food provision in urban settings Simona R. Gradinaru ¹ , Cristian Ioja ¹ , Mihai Nița ¹ , Denisa Badiu ¹¹ University of Bucharest
12.15-12.30	T0518 Business models in urban agriculture: case studies in Chengdu and Milan Hang Lu ¹ , Yichen Jiang ²¹ Politecnico di Milano, ² RWTH Aachen University

Tuesday, 2 July 2019	
10.30-12.30	
	Symposium 22 - Land-use legacies and forest change: understanding the past to forecast the future
	Symposium 48 - The role of landscape experiments to inform large-scale habitat
	restoration
	Room: U6 - 09
	Session Organisers (22): Matteo Garbarino ¹ , Peter Weisberg ²
	¹ University of Torino, Dept. DISAFA, ² University of Nevada, Reno

	Session Organisers (48): Kevin Watts ^{1,2} , Kirsty Park ² , Elisa Fuentes-Montemayor ² ¹ Forest Research, ² University of Stirling
10.30-10.45	Introduction to Symposium 22 & 48
10.45-11.00	T0054 Land use history legacies on forest landscape dynamics in the Alps and the Apennines
	Matteo Garbarino ¹ , Francesco Malandra ² , Renzo Motta ¹ , Carlo Urbinati ² , Alessandro Vitali ² , Peter
	Weisberg ³ ¹ Università di Torino (DISAFA), ² Marche Polytechnic University, ³ University of Nevada, Reno
11.00-11.15	
	dynamics
	Cornelius Senf ¹ , Rupert Seidl ^{1 1} University of Natural Resources and Life Sciences (BOKU) Vienna
11.15-11.30	T0171 Historical legacies on the forest landscapes of central Italy
	Scott Mensing ¹ , Edward Schoolman ¹ , Gianluca Piovesan ^{2 1} University of Nevada, Reno, ² DAFNE
11.30-11.35	T0159 Forest use legacies in protected nature reserve (Kaluga region, Central Russia)
	Victor Matasov ¹ , Nikolay Surkov ¹ , Oleg Zheleznyy ¹ , Viacheslav Nizovtsev ¹ ¹ Lomonosov Moscow State
	University
11.35-11.40	
	Susanne Raum ¹¹ Imperial College London, Centre for Environmental Policy
11.40-11.45	
	Apennine
	Giovanna Pezzi ¹ , Giorgio Maresi ² , Fabrizio Ferretti ³ , Patrik Krebs ⁴ , Marco Conedera ⁴ ¹ Università di
	Bologna, Department of Biological, Geological and Environmental Sciences, ² Fondazione Edmund
	Mach, Centre for Technology Transfer, ³ CREA - Council for Agricultural Research and Economics
	Research Centre for Forestry and Wood, ⁴ WSL
11.45-12.00	
	of the carbonari migrant workers? Peter Weisberg ¹ , Douglas Page, Jr. ² , Dongwook Ko ³ , Ronald Reno ⁴ , Sarah Page ⁵ , Thomas Straka ⁶
	¹ Department of Natural Resources and Environmental Science, University of Nevada, Reno, ² retired
	forester - USFS, BLM, ³ Kookmin University, ⁴ Desert Research Institute, ⁵ Bureau of Land Management,
	⁶ Forestry and Environmental Conservation Department, Clemson University
12.00-12.15	
12.00-12.13	Anna Klimaszewski-Patterson ¹ , Peter Weisberg ² , Scott Mensing ² , Robert Scheller ^{3 1} <i>California State</i>
	University, Sacramento, ² University of Nevada, Reno, ³ North Carolina State University
12.15-12.30	T0291 The legacy effect of invasive pinewood nematode as a threat to ecocultural identity in Korea
	Dongwook Ko ¹ , Chan Ryul Park ² ¹ Kookmin University, ² National Institute of Forest Science

	Tuesday, 2 July 2019
10.30-12.30	
	Symposium 55 - Assessing the patterns and drivers of land-use intensity change Room: U6 - 12 Session Organisers: Robert Pazur ¹ , Matthias Bürgi ¹ , Alexander Prishchepov ² ¹ Swiss Federal Research Institute WSL, ² University of Copenhagen
10.30-10.45	Introduction to Symposium 55
10.45-11.00	T_0973 Which factors promote regime shifts at forest-savanna boundaries in Central Africa? Lindsey Norgrove
11.00-11.15	T0124 Land use decision making as a driver of land use intensity
	Peter Verburg ^{1,2} , Ziga Malek ^{1 1} VU University Amsterdam, ² WSL Switzerland
11.15-11.30	T0267 Land use change scenarios in marginal mosaic-type landscapes and their impact on
	ecosystem services.
	Ivo Vinogradovs ¹ , Oļģerts Nikodemus ¹ , Zaiga Krišjāne ^{1 1} University of Latvia, Department of Geography
11.30-11.45	T0353 The effect of external drivers on tipping-points in agricultural land-use intensity

	Maarten J. van Strien ¹ , Sibyl H. Huber ² , Adrienne Grêt-Regamey ^{3 1} Planning of Landscape and Urban
	Systems, Dept. of Civil, Environmental and Geomatic ² Engineering, ETH Zurich, Zurich, Switzerland,
	³ Flury & Giuliani agricultural and regional economic consulting, Zurich, Switzerland
11.45-12.00	
	Olga Turkovska ¹ , Johannes Schmidt ¹ , Katharina Gruber ¹ , Felix Nitsch ^{2 1} Institute for Sustainable
	Economic Development, University of Natural Resources and Life Sciences, ² Institute of Engineering
	Thermodynamics, German Aerospace Center
12.00-12.15	T0516 Modeling agricultural land-use intensity: understanding driving forces by validating future
	scenarios
	Sven-Erik Rabe ¹ , Enrico Celio ^{1 1} ETH Zürich
12.15-12.30	T0617 Evaluating land use changes and land use planning within and around national parks – case
12.15-12.50	studies from Poland
	Michal Jakiel ¹¹ Institute of Geography and Spatial Management, Jagiellonian University

	Tuesday, 2 July 2019
10.30-12.30	
	Symposium 14 - Linking natural and anthropogenic forces: landscape pattern and
	processes in global urbanized deltas and lowlands
	Room: U6 - 18
	Session Organisers: Zhifeng Wu ¹ , Paolo Tarolli ² , Xiuzhen Li ³
	¹ Guangzhou University, ² Padova University, ³ East China Normal University
	Guangzhoù Ghiversity, Faadva Ghiversity, East China Normal Ghiversity
10.30-10.45	Introduction to Symposium 14
10.45-11.00	T0068Ecological restoration and resources utilization of Yangtze Estuarine Wetlands - Project
	Introduction
	Xiuzhen Li ^{1 1} State Key Laboratory of Estuarine and Coastal Research, Institute of Eco-Chongming, East
	China normal University
11.00-11.15	T0190 Identification on effects of land use on antibiotics in soils in typical peri-urban area of
	Yangtze River Delta, China
	Lei Yang ¹ , Fangkai Zhao ¹ , Liding Chen ^{1 1} State Key Laboratory of Urban and Regional Ecology, Research
	Center for Eco-Environmental Sciences, Chinese Academy of Sciences
11.15-11.30	T0381 Correlation between urbanization and vegetation activities in the Pearl River Delta: Scale
	contrast
	Man Wang ¹ , Jian Peng ¹ , Yi'na Hu ¹¹ Laboratory for Earth Surface Processes, Ministry of Education,
11 20 11 45	College of Urban and Environmental Sciences, Peking University T0480 Artificial water management in Italian lowlands – impacts and challenges by natural and
11.30-11.45	anthropogenic forces
	Anton Pijl ¹ , Claudia C. Brauer ² , Giulia Sofia ³ , Adriaan J. Teuling ² , Paolo Tarolli ¹¹ Dept. of Land,
	Environment, Agriculture and Forestry, University of Padova, Legnaro (PD), Italy, ² Hydrology and
	Quantitative Water Management Group, Wageningen University and Research, Wageningen, the
	Netherlands, ³ University of Connecticut, University of Connecticut, Civil & Environmental Engineering,
	Storrs (CT), United States
11.45-12.00	T0490 When the hydrology drives the ecological subsidy: impact of climate change on floodplain
	contribution to fish productivity
	Luc Farly ¹ , Christiane Hudon ² , Antonia Cattaneo ³ , Gilbert Cabana ¹¹ Département des Sciences de
	l'Environnement, Université du Québec à Trois-Rivières, ² Environment and Climate Change Canada, St.
	Lawrence Centre, ³ Département des Sciences Biologiques, Université de Montréal
12.00-12.15	T0536 Eco-hydro-morphological degradation of Israel lowland streams: The result of flood
	protection regulation
	Roey Egozi ¹¹ Israel Ministry of Agriculture and Rural Development / Soil Erosion Research Station
12.15-12.30	T0559 Landscape management in the Polesine lowland (northern Italy): consequences on flooding
	and population exposure

Daniele Pietro Viero ¹ , Giulia Roder ² , Bruno Matticchio ³ , Andrea Defina ¹ , Paolo Tarolli ²¹ University of
Padova - Dep. of Civil, Environmental and Architectural Engineering (ICEA), ² University of Padova -
Dep. of Land, Environment, Agriculture and Forestry (TESAF), ³ IPROS Environmental Engineering

	Tuesday, 2 July 2019	
10.30-12.45		
	Symposium 17 - Metropolitan Landscapes. Resilient articulation of the interface between city, agriculture and nature promoting the quality of dwelling and ensure the human well-being within the metropolis Room: U6 – 1A Session Organisers: Antonella Contin ¹ , Domingo Sanchez Fuentes ² , Ramon Reyes ³ ¹ Politecnico di Milano, ² Escuela Tecnica Superior de Arquitectura de Sevilla, ³ Universidad de Guadalajara, Centro universitario de arte, arquitectura y diseño, "udeg"	
10.30-10.45	Introduction to Symposium 17	
10.45-11.00		
	areas	
	Athanasios-Alexandru Gavrilidis ¹ , Andreea Nita ¹ , Laurentiu Rozylowicz ¹¹ Center for Environmental	
	Research and Impact Study, Faculty of Geography, University of Bucharest	
11.00-11.15		
	research methodology for social cohesion and equity.	
	Carlos Tapia Martín ¹ , Blanca del Espino Hidalgo ² , Emilio Mascort Albea ^{3 1} Higher Technical School of Architecture (Professor) Department of History, Theory and Composition in Architecture, ² Andalusian	
	Historical Heritage Institute (IAPH). Department of Built Heritage, Works and Infrastructures, ³ Higher	
	Technical School of Architecture (Professor) Department of Building Structures and Ground	
	Engineering	
11.15-11.30	T0507 GIS Software modeling for localization strategies in planning activities	
	Alessandra Pandolfi ¹ , Giovanna Sona ¹ , Marta Conconi ¹ ¹ Politecnico di Milano	
11.30-11.45	T0793a Tropical Botanical Urban Landscapes Schools: lessons from Roberto Burle Marx's Botanical	
	Garden in Maracaibo, Venezuela.	
	Maria Villalobos ¹ , Carla Urbina ¹¹ Botanical City	
11.45-12.00		
	Suburbs	
	Takahiro Yamazaki ¹ , David Mason ¹ , Shota Endo ¹ , Kai Kurimoto ¹ , Akiko lida ¹ , Makoto Yokohari ¹¹ The	
42.00.42.45	university of Tokyo	
12.00-12.15	T0856 Urban Betterment and Ecological Restoration: Urban Periphery Area Green Space Transformation- Case Study of the Heizhuanghu Area	
	Tingting Huang ¹ , Jianning Zhu ¹ , Ying Zhang ¹ , Ruodong Han ^{1 1} Beijing Forestry University	
	The the field of the start of t	
12.15-12.30	T0886 On continuity: the landscape unit and eco-centrality	
	Sandy Jiyoon Kim ¹¹ Politecnico di Milano	
12.30-12.45		
	Jing Fu ¹ , Jun Gao ¹¹ Shanghai Normal University	

	Tuesday, 2 July 2019
10.30-11.50	
	Symposium 53 - Policy and governance innovation in agricultural landscapes: recent trends and future pathways towards enhanced sustainability and food security. Room: U6 – 1B
	Session Organisers: José Muñoz-Rojas ¹ , Teresa Pinto-Correia ¹ , Rafael Mata-Olmo ² , Isabel Loupa- Ramos ³ , Lone Kristensen ⁴
	¹ ICAAM-Universidade de Évora, ² Departamento de Geografía-Universidad Autónoma de Madrid, ³ Urbanismo e Ambiente-IST-Universidade de Lisboa, ⁴ Landscape Architecture and Planning- University of Copenhagen
10.30-10.35	Introduction to Symposium 53
10.35-10.40	T0568 Are certification schemes promoting more sustainable farm management practices? A case study in the Montado of the Alentejo region, Portugal
	Carla Azeda ¹ , Nuno Guiomar ¹ , Sérgio Godinho ¹ , Teresa Pinto-Correia ² ¹ ICAAM - Instituto de Ciências Agrárias e Ambientais Mediterrânicas, Instituto de Investigação e Formação Avançada, Universidade de Évora, Pólo da Mitra, ² ICAAM - Instituto de Ciências Agrárias e Ambientais Mediterrânicas, e Departamento de Paisagem, Ambiente e Ordenamento, Escola de Ciências e Tecnologia, Universidade de Évora, Pólo da Mitra
10.40-10.45	T0548 Sustainable governance of historic agrarian landscapes: winter meadows of Ticino river Paola Branduini ¹ , Michele Bove ² , Francesca Trotti ^{2 1} <i>Politecnico di Milano, ²Parco Lombardo Valle del</i> <i>Ticino</i>
10.45-10.50	
	for conservation Francisco d'Albertas ¹ , Adrian Gonzalez-Chavez ¹ , Vitor Paciello ¹ , Clarice Borges Matos ¹ , Jean Paul Metzger ^{1 1} University of São Paulo
10.50-10.55	
	Park Prato, Italy
	David Fanfani ¹ , Barbora Duží ^{2 1} University of Florence, Department of Architecture, ² Institute of
	Geonics of the Czech Academy of Sciences
10.55-11.00	T0242 Perceived contributions of multifunctional landscapes to human wellbeing: Evidence from 13 European sites
	Nora Fagerholm ¹ , Berta Mártin-Lopéz ² , Mario Torralba ³ , Elisa Oteros Rozas ⁴ , Claudia Bieling ⁵ , Tobias Plieninger ^{6 1} University of Turku, Department of Geography and Geology, ² Leuphana University of Lüneburg, Faculty of Sustainability, Institute for Ethics and Transdisciplinary Sustainability Research, ³ University of Kassel, Faculty of Organic Agricultural Sciences, ⁴ Pablo de Olavide University, Social and Participatory Action Research Group, ⁵ University of Hohenheim, Institute of Social Sciences in Agriculture, Societal Transition and Agriculture, ⁶ Georg-August-Universität, Department of
11.00-11.05	Agricultural Economics and Rural Development T0560 The role of rural landscape in peri-urban areas: the Living Lab. of Chieri Municipality (Turin
11.00-11.05	Metropolitan Area, Italy)
	Federica Larcher ¹ , Simonetta Alberico ¹ , Paola Gullino ¹ , Egidio Dansero ² , Giacomo Pettenati ² , Andrea
	Ballocca ^{3 1} Dept. of Agriculture, Forest and Food Sciences, Univerity of Turin, ² Department of Cultures,
44.05.44.45	Politics and Society, University of Turin, ³ Piedmont Information System Consortium
11.05-11.10	T0471 Improving the relevance of innovative agricultural innovations with key actors: case studies of technologies and practices from across Europe
	Maria Kernecker ¹ , Andrea Knierim ² , Teresa Kraus ¹ , Friederike Borges ¹ , Angelika Wurbs ¹ ¹ Leibniz Center for Agricultural Landscape Research, ² University of Hohenheim
11.10-11.15	T_0972 Agri-environmental collaboratives – experiences from Rural Denmark
	Lone Søderkvist Kristensen ¹ , Jørgen Primdahl ¹ ¹ Department of Geosciences and Natural Resource
11 15 14 20	Management, University of Copenhagen
11.15-11.30	T0894 Landscape governance: exploring the meeting-point of agriculture and spatial planning policies Isabel Loupa-Ramos ¹ , Nuno David ¹ , Jorge Silva ¹¹ /ST/University of Lisbon
	isabel Loupa-rainos, ivuno Daviu, joige silva- isi/ University of Lisbon

11.30-11.35	T0199 Fragmented governance in the rural landscapes of Alentejo (Portugal)
	José Muñoz-Rojas ¹¹ Universidade de Évora (ICAAM)
11.35-11.40	T0599 Result-based payments as a novel pathway for more adaptive farm management -
	application to the silvo-pastoral system Montado
	Teresa Pinto-Correia ¹ , Maria Helena Guimarães ¹ , Isabel Ferraz de Oliveira ¹ , Maria de Belém Freitas ¹
	¹ ICAAM/University of Évora
11.40-11.45	T0786 An evidence synthesis on farmland in urban green infrastructure for informed policymaking
	- the missing link?
	Werner Rolf ^{1,2} , Katharina Diehl ² , Hubert Wiggering ^{2 1} Chair for Strategic Landscape Planning and
	Management, Technical University of Munich, Germany, ² Institute of Environmental Science and
	Geography, Land Science, University of Potsdam, Germany
11.45-11.50	T_8844 Innovation in land use policy for food sufficiency: insights from seven Mediterranean local
	case-studies
	Esther Sanz Sanz ¹¹ INRA UR-Ecodéveloppement

	Tuesday, 2 July 2019
10.30-12.30	
	Symposium 02 - From conservation priority area to ecological security pattern
	Room: U6 – 1C
	Session Organisers: Jian Peng ¹ , Jeroen Meersmans ²
	¹ Peking University - College of Urban and Environmental Sciences, ² Cranfield University - School of
	Water, Energy and Environment
10.30-10.40	Introduction to Symposium 02
10.40-11.00	T0410 Urban landscape safe pattern: a case study in Beijing-Tianjin-Hebei region
	Liding Chen ¹ , Yongcai Jing ¹ , Ranhao Sun ¹¹ Research Center for Eco-Environmental Sciences, Chinese
11 00 11 15	Academy of Sciences T0413 3-D ecological security pattern construction in Shenzhen based on a birds view
11.00-11.15	Zhenhuan Liu ¹¹ School of Geography and Planning, Sun Yat-sen University
11.15-11.30	
	areas: the Three-hills and Five-gardens in Beijing, China
	Qing Chang ¹ , Wang xin Su ¹ , Xiao-Lei Feng ¹ , Li rongWang ¹ , Hong Wang ¹¹ Department of ornamental
	horticulture and landscape architecture, China Agricultural University
11.30-11.45	T0105 The debate of urban total ecological benefit control based on landscape ecology
	Xiyue Cheng ¹ , Tao Zao ¹ , Dongxu Zhang ¹¹ Beijing Tsinghua Tongheng Planning & Design Institute
11.45-12.00	
	Weißhuhn Peter ¹¹ Leibniz Centre for Agricultural Landscape Research (ZALF)
12.00-12.15	
	Yuemin Yue ¹ , Martin Brandt ² , Xiaowei Tong ¹ , Kelin Wang ¹¹ Institute of Subtropical Agriculture, Chinese
	Academy of Sciences, ² Department of Geosciences and Natural Resource Management, University of
	Copenhagen, Copenhagen, Denmark
12.15-12.30	
	Jinshajiang river region under climate change
	Guanghui Dai ¹ , Maoyao Yan ¹ , Zhiming Zhang ¹¹ Institute of Ecology and Geobotany, School of Ecology
	and Environment Science, Yunnan University

Tuesday, 2 July 2019	
10.30-11.35	
	Symposium 08 - Towards a 'traits' framework that is both ecologically and socio-
	culturally relevant: Functional traits beyond life history characteristics. Join a
	discussion on theory and application.
	Room: U6 – 1D
	Session Organisers: Erik Andersson ¹ , Dagmar Haase ² , Timon McPhearson ³ , Johannes Langemeyer ⁴

	10to ska po Desilience Centre, Sta ska las University 210 ma haldt Universität av Devis and Usina halt
	¹ Stockholm Resilience Centre, Stockholm University, ² Humboldt Universität zu Berlin and Helmholtz
	Centre for Environmental Research – UFZ, ³ Urban Systems Lab, The New School,
	⁴ Institute of Environmental Science and Technology, Universitat Autònoma de Barcelona
10.30-10.45	Introduction to Symposium 08
10.45-11.00	T0318 Functional traits as a boundary object
	Erik Andersson ¹ , Dagmar Haase ² , Timon McPhearson ³¹ Stockholm Resilience Centre, Stockholm
	University, ² Institute of Geography, Humboldt Universität zu Berlin, ³ Urban Systems Lab, The New
	School
11.00-11.05	T0139 Relational traits: linking human values to social-ecological attributes of landscape in
	Melbourne, Australia
	Dave Kendal ¹¹ University of Tasmania
11.05-11.10	T0387 Functional assemblages of plants and birds: responses to past and present landscape
	structures
	Lucie Lecoq ¹ , Aude Ernoult ¹ , Cendrine Mony ¹¹ CNRS UMR 6553 ECOBIO, University of Rennes 1
11.10-11.15	T0467 Multi-user perspective applied on the maintaining of ecosystem service quality of man-
	dominated rural landscape, when provision is scattered between contrasting habitat types
	Jaan Liira ¹ , Taavi Paal ¹ , Kertu Lõhmus ² , Laura Kütt ¹¹ University of Tartu, ² University of Oldenburg
11.15-11.20	T0579 Plant patterning and social selection for traits in the urban environment: Comparative
	reflections from Cape Town and Stockholm
	Julie Goodness ¹ , Pippin M. L. Anderson ²¹ Stockholm Resilience Centre - Stockholm University,
	² Department of Environmental & Geographical Science - University of Cape Town
11.20-11.25	T0634 Cultural ecosystem services assessment with Earth observation based spectral traits
	Thilo Wellmann ¹ , Erik Andersson ² , Angela Lausch ³ , Dagmar Haase ^{1 1} Humboldt-Universität zu Berlin,
	² Stockholm Resilience Centre, ³ Hemholtz Centre for Enviornmental Research - UFZ
11.25-11.30	T_9014 "Understanding of abiotic/ biotic and human induced traits and their interactions"
	Angela Lausch ^{1 1} Helmholtz Centre for Environmental Research - UFZ
11.30-11.35	T_8819 Plant traits and natural vegetation in river restoration projects
	Daria Sikorska ¹ , Kinga Krauze ¹ , Dorota Michalska-Hejduk ² Renata Włodarczyk-Marciniak ¹ <i>European</i>
	Regional Centre for Ecohydrology of the Polish Academy of Sciences, ² Department of Geobotany and
	Plant Ecology, University of Łódź,
11:35-12:30	General discussion

	Tuesday, 2 July 2019	
10.30-12.15		
	Symposium 71 - Synergistic Effects of Climate and Management on Biodiversity Room: U6 – 1E	
	Session Organisers: Robert Scheller ¹ , Matthew Betts ² , Melissa Lucash ³	
	¹ North Carolina State University, ² Oregon State University, ³ Portland State University	
10.30-10.45	Introduction to Symposium 71	
10.45-11.00	T0391 Synergistic effects of climate and land-cover chenge on long-term bird population trend of	
	the western USA: a test of modeled predictions	
	Matthew Betts ¹ , Javier Gutiérrez Illán ^{2 1} Oregon State University, ² Washington State University	
11.00-11.15	T0723 Using robust decision-making and virtual reality to evaluate management tradeoffs under	
	climate change	
	Melissa Lucash ¹ , Jiawei Huang ² , Klaus Keller ² , Alex Klippel ² , Robert Nicholas ² , Erica Smithwick ²	
	¹ Portland State University, ² The Penn State University	
11.15-11.30	T0173 Managing forest landscapes as functional complex networks to increase resilience: a	
	simulation study	
	Marco Mina ¹ , Núria Aquilué ¹ , Matthew Duvenek ² , Marie-Josée Fortin ³ , Christian Messier ¹⁻⁴ ¹ Université	
	du Québec à Montréal, ² Harvard Forest, Harvard University, ³ University of Toronto, ⁴ Université du	
	Québec en Outaouais	

11.30-11.45	T_9006 Applying climate-adaptive forest management principles to a mixed-conifer landscape in Colorado, USA
	Linda Nagel ¹ , Chris Looney ² , Mike Battaglia ² , Courtney Peterson ¹ , Chris Woodall ² , Wilfred Previant ¹ ¹ Colorado State University, ² USDA Forest Service, Rocky Mountain Research Station
11.45-12.00	
	management Robert Scheller ¹ , Charles Maxwell ^{1 1} North Carolina State University
12.00-12.15	T0407 Extinction filters mediate the global effects of fragmentation Matthew Betts ¹ , Chris Wolf ^{1 1} Oregon State University

	Tuesday, 2 July 2019	
10.30-12.30		
	Symposium 70 - Seascape Ecology	
	Room: U6 – 1F	
	Session Organisers: Alessandra Savini ¹ , Simone Farina ² , Luca Fallati ¹ , Daniele Grech ²	
	¹ Dept. of Earth and Environmental Sciences, University of Milano-Bicocca, ² IMC International Marine	
	Centre	
10.30-10.45	Introduction to Symposium 70	
10.45-11.00	T_0988 Mediterranean shelf shaped by algal reef (coralligenous)	
	Valentina Alice Bracchi ¹ , Daniela Basso ¹ , Fabio Marchese ¹ , Alessandra Savini ¹¹ University of Milano-	
	Bicocca, Dept. of Earth and Environmental Sciences	
11.00-11.15		
	Simone Farina ¹¹ IMC Foundation- Centro Marino Internazionale	
11.15-11.30		
	(Echinodermata: Asteroidea).	
	Luca Saponari ¹ , Luca Fallati ¹ , Simone Montano ¹ , Enrico Montalbetti ¹ , Paolo Galli ¹ , Davide Seveso ¹	
44.20.44.45	¹ Univeristy of Milano-Bicocca	
11.30-11.45	T0573 Risk caused by plastic pollution on marine ecosystems: a seascape-driven approach Federica Guerrini ¹ , Lorenzo Mari ¹ , Renato Casagrandi ^{1 1} Dipartimento di Elettronica, Informazione e	
	Bioingegneria - Politecnico di Milano	
11.45-12.00	T0428 Habitat alteration increases consumer pressure across diverse marine ecosystems	
11.45 12.00	Juhyung Lee ¹ , Jamie McDevitt-Irwin ¹ , Fiorenza Micheli ¹ , Brian Silliman ² , Rodolfo Dirzo ^{3 1} Hopkins	
	Marine Station of Stanford University, ² Nicholas School of the Environment, Duke University,	
	³ Department of Biology, Stanford University	
12.00-12.15		
	Jamie Peeler ¹ , Erica Smithwick ¹¹ The Pennsylvania State University	
12.15-12.30	T0382 Integrated multi-level strategy to incorporate biodiversity conservation in marine spatial	
	planning of the Northern Adriatic Sea	
	Elena Gissi ¹ , Elisabetta Manea ^{1 1} Università luav di Venezia	

Tuesday, 2 July 2019	
14.00-15.30	
	Symposium 19 - Promoting Ecosystem Services for Sustainable Development
	Goals
	Room: Aula Magna
	Session Organisers: Wenwu Zhao¹, Yihe Lu², Manish Kumar Goyal⁵, Francesco Cherubini³, Walter Musakwa⁴, Richard Ross Shaker ⁶ , Stefani Daryanto ⁷
	¹ Faculty of Geographical Science, Beijing Normal University, ² Research Center for Eco-Environmental
	Sciences, Chinese Academy of Sciences, ³ Norwegian University of Science and Technology, ⁴ University of Johannesburg, ⁵ Indian Institute of Technology Indore, ⁶ Ryerson University, ⁷ Indiana University –
	Purdue University Indianapolis

14.00-14.15	
	date
	Burghard C. Meyer ¹ , Lian Lundy ² , Matraimov Kuban ³ , K. Zhakenova ^{3 1} Leipzig University, Institute of
	Geography, ² Middlesex University, London, ³ CAREC, Regional Environmental Centre for Central Asia,
	Bishkek
14.15-14.30	T0414 Half century change of interactions among ecosystem services driven by ecological
	restoration: Quantification and policy implications at a watershed scale in the Chinese Loess
	Plateau
	Ying Luo ¹ , Yihe Lü ¹¹ State Key Laboratory of Urban and Region Ecology, Research Center for Eco-
	Environmental Sciences, Chinese Academy of Sciences
14.30-14.45	T0423 Are there enough soil available water for vegetation sustainability in Loess Plateau of
	China?
	Xiao Zhang ¹ , Wenwu Zhao ² , Lixin Wang ² , Yuanxin Liu ^{3 1} Beijing Normal University, ² Indiana University -
	Purdue University Indianapolis, ³ Chinese Academy of Sciences
14.45-15.00	T0470 Mapping critical natural capital for identification and conservation of ecological functional
	areas: Insights from the Tibetan Plateau
	Yuanxin Liu ¹ , Yihe Lü ¹¹ State Key Laboratory of Urban and Regional Ecology, Research Center for Eco-
	Environmental Sciences, Chinese Academy of Sciences
15.00-15.15	T0493 Mapping and Assessment of Ecosystem Services in Cyprus
	Vassilis Litskas ¹ , Ioannis Vogiatzakis ¹ , Savvas Zotos ¹ , Menelaos Stavrinides ¹ , Paraskevi Manolaki ¹ ,
	Dimitrios Sarris ¹¹ Open University of Cyprus
15.15-15.20	T0033 Linking catchment characteristics with stream water isotopes over multiple spatial scales in
	a humid area
	Long Sun ¹ , Lei Yang ¹ , Liding Chen ¹ , Fangkai Zhao ¹ , Shoujuan Li ¹¹ State Key Laboratory of Urban and
	Regional Ecology, Research Center for Eco-Environmental Sciences, Chinese Academy of Sciences
15.20-15.25	T0215 Supply and demand assessment of urban park cultural services: A case study in Shenzhen
	Qiandu Huang ¹¹ School of Geography and Planning, Sun-Yat Sen University
15.25-15.30	T0227 The spatial relationship between landscape recreation service demand and urbanization
	Zhenhua Bing ¹¹ Shanghai Business School

Tuesday, 2 July 2019	
14.00-15.30	
	Symposium 30 - Mapping and monitoring farmland biodiversity and ecosystem
	services
	Room: U6 - 02
	Session Organisers: Felix Herzog ¹ , Yunhui Liu ² , Majid Iravani ³ , Tian Xiang Yue ⁴ ¹ Agroscope, ² China Agricultural University, ³ University of Alberta / Alberta Biodiversity Monitoring Institute, ⁴ Chinese Academy of Sciences
14.00-14.15	T0461 Temporal dynamics of soil bacterial communities at a landscape scale: dependence to soil
	properties and agricultural practices Laurie Dunn ¹ , Samuel Dequiedt ¹ , Mélanie Lelievre ² , Christophe Lang ³ , Nicolas Merilleau ⁴ , Nicolas
	Chemidlin Prevost-Boure ¹¹ Agroécologie, AgroSup Dijon, Institut National de la Recherche
	Agronomique (INRA), Université Bourgogne Franche-Comté, F-21000 Dijon, France, ² Agroécologie–
	Plateforme GenoSol, BP 86510, F-21000 Dijon, France, ³ Femto-ST Institute, Univ. Bourgogne Franche-
	Comté/CNRS Besançon – France, ⁴IRD, Sorbonne Université, UMMISCO, F-93143, Bondy, France
14.15-14.30	T0354 The influence of landscape alterations on changes in ground beetle (Carabidae) and spider
	(Araneae) functional groups between 1995 and 2013 in an urban fringe of China
	Meichun Duan ¹ , Wenhao Hu ² , Yunhui Liu ² , Zhenrong Yu ² , Jacques Baudry ³¹ College of Agronomy and
	Biotechnology, Southwest University, ² College of Resources and Environmental Sciences, China
	Agricultural University, ³ SAD Paysage, National Institute of Agronomic Research (INRA)
14.30-14.45	T0430 Spatio-temporal analysis of the number of hunted animals for the assessment of the
	landscape quality and the provision of ecosystem services

	Birgith Unterthurner ¹ , Ulrike Tappeiner ² , Johannes Rüdisser ² , Lothar Gerstgrasser ³ , Andreas Agreiter ⁴ ,
	Erich Tasser ¹ ¹ Eurac Research, Institute for Alpine Environment, ² University of Innsbruck, Department
	of Ecology, ³ Südtiroler Jagdverband, ⁴ Amt für Jagd und Fischerei, Südtiroler Landesverwaltung
14.45-15.00	T0350 Using Sentinel satellite data to supplement monitoring of farmland landscapes
	Wendy Fjellstad ¹ , Arnt Kristian Gjertsen ¹ , Hanne Gro Wallin ¹¹ NIBIO - Norwegian Institute of
	Bioeconomy Research
15.00-15.15	T0263 Classical land use maps or food resource maps – which one predicts predator abundance in
	crops better?
	Lolita Ammann ¹ , Aliette Bosem-Baillod ¹ , Martin H. Entling ² , Felix Herzog ¹ , Matthias Albrecht ¹
	¹ Agroscope, ² Universität Koblenz-Landau
15.15-15.30	T0099 Applying unmanned aerial vehicles (UAVs) to evaluate the impact of pastoral land uses on
	avian biodiversity in the Tibetan agricultural landscape
	Li Li ¹ , Andreas Fritz ² , Ilse Storch ³ , Barbara Koch ^{2 1} Center for Nature and Society, Peking University,
	² Chair of Remote Sensing and Land Information Systems (FeLis), Albert-Ludwigs University Freiburg,
	³ Chair of Wildlife Ecology and Management, Albert-Ludwigs University Freiburg

	Tuesday, 2 July 2019
14.00-14.30	
	Symposium 10 - Using landscape simulation models to help balance conflicting
	goals in a changing forest: from timber production to carbon sequestration and
	biodiversity conservation
	Room: U6 - 03
	Session Organisers: Anouschka Hof ¹ , Miguel Montoro Girona ² , Caren Dymond ³
	¹ Wageningen University, ² Swedish University of Agricultural Sciences, ³ Ministry of Forests, Lands and
	Natural Resource Operations, Government of British Columbia
14.00-14.15	T0118 Moose browsing and insect outbreaks as drivers in forest landscapes
	Miguel Girona ¹ , Anouschka Hof ² , Hubert Morin ³ , Nathan De Jager ⁴ , Lionel Navarro ³ , Joakim Hjältén ¹
	¹ Department of Wildlife, Fish, and Environmental Studies, Swedish University of Agricultural Sciences
	(SLU), Umeå, SE-90183 Sweden, ² Wageningen University, ³ University of Quebec in Chicoutimi, ⁴ Upper
	Midwest Environmental Sciences Center
14.15-14.30	T0081 Simulating impacts of restoration efforts on the suitability of forest landscapes for a locally
	critically endangered umbrella species
	Anouschka Hof ¹ , Joakim Hjältén ²¹ Wageningen University, ² Swedish University of Agricultural
	Sciences

	Tuesday, 2 July 2019	
14.00-15.30		
	Symposium 09 - Scoping with future challenges in mountain landscapes	
	Room: Aula Martini (U6 - 04)	
	Session Organisers: Uta Schirpke ^{1,2} , Genxu Wang ³ , Jie Gong ⁴ , Ulrike Tappeiner ^{1,2} , Georg Leitinger ¹ , Emilio Padoa-Schioppa ⁵ , Fausto Manes ⁶ , Per Angelstam ⁷	
	¹ University of Innsbruck, Department of Ecology; ² Eurac Research, Institute for Alpine Environment,	
	³ Institute of Mountain Hazards and Environment, Chinese Academy of Sciences, ⁴ Lanzhou University,	
	⁵ University of Milano-Bicocca, ⁶ University of Roma - La Sapienza,	
	⁷ Swedish University of Agricultural Sciences	
14.00-14.15	T0823 Analyzing the spatial coincidence of environmental stressors and ecosystem service	
	provision in mountain forests	
	Lukas Egarter Vigl ¹ , Thomas Marsoner ¹ , Sebastian Candiago ¹ , Daniel Depellegrin ² ¹ Eurac Research,	
	² CNR- Ismar	

14.15-14.30	T0502 Impact of climate change on the hydrological response of mountain catchments in the Beskydy Protected Landscape Area, Czech Republic. Stanislav Ruman ¹¹ University of Ostrava
14.30-14.45	T0157 ALFFA - Holistic (multiscale) analysis of the factors and their effect on the fish fauna in inner- Alpine space Katja Schmölz ¹ , Roberta Bottarin ¹ , Wolfgang Mark ² , Bernd Pelster ² , Josef Wieser ³ , Erich Tasser ¹ ¹ Eurac Research, Institute for Alpine Environment, ² University of Innsbruck, ³ Agentur Landesdomäne - Aquatisches Artenschutzzentrum
14.45-15.00	T0153 Linking ecosystem services and landscape ecological risk into adaptive management in a mountain-basin area in western China Jie Gong ¹ , Erjia Cao ¹ , Yuchu Xie ¹ , Caixian Xu ¹ , Hongying Li ¹ , Lingling Yang ^{1 1} Lanzhou University
15.00-15.15	T0651 Evaluating methods for participatory identification and mapping of ecosystem services from Andean peri-urban forests in Colombia Francisco J. Escobedo ¹ , Guibor Camargo ¹ , Marius Bottin ¹ , Alejandro Feged ¹ , Nicola Clerici ¹ ¹ Universidad del Rosario, Biology Program
15.15-15.30	

	Tuesday, 2 July 2019
14.00-15.30	
	Symposium 50 - Disturbance, degradation, and restoration in fragile ecosystems: Implications for resource distribution and ecosystem service
	Room: U6 - 05
	Session Organisers: Junran Li ¹ , Sujith Ravi ² , Shiliang Liu ³ , Yihe Lv ⁴
	¹ The University of Tulsa, Tulsa, OK, USA, ² Temple University, Philadelphia, PA, USA, ³ Beijing Normal University, ⁴ Research Centre for Eco-environment Sciences, Chinese Academy of Sciences
	University, Research Centre for Eco-environment Sciences, Chinese Academy of Sciences
14.00-14.15	
	Itzhak Katra ^{1 1} Ben-Gurion University
14.15-14.30	T0277 Overland water-flow mechanism for ring formation in water-limited environments: field
	measurements and mathematical modeling
	Hezi Yizhaq ¹ , Ilan Stavi ² , Nitzan Swet ¹ , Itzhak Katra ¹¹ Ben Gurion University, ² Dead Sea and Arava
	Science Center
14.30-14.45	•
	shrubland transition landscape
	Junran Li ¹ , Sujith Ravi ² , Guan Wang ^{1 1} The University of Tulsa, ² Temple University
14.45-15.00	T0420 Quantifying the driving factors of land degradation and restoration using geographically
	weighted regression in a typical dryland region
	Yanjiao Ren ^{1,2} , Yihe Lü ^{1,2} ¹ State Key Laboratory of Urban and Regional Ecology, Research Center for
	Eco-Environmental Sciences, Chinese Academy of Sciences, ² University of Chinese Academy of Sciences
15.00-15.15	
	Fangli Wei ¹ , Shuai Wang ² , Bojie Fu ¹ State Key Laboratory of Urban and Regional Ecology, Research
	Center for Eco-Environmental Sciences, Chinese Academy of Sciences, ² State Key Laboratory of Earth
15.15-15.30	Surface Processes and Resource Ecology, Faculty of Geographical Science, Beijing Normal University T0438 Mapping degraded alpine rangeland based on quantitative assessment of degradation
12.12-12.30	classification in Lhasa river basin, the Qinghai-Tibetan Plateau
	Guohua Liu ¹ , Wangya Han ¹ , Xukun Su ¹ , Guohua Liu ¹¹ State Key Laboratory of Urban and Regional
	Ecology, Research Center for Eco-Environmental Sciences, Chinese Academy of Sciences
L	

Tuesday, 2 July 2019

14.00-15.30	
	Symposium 45 - Conservation in the city
	Room: U6 -06
	Session Organisers: Heather Sander ¹
	¹ University of Iowa
14.00-14.15	T0308 Integrated Analysis of Social-ecological Functions of Urban Green Spaces in Traditional Village of Penglipuran, Bali, Indonesia
	Sadahisa Kato ¹ , Kosuke Hishiyama ^{2 1} Okayama University, ² Kindai University
14.15-14:30	T0706 Birds in parks: The spatial pattern and factors of bird habitat and birdwatching, Beijing, China
	Zhengkai Zhang ¹ , Ganlin Huang ¹¹ School of Natural Resources, Faculty of Geographical Science, Beijing Normal University, Beijing, China
14.30-14.45	T0162 Neighbor mimicry in front yard vegetation and its effects on city-scale plant biodiversity
	Bianca Lopez ¹ , Alexis Smith ² , Emily Minor ^{2 1} National Socio-Environmental Synthesis Center (SESYNC), ² University of Illinois at Chicago
14.45-1500	T0528 Urban back gardens in landscape-scale conservation planning: what are the barriers and facilitators for urban residents to manage their spaces for wildlife
	Briony Norton ¹ , Andrew Ramsey ¹ , David Sheffield ¹¹ University of Derby
15.00-15.15	T_8830 Conserving Urban Biodiversity: Design Strategies for the Production of Urban Landscapes
	in Italy
	Emma Salizzoni ¹ , Bianca Maria Rinaldi ¹ , Alessandro Gabbianelli ¹ <i>Politecnico di Torino - Interuniversity</i>
	Department of Regional and Urban Studies and Planning
15.15-15:30	T0180 Designing nature in cities to safeguard meaningful experiences of biodiversity in an
	urbanizing world
	Assaf Shwartz ¹¹ Human and biodiversity research group, Technion-Israel Institute of Technology

	Tuesday, 2 July 2019	
14.00-15.30		
	Symposium 13 - Addressing the challenges of the Anthropocene with strategic planning: novel ways to couple ecological sciences and territorial governance Room: U6 - 07 Session Organisers: Hersperger Anna M. ¹ , Grădinaru Simona R. ² , Pierri Daunt Beatriz ³ ¹ Swiss Federal Research Institute WSL, ² University of Bucharest, ³ State University of São Paulo	
14.00-14.15	T0907 Spatial planning and territorial sustainability: Advances and challenges of strategic environmental assessment.	
	Daniel Rozas ¹ , María Isabel López ¹ , Leonila Fernández ^{1 1} Faculty of Natural Resources, Department of Environmental Sciences, Geography. Universidad Católica de Temuco	
14.15-14.30	T0837 Changing visions: the impact of regional and county planning on land changes in Bucharest urban region Cristian Ioja ¹ , Simona Grădinaru ¹ , Ana Maria Popa ¹¹ University of Bucharest	
14.30-14.45	T0508 Wind power planning with a multicriteria approach - integrating biodiversity and ecosystem services in the Wind-GIS tool in Västernorrland, Sweden	
	Ulla Mörtberg ¹ , Deepa Manolan Kandy ¹¹ KTH Royal Institute of Technology, Stockholm	
14.45-15.00	T0861 A novel tool for strategic planning: an agent-based model of land use change explores alternative visions for woodland restoration in Scotland Vanessa Burton ¹ , Calum Brown ² , Darren Moseley ³ , Marc Metzger ¹¹ University of Edinburgh, ² Karlsruhe Institute of Technology, ³ Forest Research	
15.00-15.15	T_9007 Mapping cultural ecosystem services capacity and demand to enhance the understanding of interactions among socio-ecological system	

	Sirui Wang ¹ , Zhifang Wang ¹ , Zhongwei Zhu ¹ , Yaojin Zhou ¹ , Yinglu Miu ¹ , Hongpeng Fu ¹¹ College of
	Architecture and Landscape Architecture, Peking University
15.15-15.30	T0554 Ecosystem services as an integral support tool for green infrastructure and landscape
	planning: a case of agro-industrial landscapes in Latvia
	Anita Zariņa ¹ , Ivo Vinogradovs ¹ , Anda Ruskule ^{2 1} University of Latvia, ² Baltic Environmental Forum

Tuesday, 2 July 2019	
14.00-15.00	
	Symposium 11 - From urban agriculture to edible cities – challenges and chances
	for approaching sustainable urban socio-ecological systems
	Room: U6 - 08
	Session Organisers: Martina Artmann ¹ , Jan Vávra ² , Rommel Marius ³
	¹ Leibniz Institute of Ecological Urban and Regional Development (IOER), ² University of South Bohemia
	(USB), ³ ZOE, the Institute for inclusive and sustainable economies
14.00-14.15	T0101 Evaluation of ecosystem services of urban agriculture land for urban planning in Beijing
	Ruiming Ma ¹ , Jürgen Breuste ¹ , Maryam Bayat ² , Wenju Yun ³ ¹ China Agricultural University, ² Salyburg
	University, ³ Key Laboratory for Agricultural Land Quality Monitoring and Control
14.15-14.30	
	intention or an unexpected benefit for cities?
	Lenka Dubová ¹ , Jan Macháč ¹ , Alena Vacková ¹¹ J. E. Purkyne University in Usti nad Labem, Czech, Republic, Faculty of Social and Economic Studies - Institute for Economic and Environmental Policy
14 20 44 45	
14.30-14.45	T0409 Gradation of urban agriculture – Spatial distribution of various experience farms in the Tokyo Metropolitan Area, Japan
	Naomi Shimpo ¹¹ University of Tsukuba
14.45-15.00	
	agriculture in China
	Xiaoying Ding ¹ , Yukun Zhang ¹ , Juan Wang ¹¹ Tianjin University

Tuesday, 2 July 2019	
14.00-15.05	
	Symposium 22 - Land-use legacies and forest change: understanding the past to
	forecast the future
	Symposium 48 - The role of landscape experiments to inform large-scale habitat
	restoration
	Room: U6 - 09
	Session Organisers (22): Matteo Garbarino ¹ , Peter Weisberg ²
	¹ University of Torino, Dept. DISAFA, ² University of Nevada, Reno
	Session Organisers (48): Kevin Watts ^{1,2} , Kirsty Park ² , Elisa Fuentes-Montemayor ²
	¹ Forest Research, ² University of Stirling
14.00-14.15	T0935 Two centuries of extinction debt: landscape heterogeneity in the 18th and 19th centuries
	influences contemporary woodland ground beetle distribution
	Chris Foster ¹ , Jessica Neumann ¹ , Geoffrey Griffiths ¹ , Graham Holloway ¹ ¹ University of Reading
14.15-14.30	
	1930 and 2015
	Lucy Ridding ¹ , Stephen Watson ² , Adrian Newton ² , Clare Rowland ¹ , James Bullock ¹ ¹ Centre for Ecology
	and Hydrology, ² Bournemouth University
14.30-14.45	T0737 Landscape-level revegetation reverses the decline of woodland birds in rural environments Andrew Bennett ^{1,2} , Greg Holland ¹ , Rohan Clarke ^{3 1} La Trobe University, ² Arthur Rylah Institute for Environmental Research, ³ Monash University

14.45-15.00	T0214 Animal diversity responding to different forest restoration landscapes in the Qinling
	Mountains, China
	Xuehua Li ¹ , Yuke Zhang ¹ , Zixin Lv ¹ , Xiangyu Zhao ¹ , Xingzhong Yang ² , Xiaodong Jia ^{2 1} State Key Joint
	Laboratory of Environmental Simulation and Pollution Control, School of Environment, Tsinghua
	University, Beijing 100084, China, ² School of Life Sciences, Northwestern University, Shaanxi 710069,
	China
15.00-15.05	T0312 The Transformation of the Cultural Landscape with Washi Paper Industry in Gokayama Area,
	Japan
	Wen Wang ¹ , Katsue Fukamachi ¹ , Shozo Shibata ¹¹ Kyoto University

	Tuesday, 2 July 2019
14.00-15.30	
	Symposium 65 - Innovating teaching and learning landscape ecology to address the challenges of the Anthropocene (order to be confirmed) Room: U6 - 10 Session Organisers: Veerle Van Eetvelde ¹ , Simona Grădinaru ² , Wenche Dramstad ³ , Werner Rolf ⁴ ,
	Ileana Stupariu ² ¹ University of Ghent, Department of Geography, Landscape Research Unit, ² University of Bucharest, ³ NIBIO, ⁴ Chair for Strategic Landscape Planning and Management, Technical University of Munich
14.00-14.15	Introduction to Symposium 65
14.15-14.30	T0265 Between theory and practice - New training formats against the background of changing needs Anneliese Fuchs ¹ , Elisabeth Bachlechner ¹ , Michael Jungmeier ¹ , Susanne Glatz-Jorde ^{1 1} E.C.O. Institute of Ecology
14.30-14.45	T0955 Landscape' / 'Architecture' / 'Seeing'/ 'Acting' Structuring disciplinary dichotomies for ecological learning Rosalea Monacella ¹ , Bridget Keane ^{2 1} Harvard University, ² RMIT University
14.45-15.00	T0887 Bringing Landscape closer to biologists: teamwork for facing Anthropocene challenges in real life socioecosystems César Agustín López Santiago ¹ , Jose Antonio Gonzalez Novoa ^{1 1} Universidad Autónoma de Madrid
15.00-15.15	T0838 Landscape ecology in environmental education in Russian universities: is there a need for change in a changing environment? Oxana Klimanova ¹ , Nina Alexeeva ¹¹ Lomonosov Moscow State University
15.15-15.20	T0942 Going beyond traditional teaching methods with Inquiry Based Science Learning (IBSE) Marta Panisi ¹¹ ANISN (associazione Nazionale Insegnanti di Scienze Naturali); Liceo Camillo Golgi - Breno (BS)
15.20-15:25	T0256 Teaching and learning landscape ecology to landscape architects in Italy toward protective, adaptative, redundant landscape design Adriana Ghersi ¹ , Ilda Vagge ^{2 1} University of Genoa, Department of Architecture and Design, Polytechnic School, ² University of Milan, Department of Agricultural and Environmental Sciences
15:25-15:30	T0612 Impactful partnerships among graduate students and managers for regenerative landscape design Erica Smithwick Smithwick ¹¹ The Pennsylvania State University

Tuesday, 2 July 2019	
14.00-15.15	
	Symposium 55 - Assessing the patterns and drivers of land-use intensity change
	Room: U6 - 12
	Session Organisers: Robert Pazur ¹ , Matthias Bürgi ¹ , Alexander Prishchepov ²
	¹ Swiss Federal Research Institute WSL, ² University of Copenhagen

44.00.44.45	
14.00-14.15	T0748 Land system intensity change and their drivers in Mediterranean agricultural landscapes: a
	case study of the Vaucluse department (France)
	Marta Debolini ¹ , Martine Guerif ¹ <i>INRA UMR EMMAH</i>
14.15-14.30	T0769 Landscape Modification, Livelihood Losses, and Socio-political Conflicts: A Geospatial
	Analysis of Coastal Aquaculture Practices in West Bengal, India
	Debajit Datta ¹ , Mrinmoyee Naskar ²¹ Jadavpur University, ² Baruipur College
14.30-14.45	T0944 Understanding the effect of historic mega-fires on the structure and functions of Patagonian
	landscape of Chilean
	Ángela Hernandez-Moreno ¹¹ Centro de Investigación en Ecosistemas de la Patagonia
14.45-14.50	T0566 Exposure to human influence – an alternative spatial variable for land use change modelling
	Michal Druga ¹ , Jozef Minár ¹¹ Department of Physical Geography and Geoecology, Faculty of Natural
	Sciences, Comenius University in Bratislava
14.50-14.55	T0637 Past and present: 60 years of land use dynamics in south-central Chile.
	Katherine Gabriela Hermosilla Palma ¹ , Patricio Pliscoff ¹¹ Pontificia Universidad Católica de Chile
14.55-15.00	T0698 Land use intensity as a driving factor of semi-natural grassland management in relation to
	habitat type and rarity in Latvia (Eastern Baltic)
	Solvita Rūsiņa ¹ , Pēteris Lakovskis ² , Ilze Dūmiņa ¹ , Didzis Elferts ³ , Lauma Kupča ⁴ , Lauma Gustiņa ¹
	¹ Faculty of Geography and Earth Sciences, University of Latvia, ² Institute of Agricultural Resources and
	Economics, ³ Faculty of Biology, University of Latvia, ⁴ Latvian Museum of Natural History
15.00-15.05	T0759 Conserving Fragmented Mangroves in an Intensely Populated Landscape: A Multi-temporal
	Analysis of Forest Cover Changes in Coastal Odisha, India
	Sohini Neogy ¹ , Debajit Datta ¹¹ Jadavpur University
15.05-15.10	T0905 Drivers and effects of long term land use and landscape changes in the Sudety Mountains,
	SW Poland
	Agnieszka Latocha ¹ , Mariusz Szymanowski ¹¹ University of Wroclaw, Institute of Geography and
	Regional Development
15.10-15.15	T0921 Abandonment of agriculture on Russian steppe: spatial determinants and landscape
	configuration
	Robert Pazur ¹ , Alexander Prishchepov ² , Ksenya Myachina ³ , Sergey Levykin ³ , Matthias Bürgi ¹ ¹ Swiss
	Federal Research Institute WSL, ² University of Copenhagen, ³ Institute of Steppe of the Ural Branch of
	the Russian Academy of Sciences

	Tuesday, 2 July 2019
14.00-15.30	
	Symposium 14 - Linking natural and anthropogenic forces: landscape pattern and
	processes in global urbanized deltas and lowlands
	Room: U6 - 18
	Session Organisers: Zhifeng Wu ¹ , Paolo Tarolli ² , Xiuzhen Li ³
	¹ Guangzhou University, ² Padova University, ³ East China Normal University
14.00-14.15	T0578 Identifying upstream locations critical for downstream floods
	Karen Gabriels ¹ , Jos Van Orshoven ¹ , Patrick Willems ^{2 1} Department of Earth and Environmental
	Sciences, KU Leuven, ² Department of Civil Engineering, KU Leuven
14.15-14.30	• •
	Development
	Zhifeng Wu ¹ , Song Song ¹ , Weiguo Jiang ² , Xiankun Yang ¹¹ Guangzhou University, ² Beijing Normal University
14.30-14.45	T0712 Evaluating the anthropic impact on Indonesian Peatlands using the Airborne Electromagnetic method
	Sonia Silvestri ¹ , Rosemary Knight ² , Andrea Viezzoli ³ , Curtis Richardson ⁴ , Gusti Anshari ⁵ , Noah Dewar ²
	¹ Universita' di Padova – TESAF, ² Stanford University, ³ Aarhus Geophysics, ⁴ Duke University,
	⁵ Tanjungpura University
14.45-15.00	T0730 Cooling effect of water body in the Pearl River Delta: Patch size threshold

	Qianyuan Liu ¹ , Jian Peng ^{2 1} Key Laboratory for Environmental and Urban Sciences, School of Urban
	Planning and Design, Shenzhen Graduate School, Peking University, ² Laboratory for Earth Surface
	Processes, Ministry of Education, College of Urban and Environmental Sciences, Peking University
15.00-15.15	T0760 Analysing fragmentation patterns of interdunal wetlands along Medinipur Coastal Plain,
	India using landscape matrices
	Asit Kumar Roy ¹ , Debajit Datta ¹¹ Jadavpur University
15.15-15.30	Discussion

	Tuesday, 2 July 2019	
14.00-15.30		
	Symposium 39 - The design of the contemporary cities through a green and blue	
	infrastructure for Ecosystem services provision	
	Room: U6 – 1A	
	Session Organisers: Silvia Ronchi ¹ , Andrea Arcidiacono ¹ , Angela Colucci ²	
	¹ Department of Architecture and Urban Studies (DAStU), Politecnico di Milano, ² REsilienceLAB / SIEP- IALE	
14.00-14.15	Introduction to Symposium 39	
14.15-14.30		
	Maddalena Gioia Gibelli ¹ , Alessandra Borghini ¹ , Luca Dorbolò ¹ , Natalia Marzia Gusmerotti ² , Luigino	
	Pirola ³ Jacopo Chiara ³ , Maria Quarta ³ , Sarah Braccio ³ , Francesca La Greca ³ , Giorgio Pelassa ³ , Elena Porro ¹ Studio Gioia Gibelli, ² Istituto di Management, Scuola Superiore Sant'Anna- Pisa, ³ Studio	
	Architettura del Paesaggio ³ Gruppo di lavoro Regione Piemonte	
14.30-14.45		
	Renata Włodarczyk-Marciniak ¹ , Kinga Krauze ¹ , Daria Sikorska ^{1 1} European Regional Centre for	
	Ecohydrology of the Polish Academy of Sciences	
14.45-15.00	T0860 A multimethodological approach toward the evaluation of Ecosystem Services. A case study	
	in the South of Milan	
	Stefano Corsi ¹ , Antonio Longo ¹ , Catherine Dezio ¹ , Alessandra Oppio ¹¹ DISAA – Unimi	
15.00-15.15		
	Labs in Milan, Italy Israa Mahmoud ¹ , Marina Trentin ² , Maria Berrini ³ , Lorenzo Bono ³ , Stefano Casagrande ⁴ , Eugenio	
	Morello ¹¹ DASTU, Politecnico di Milano, ² Eliante, ³ Ambiente Italia, ⁴ Comune di Milano	
15.15-15.30		
	Gianumberto Caravello ^{1,2} , Eleni Katelouzou ² , Daniela Sartorato ² , Fiorenzo Catera ² , Gianpaolo	
	Barbariol ³ , Vittorio Spigai ^{4 1} Padova University, ² Comitato Mura di Padova, ³ Gruppo Giardino Storico -	
	Università di Padova, ⁴ IUAV (Istituto Universitario di Architettura di Venezia) & Comitato Mura di Padova	

Tuesday, 2 July 2019	
14.00-15.30	
	Symposium 56 - Biodiversity spillover in fragmented landscapes and effects on
	ecosystem services provision and regulation
	Room: U6 – 1B
	Session Organisers: Andrea Larissa Boesing ¹ , Paula Ribeiro Prist ¹
	¹ Department of Ecology, University of São Paulo
14.00-14.15	Introduction to Symposium 56
14.15-14.30	•
	Andrea Larissa Boesing ¹ , Elizabeth Nichols ² , Thiago Simon Marques ³ , Luiz Antonio Martinelli ⁴ , Jean
	Paul Metzger ^{5 1} University of São Paulo, ² Department of Biology, Swarthmore College, 500 College

	Avenue, Swarthmore, USA, ³ Center for Environmental Studies, University of Sorocaba, ⁴ Center for
	Nuclear Energy in Agriculture, University of São Paulo, ⁵ Department of Ecology, University of São
	Paulo
14.30-14.45	P0222 Landscape structure effects on the interaction of ants and birds as providers of pest control
	in coffee farms
	Natalia Aristizábal ¹ , Felipe Librán-Embid ² , Andrea Larissa Boesing ³ , Guilherme Prata Gonçalves ⁴ ,
	Emilien Rottier ⁵ , Jean Paul Metzger ^{3 1} University of Vermont, ² Georg-August-Universität Göttingen,
	³ University of São Paulo, ⁴ São Paulo State University, ⁵ University of Angers
14.45-15.00	T0110 A landscape perspective to optimize coffee yields through forest cover management at
	regional scales
	Adrian David González Chaves ¹ , Luísa Carvalheiro ² , Lucas Garibaldi ³ , Jean Paul Metzger ¹¹ Universidade
	de Sao Paulo, Department of Ecology, ² Universidade de Goias, ³ Universidad Nacional de Río Negro
15.00-15.15	P0127Does Semi-Natural Habitat Amplify Beneficial Spider Populations in a California
	Organic Vineyard?
	Cord Phelps ¹ , Lindsey Norgrove ¹ ¹ Bern University of Applied Sciences
15.15-15.30	T_9009 Complimentary spillover of tropical forest bees into surrounding open areas varies
	according to landscape context
	Danilo Boscolo ¹ , Laura Nery ¹ , Patricia Alves Ferreira ¹ , Juliana Takata ¹¹ University of São Paulo

	Tuesday, 2 July 2019
14.00-15.00	
	Symposium 02 - From conservation priority area to ecological security pattern
	Room: U6 – 1C
	Session Organisers: Jian Peng ¹ , Jeroen Meersmans ²
	¹ Peking University - College of Urban and Environmental Sciences, ² Cranfield University - School of
	Water, Energy and Environment
14.00-14.15	T0913 The role of nature-based solutions for water and wastewater treatment in delivering
14.00 14.15	ecosystem services and habitat connectivity in their wider landscape context.
	Joanna Zawadzka ¹ , Elaine Gallagher ¹ , Heather Smith ¹ , Ronald Corstanje ^{1 1} Cranfield University
14.15-14.30	T0732 Nature-based Regulation to Urban Thermal Risks: A Human Health Perspective
	Junxiang Li ¹ , Caiyan Wu ¹ , Shengzi Chen ¹ ¹ East China Normal University
14.30-14.45	T0959 Identifying the hotspots of anthropogenic heat in urban regions
	Ranhao Sun ¹¹ Research Center for Eco-Environmental Sciences, Chinese Academy of Sciences
14.45-15.00	T0330 Linking spatio-temporal change of urban heat island with cooling corridors identification in
	urban agglomeration
	Yaxin Hu ¹ , Jian Peng ^{2 1} Peking University Shenzhen Graduate School, ² Peking University College of
	Urban Environmental sciences

Tuesday, 2 July 2019	
14.00-15.30	
	Session Anthropogenic landscapes
	Room: U6 – 1D
14.00-14.15	T0151 Agricultural Landscapes of Densification. The Case of Luxembourg.
	Ivonne Weichold ^{1 1} University Luxembourg
14.15-14.30	T0112 Contribution of living landscapes on ecosystem services in small-holder farming systems Yi Zou ¹ , Felix J. J. A. Bianchi ² , Joop de Kraker ³ , Haijun Xiao ⁴ , Wopke van der Werf ^{5 1} Department of Health and Environmental Sciences, Xi'an Jiaotong-Liverpool University, ² Farming Systems Ecology,
	Wageningen University and Research, ³ Department of Science, Open University, ⁴ Institute of

	Entomology, Jiangxi Agricultural University, ⁵ Centre for Crop Systems Analysis, Wageningen University and Research
14.30-14.45	T0666 Identifying and supporting High Nature Value farmlands: lessons learned and future needs Sebastian Klimek ¹ , Ângela Lomba ² , Michael Strohbach ³ , Jens Dauber ¹ , David McCracken ^{4 1} Thünen Institute of Biodiversity, ² CIBIO-InBIO, Centro de Investigação em Biodiversidade e Recursos Genéticos da Universidade do Porto, ³ Landscape Ecology and Environmental Systems Analysis, Institute of Geoecology, Technische Universität Braunschweig, ⁴ Hill & Mountain Research Centre, Scotland's Rural College
14.45-15.00	T0235 Can private property increase land degradation in pastoralist systems? The tragedy of the
	commons in the North-Eastern Qinghai-Tibetan Plateau in China.
	Mattia C. Mancini ¹ , James D. A. Millington ¹ Department of Geography, King's College London
15.00-15.15	T0344 Place-Participation, Place-Alienation and Place-Production in Vernacular Landscape
	Sevgi Gormus ¹ , Serhat Cengiz ¹ , Bulent Yilmaz ^{1 1} Inonu University College of Fine Art and Design
	Landscape Architecture Department
15.15-15.30	T0517 Landscape ecology and tourism research - intangible risks and tangible rewards
	Sylwia Kulczyk ^{1 1} University of Warsaw, Faculty of Geography and Regional Studies

Tuesday, 2 July 2019	
14.00-15.30	
	Symposium 67 - Towards visionary peri-urban landscapes? Environmental
	governance mixes for sustainable peri-urbanization.
	Room: U6 – 1E
	Session Organisers: Marcin Spyra ¹ , Christine Fürst ¹ , Tereza Aubrechtova ² , Alina Schürmann ¹
	¹ Marthin Luther University Halle – Wittenberg, ² University of Ostrava
14.00-14.15	Introduction to Symposium 67
14.15-14.30	T0624 Beyond boundaries, collaborative governance in periurban landscapes. Evidences from
	Alpine metropolitan areas
	Aurore Meyfroidt ¹ , Martina Van Lierop ² , Alessandro Betta ^{3 1} University Grenoble Alpes, ² Technical
	University Munich, ³ University of Trento
14.30-14.45	5 ,
	Wildland–Urban Interface determination
	Dominik Kaim ¹¹ Jagiellonian University
14.45-15.00	
	Melissa Custic ¹¹ Chicago Region Trees Initiative
15.00-15.15	, , , ,
	Landscape Interiors (SALI, SAWK in Polish) - an Example from the Peri-Urban Zone of Wroclaw
	(Poland)
	Irena Niedźwiecka-Filipiak ¹ , Justyna Rubaszek ¹ , Anna Podolska ¹ , Jowita Pyszczek ¹¹ Wrocław University
	of Environmental and Life Sciences
15.15-15.30	T_8869 Research on the Integration Strategy of Suburban Fragmentation Landscape- Taking the
	Planning of Country Park Ring in Beijing Plain area as an Example
	Ruodong Han ¹ , Jianning Zhu ¹ , Tingting Huang ¹ , Ying Zhang ¹¹ Beijing Forestry University

Tuesday, 2 July 2019	
16.00-16.50	
	Symposium 19 - Promoting Ecosystem Services for Sustainable Development
	Goals
	Room: Aula Magna
	Session Organisers: Wenwu Zhao ¹ , Yihe Lu ² , Manish Kumar Goyal ⁵ , Francesco Cherubini ³ , Walter
	Musakwa ⁴ , Richard Ross Shaker ⁶ , Stefani Daryanto ⁷

	1 Frankty of Congraphical Science, Paijing Normal University 2 Passageh Contar for Foo Environmental
	¹ Faculty of Geographical Science, Beijing Normal University, ² Research Center for Eco-Environmental Sciences, Chinese Academy of Sciences, ³ Norwegian University of Science and Technology, ⁴ University
	of Johannesburg, ⁵ Indian Institute of Technology Indore, ⁶ Ryerson University, ⁷ Indiana University –
	Purdue University Indianapolis
16.00-16.05	T0310 Spatial and temporal dynamics of ecosystem services in the Sanjiangyuan National Park,
	China
	Wei Cao ¹ , Dan Wu ² , Lin Huang ¹ , Jiangwen Fan ¹ , Yunfeng Hu ^{1 1} Institute of Geographic Sciences and
	Natural Resources Research, CAS, ² Nanjing Institute of Environmental Sciences, Ministry of
	Environmental Protection
16.05-16.10	T0361 Different household livelihood strategies and influencing factors in Inner Mongolia's typical
	steppe
	Yang Liu ¹ , Jianguo Wu ² , Deyong Yu ¹ , Yongzhi Yan ³ , Wanxin Hei ³ , Qing <i>Zhang³¹Center for Human</i> –
	Environment System Sustainability (CHESS), State Key Laboratory of Earth Surface Processes and
	Resource Ecology (ESPRE), Beijing Normal University, ² School of Life Science & Global Institute of
	Sustainability, Arizona State University, ³ Ministry of Education Key Laboratory of Ecology and
	Resource Use of the Mongolian Plateau, School of Ecology and Environment, Inner Mongolia
	University
16.10-16.15	T0379 Significant Green Tree Retention in the Southern United States Contributes to Biodiversity
	Steve Demarais ¹ , Michael Parrish ¹ , T. Bently Wigley ² , Phil Jones, Andy Ezell ¹¹ <i>Mississippi State</i>
	University, ² National Council for Air and Stream Improvement
16.15-16.20	T0457 Mapping and promoting cultural ecosystem services using public participation for
	Sustainable Development Goals in Central-Hungary
	István Valánszki ¹ , Sándor Jombach ¹ , Krisztina Filepné Kovács ¹ ¹ Szent István University, Faculty of
	Landscape Architecture and Urbanism, Department of Landscape Planning and Regional
	Development
16.20-16.25	T0491 Application and challenge of big data in ecosystem service evaluation
	Zhongwei Zhu ¹¹ Peking University
16.25-16.30	T0495 An Integrated Land Use based Framework Matching Local Demand and Supply of Urban
	Ecosystem Services and Directing to the Implementation Actions in Fengxian District, Shanghai
	Wei Linlin ¹ , Ma Chen ¹ , Pan Sufeng ¹ , Cai Yongli ¹¹ East China Normal University
16.30-16.35	T0773 The effect of climate and land use change on global soil erosion
	Yi-Ming An ¹ , Wenwu Zhao ¹ , Ruijie Zhai ¹¹ Faculty of Geographical Science, Beijing Normal University
16.35-16.40	T0799 Plant-associated microorganisms may contribute to air pollution reduction in Milan urban
	area (northern Italy)
	Isabella Gandolfi ¹ , Emilio Padoa Schioppa ¹ , Claudia Canedoli ¹ , Diego Brambilla ¹ , David Cappelletti ² ,
	Bartolomeo Sebastiani ²¹ University of Milano-Bicocca, Dept. of Earth and Environmental Sciences,
	² University of Perugia, Dipartimento di Chimica, Biologia e Biotecnologie
16.40-16.45	T0914 The role of urban green spaces in care facilities for elderly people. Case study Romania
	Diana Andreea Onose ¹ , Cristian Ioan Ioja ¹ , Martina Artmann ² , Ana Maria Popa ¹ , Cristina Mitincu ¹
	¹ University of Bucharest - Centre for Environmental Research and Impact Studies, ² Leibniz Institute of
	Ecological Urban and Regional Development (IOER)
16.45-16.50	T0598 Establishment and Application of Ecological Suitability Evaluation System for Highway Line
	Selection
	Zhaoming Wang ¹¹ Research institute of highway, Ministry of Transport, China.

Tuesday, 2 July 2019	
16.00-16.45	
	Symposium 30 - Mapping and monitoring farmland biodiversity and ecosystem
	services
	Room: U6 - 02
	Session Organisers: Felix Herzog ¹ , Yunhui Liu ² , Majid Iravani ³ , Tian Xiang Yue ⁴
	¹ Agroscope, ² China Agricultural University, ³ University of Alberta / Alberta Biodiversity Monitoring
	Institute, ⁴ Chinese Academy of Sciences

16.00-16.15	T0586 Surface modelling of biodiversity and ecosystem services in China
	Tianxiang Yue ¹¹ State Key Laboratory of Resources and Environment Information System, Institute of
	Geographical Sciences and Natural Resources Research, University of Chinese Academy of Sciences
16.15-16.30	T0718 Developing a Semi-Automatic Classification tool to map habitats and GBI at European scale
	using OBIA method
	Judit Rubio-Delgado ¹ , Adara Pardo ¹ , Rolo Victor ¹ , María Jesús Montero ¹ , Gerardo Moreno ¹
	¹ INDEHESA, Forest Research Group, University of Extremadura
16.30-16.45	T0397 Mapping the Supply and Demand of Pollination Service for Pollination management: A Case
	Study in the Changping District of Beijing, China
	Yunhui Liu ¹ , Xiao Song ¹ , Panglong Wu ¹ ¹ College of Resources and Environmental Sciences, China
	Agricultural University

Tuesday, 2 July 2019	
16.00-17.30	
	Session Biodiversity Conservation
	Room: U6-03
16.00-16.15	T0843 Species traits and landscape changes as drivers of time lags in population decline and
	recovery
	Lauren Enright ¹ , Lisbeth Morrison ² , Katie Willis ¹ , Kevin Watts ³ , Simon Duffield ^{4 1} Imperial College
	London, ² University of Reading, ³ Forest Research, ⁴ Natural England
16.15-16.30	T_9010 Importance of habitat landscape heterogeneity to big mammal species: taking giant panda
	as the case
	Xuehua Liu ¹¹ Tsinghua University
16.30-16.45	T_0991 Movements and habitat use of river dolphins (Cetartiodactyla: Iniiidae) in the Amazon and
	Orinoco river basins, determined from satellite tagging
	Federico Mosquera Guerra ¹ , Fernando Trujillo ¹ , Marcelo Oliveira ² , Miriam Marmontel ³ , Hugo
	Mantilla-Meluk ⁴¹ Fundación Omacha, ² WWF, ³ Mamiraguá, ⁴ Universidad del Quindío
16.45-17.00	T0757 Managing fire and fauna Down Under – spatially explicit solutions to understand bird
	distributions in disparate ecosystems
	Frederick Rainsford ¹ , Kate Giljohann ² , Kate Senior ² , Luke Kelly ² , Andrew Bennett ¹¹ La Trobe University,
	² University of Melbourne
17.00-17.15	T0766 Monitoring and Mapping of Avifauna Diversity towards Assessment of Wetland Ecosystem
	Health: A Study of Ichhamati Floodplains in West Bengal, India
	Jibananda Gayen ¹ , Debajit Datta ¹¹ Jadavpur University
17.15-17.30	T0793b Managing fire and fauna Down Under – spatially explicit solutions to understand bird
	distributions in disparate ecosystems
	Frederick Rainsford ¹ , Kate Giljohann ² , Kate Senior ² , Luke Kelly ² , Andrew Bennett ¹¹ La Trobe University,
	² University of Melbourne

Tuesday, 2 July 2019	
16.00-17.45	
	Symposium 09 - Scoping with future challenges in mountain landscapes
	Room: Aula Martini (U6 - 04)
	Session Organisers: Uta Schirpke ^{1,2} , Genxu Wang ³ , Jie Gong ⁴ , Ulrike Tappeiner ^{1,2} , Georg Leitinger ¹ , Emilio Padoa-Schioppa ⁵ , Fausto Manes ⁶ , Per Angelstam ⁷
	¹ University of Innsbruck, Department of Ecology; ² Eurac Research, Institute for Alpine Environment,
	³ Institute of Mountain Hazards and Environment, Chinese Academy of Sciences, ⁴ Lanzhou University,
	⁵ University of Milano-Bicocca, ⁶ University of Roma - La Sapienza,
	⁷ Swedish University of Agricultural Sciences
16.00-16.15	T0639 The Concept of Green Carrying Capacity and Application Framework of Green Carrying
	Capacity in Three-River-Source National Park
	Genxu Wang ¹ , Hui Yu ¹ , Genxu Wang ¹ , Yan yang ¹ , Ruiying Chang ¹ , Yaqiong Lv ^{1 1} Institute of Mountain
	Hazards and Environment, Chinese Academy of Sciences

16.15-16.30	T0044 Upcoming trade-offs between ecosystem services in mountain regions: outdoor recreation
	vs. habitat provision
	Hieronymus Jäger ¹ , Uta Schirpke ² , Ulrike Tappeiner ¹¹ University of Innsbruck, ² Eurac Research
16.30-16.45	T_8908 Landscape protection vs mountain economic development – can conflicts be avoided? The Sudety Mountains casy study (SW Poland)
	Karolina Krolikowska ¹ , Agnieszka Latocha ^{2 1} WSB University in Wroclaw, ² Institute of Geography and
	Regional Development, University of Wroclaw
16.45-17.00	T0094 Are forested landscapes protecting against torrential hazards? Empirical, large scale
10.45-17.00	evidence from the Alps
	Julius Sebald ¹ , Cornelius Senf ² , Micha Heiser ³ , Christian Scheidl ³ , Dirk Pflugmacher ⁴ , Rupert Seidl ¹
	¹ Institute for Silviculture, Department of Forest and Soil Sciences, University of Natural Resources and
	Life Sciences (BOKU) Vienna, ² Integrative Research Institute on Transformations of Human-
	Environment Systems (IRI THESys), ³ Institute of Mountain Risk Engineering, Department of Civil
	Engineering and Natural Hazards, University of Natural Resources and Life Sciences (BOKU) Vienna,
	⁴ Geography Department, Humboldt-Universität zu Berlin
17.00-17.15	T0577 Long-term economic valuation of the protection service of forests against rockfall
	considering disturbances
	Christine Moos ¹ , Dorren Luuk ¹ , Mélanie Thomas ^{1 1} Bern University of Applied Sciences
17.15-17.20	T0057 Effects of habitat structure and human disturbance on wintering black necked cranes in
	protected areas, Southwest China
	Zhaolu Wu ¹¹ School of Ecology and Environmental Sciences & Yunnan Key Laboratory for Plateau
	Mountain Ecology and Restoration of Degraded Environments, Yunnan University
17.20-17.25	T0140 Spatiotemporal variation of heavy metal pollutions and ecological risk assessment in the
	Qinling Mountains
	Xuehua Liu ¹ , Zhaoxue Tian ¹ , Wanlong Sun ¹ , Yuke Zhang ¹ , Xiangbo He ² , Baisuo He ^{3 1} Tsinghua University, ² Foping Nature Reserve, ³ Shaanxi Changqing National Nature Reserve Administration
17.25-17.30	Total Ground bryophytes regulate soil carbon cycling in subalpine forest ecosystem on the east
17.25-17.50	edge of the Tibet Plateau
	Shouqin Sun ¹ , Genxu Wang ¹¹ Institute of Mountain Hazards and Environment, Chinese Academy of
	Sciences
17.30-17.35	T0555 Anthropogenic nitrogen deposition increases soil carbon sequestration by enhancing new
	carbon of the soil aggregate formation in a montane forest
	Ruiying Chang ¹ , Genxu Wang ¹¹ Key Laboratory of Mountain Environment Evolvement and Regulation,
	Institute of Mountain Hazards and Environment, Chinese Academy of Sciences
17.35-17.40	T0503 Impact of climate change on the hydrological response of mountain catchments in the
	Beskydy Protected Landscape Area, Czech Republic.
	Stanislav Ruman ¹¹ University of Ostrava
17.40-17.45	T_0977 Effects of Fire Severity and Topography on Soil Black Carbon Accumulation in Boreal Forest
	of Northeast China
	Yu Chang ¹ , Wentao Huang ² , Yuanman Hu ¹¹ CAS Key Laboratory of Forest Ecology and Management,
	Institute of Applied Ecology, Chinese academy of Sciences, ² Institute of Applied Ecology, Chinese
	academy of Sciences

Tuesday, 2 July 2019	
16.00-17.30	
	Symposium 50 - Disturbance, degradation, and restoration in fragile ecosystems:
	Implications for resource distribution and ecosystem service
	Room: U6 - 05
	Session Organisers: Junran Li ¹ , Sujith Ravi ² , Shiliang Liu ³ , Yihe Lv ⁴
	¹ The University of Tulsa, Tulsa, OK, USA, ² Temple University, Philadelphia, PA, USA, ³ Beijing Normal
	University, ⁴ Research Centre for Eco-environment Sciences, Chinese Academy of Sciences

16.00-16.15	T0484 Fire history influences butterfly diversity in critically endangered south african renosterveld Emmeline Topp ¹ , Jacqueline Loos ² , Friederike Sieve ³ , Teja Tscharntke ^{1 1} Georg-August University Goettingen, ² Institute of Ecology, Faculty of Sustainability, Leuphana University Lueneburg, ³ Leuphana University Lueneburg
16.15-16.30	T0635 The changes in the vegetation patterns in human dominated landscapes caused by disturbances and degradation. Diana Pungar ¹ , Robert Gerald Henry Bunce ¹ , Kalev Sepp ¹ , Janar Raet ¹ , Miguel Villoslada Peciña ¹ ¹ Estonian University of Life Sciences (EMU)
16.30-16.45	T0652 Effects of invasive plant species Quercus rubra on native forest ecosystems Chiara Ferré ¹ , Rodolfo Gentili ¹ , Elisa Cardarelli ² , Chiara Montagnani ¹ , Giuseppe Bogliani ² , Sandra Citterio ^{1 1} Department of Earth and Environmental Sciences, University of Milano-Bicocca, Piazza della Scienza 1, 20126 Milano, Italy, ² Department of Earth and Environmental Science, University of Pavia, Via Ferrata 9, 27100 Pavia, Italy
16.45-17.00	T0945 Effects of land use and cover change and disturbances regime on the spatial resilience characteristics of the coastal landscape of south-central Chile. Gonzalo Rebolledo ^{1,2,3} , Cristian Echeverría ^{2,4} , Mauricio Aguayo ^{2,5 1} Doctorado en Ciencias Ambientales, Facultad de Ciencias Ambientales, Universidad de Concepción, Chile, ² Laboratorio de Ecología del Paisaje, Facultad de Ciencias Forestales, Universidad de Concepción, Chile, ³ Laboratorio de Planifiación Territorial, Depto. de Ciencias Ambientales, Universidad Católica de Temuco, Chile, ⁴ Núcleo Milenio Centro para el Impacto Socioeconómico de las Políticas Ambientales (CESIEP), ⁵ Centro EULA Chile, Facultad de Ciencias Ambientales, Universidad de Concepción, Chile.
17.00-17.15	
17.15-17.20	
17.20-17.25	T0538 Enhancing protection for wetlandscapes Irena Creed ^{1 1} University of Saskatchewan
17.25-17.30	T0539 Spatiotemporal heterogeneity of land use change due to the ecological restoration and urbanization in the Chinese loess hilly region Haitang Hu ¹ , Yihe LV ^{2 1} Beijing Research Center for Information Technology in Agriculture, BAFFS, ² Research Center for Eco-Environmental Sciences, ,CAS

Tuesday, 2 July 2019	
16.00-17.30	
	Symposium 13 - Addressing the challenges of the Anthropocene with strategic
	planning: novel ways to couple ecological sciences and territorial governance
	Room: U6 - 07
	Session Organisers: Hersperger Anna M. ¹ , Grădinaru Simona R. ² , Pierri Daunt Beatriz ³
	¹ Swiss Federal Research Institute WSL, ² University of Bucharest, ³ State University of São Paulo
16.00-16.05	
	Danna Lyu ¹ , Jian Peng ^{2 1} School of Urban Planning and Design, Shenzhen Graduate School, Peking
	University, ² College of Urban and Environmental Sciences, Peking University
16:05-16:10	T0899 Assessing and monitoring land management on functional urban areas: a suggested
	framework and indicator
	Erika Bazzato ¹ , Michela Marignani ¹¹ University of Cagliari
16:10-16.15	T0494 Inundation simulation for the riverbed elevation changes caused by quarrying in Panay
	River, Capiz, Philippines
	Aicel Mae Alvarez ¹ , Nappy Navarra ¹ College of Architecture, University of the Philippines

16.15-16.30	T_8868 Coproducing a local Landscape Character Assessment to guide strategic planning for Wilmslow, Cheshire
	Jonathan Porter ¹ , Jemma Simpson ¹ , John Handley ² , Jean Hill ² ¹ Countryscape, ² Wilmslow
	Neighbourhood Plan Group
16.30-16.45	T0946 Evolution of strategic planning in a flagship protected area of China
	Wei Liu ¹ , Dihua Li ²¹ IIASA, ² Peking University
16.45-16.50	T0657 Ecosystem service assessment as basis for regional development planning, steering concept
	and educational activities Johannes Ruedisser
16.50-16.55	T_0993a Worldwide human-wildlife conflicts: insights on why parrots forage in agricultural lands
	and its outcomes Jomar Magalhaes Barbosa
16.55-17.00	T0482 Assessing the extent of willife vehicle collissions (WVCs) on Cyprus road network
	Ioannis Vogiatzakis ¹ , Savvas Zotos ¹ , Maria Zomeni ¹ , Vassilis Litskas ¹ , Stalo Leontiou ¹ , Ioannis
	Vogiatzakis ¹¹ Open University of Cyprus
17.00-17.15	T_0971 Rural landscape strategies – between conflict management and place making
	JorgenPrimdahl

	Tuesday, 2 July 2019	
16.00-17.45	Session Habitat fragmentation and landscape connectivity U6-08	
16.00-16.15	T0734 Estimating parameters of landscape resistance using spatial autoregressive models Erin E. Peterson ¹ , Ephraim M. Hanks ² , Mevin B. Hooten ³ , Jay M. Ver Hoef ⁴ , Marie-Josee Fortin ⁵ ¹ Queensland University of Technology, ² Pennsylvania State University, ³ Colorado State University, ⁴ NOAA National Marine Mammal Laboratory, Alaska Fisheries Science Centre, ⁵ University of Toronto	
16.15-16.30	T0128 Analysing gene flow in heterogeneous landscapes: why and how to use genetic graphs? Paul Savary ^{1,2,3} , Hervé Moal ³ , Stéphane Garnier ² , Jean-Christophe Foltete ^{1 1} UMR ThéMA (Université de Bourgogne-Franche-Comté – CNRS), ² UMR Biogéosciences (Université de Bourgogne-Franche-Comté CNRS), ³ ARP-Astrance	
16.30-16.45	interactions Kimberly With ¹ , Daniel Pavuk ^{2 1} Kansas State University, ² Bowling Green State University	
16.45-17.00	T0725 Contrasted responses of carabid (Coleoptera: Carabidae) communities' functional structure to local and landscape characteristics in forest fragments and hedgerows Ronan Marrec ¹ , Adèle Le Naviel ¹ , Vincent Le Roux ¹ , Guillaume Decocq ¹ ¹ EDYSAN UMR 7058 CNRS- UPJV	
17.00-17.15	T0396 The impacts of roads on sub-Saharan African ecosystems: a systematic review Lavinia Perumal ¹ , Mark New ² , Matthias Jonas ³ , Wei Liu ^{3 1} University of Cape Town, ² African Climate and Development Initiative, ³ International Institute for Applied Systems Analysis	
17.15-17.30	T0064 Accounting for landscape connectivity uncertainties in predicting roadkills: a comparative approach between path selection functions and habitat suitability models Francesco Valerio ¹ , Filipe Carvalho ² , A. Márcia Barbosa ³ , António Mira ³ , Sara M. Santos ¹¹ UBC – Conservation Biology Lab; Department of Biology, University of Évora, Évora, Portugal, ² Research Center in Biodiversity and Genetic Resources (CIBIO/InBIO), University of Porto, Campus Agrário de Vairão, 4485-661 Vairão, Portugal; Department of Zoology and Entomology, School of Biological and Environmental Sciences, University of Fort Hare, Private Bag X1314, Alice 5700, South Africa, ³ Department of Biology, University of Portugal	
17.30-17.45		

Tuesday, 2 July 2019

	Session Urban forestry
	Room: U6-09
16.00-16.15	T0017 The cooling and ventilation effects of trees configuration in residential area in central China
10.00-10.15	Li Zhang ¹ ¹ Huazhong Agricultural University
16.15-16.30	T0134 Interannual Variation of Phenological Seasons in Beijing Demonstrates the Effect of Climate
	Change on Urban Vegetation
	Xiaoyi Xing ¹ , Peiyao Hao ¹ , Li Dong ¹¹ School of Landscape Architecture, Beijing Forestry University
16.30-16.45	T0209 Strategy of Conserving Beijing's Imperial Garden Group as Urban National Park
	Tianxin Zhang ^{1 1} Peking University
16.45-17.00	T0696 Growth of two street tree species in Kyoto City, Japan
	Tasuku Shoda ¹ , Junichi Imanishi ² , Shozo Shibata ^{3 1} Graduate School of Agriculture, Kyoto University,
	² Graduate School of Life and Environmental Sciences, Osaka Prefecture University, ³ Graduate School
	of Global Environmental Studies, Kyoto University
17.00-17.15	
	city. Racibórz case study.
	Patrycja Przewoźna ^{1,2} , Piotr Chmielewski ^{3,1} , Karolina Zięba-Kulawik ^{4,1} , Paweł Hawryło ⁴ , Adam Inglot ^{5,1} , Piotr Wężyk ^{4,1 1} Institute of Sociology, Faculty of Social Sciences Adam Mickiewicz University in Poznan, ² Institute of Geoecology and Geoinformation Adam Mickiewicz University in Poznan, ³ Faculty of Artes
	Liberales University of Warsaw, ⁴ Institute of Forest Resources Management, Faculty of Forestry
	University of Agriculture in Krakow, ⁵ Faculty of Civil and Environmental Engineering Gdansk University
	of Technology Gdansk, Poland
17.15-17.30	
	Michele Puxeddu, Silvana Fais ¹ , Francesco Cuccuru ¹ , Nicola Cau ¹¹ Dipartimento di Ingegneria Civile,
	Ambientale e Architettura (DICAAR), Università di Cagliari

	Tuesday, 2 July 2019	
16.00-17.15		
	Symposium 65 - Innovating teaching and learning landscape ecology to address the	
	challenges of the Anthropocene	
	Room: U6 - 10	
	Session Organisers: Veerle Van Eetvelde ¹ , Simona Grădinaru ² , Wenche Dramstad ³ , Werner Rolf ⁴ , Ileana Stupariu ²	
	¹ University of Ghent, Department of Geography, Landscape Research Unit, ² University of Bucharest, ³ NIBIO, ⁴ Chair for Strategic Landscape Planning and Management, Technical University of Munich	
16.00-16.05		
	Helene Wagner ¹ , Melanie Murphy ² , Lisette Waits ^{3 1} University of Toronto, ² University of Wyoming,	
	³ University of Idaho	
16.05-16.10		
	Emily Okallau ¹¹ Chicago Region Trees Initiative	
16.10-16.25		
	schools to increase knowledge on the importance and role of the Natura 2000 Network Matteo Lener ¹ , Maria Cecilia Natalia ¹ , Paola Vinesi ^{2 1} Italian Institute for Environmental Protection and Research (ISPRA - Istituto Superiore per la Protezione e la Ricerca Ambientale), ² Ares 2.0	
16.25-16.40	T0683 Experiencing ecosystem services in the landscape	
	Ulrike Tappeiner ^{1,2} , Johannes Rüdisser ¹ , Sarah Kerle ^{1 1} University of Innsbruck, Department of Ecology,	
	² Eurac Research, Institute for Alpine Environment	
16.40-16.55		
	observatory	
	Maria da Graça Saraiva Saraiva ¹ , Isabel Loupa-Ramos ² , Veerle Van Eetvelde ^{3 1} <i>CIAUD/University of</i>	
10 45 17 15	Lisbon, ² IST/University of Lisbon, ³ Uniniversity of Ghent, Department of Geography	
16.45-17.15	Discussion	

Tuesday, 2 July 2019
Symposium 14 - Linking natural and anthropogenic forces: landscape pattern and
processes in global urbanized deltas and lowlands
Room: U6 - 18
Session Organisers: Zhifeng Wu ¹ , Paolo Tarolli ² , Xiuzhen Li ³
¹ Guangzhou University, ² Padova University, ³ East China Normal University
T8795 Urban transformation of river landscapes in mainland China over the past 60 years
Xiankun Yang ^{1 1} Guangzhou University
T0107 Island ecosystem management based on ecological vulnerability simulation and prediction: a case study of Zhujiajian Island
Zuolun Xie ¹ , Xiuzhen Li ¹ , Shenliang Chen ^{1 1} State Key Laboratory of Estuarine and Coastal Research, East China Normal University
T0313 Analysis of Urban Residential Density Based on Low Altitude UAV Tilt Photogrammetry Renbo Luo ¹ , Wei Wu ¹ , Zhifeng Wu ¹ ¹ School of Geographical Sciences, Guangzhou University
T0316 Characterizing the impact of urban morphology heterogeneity on land surface temperature
in Guangzhou, China
Guanhua Guo ¹ , Zhifeng Wu ¹¹ Guangzhou University

Tuesday, 2 July 2019	
16.00-17.20	
	Symposium 39 - The design of the contemporary cities through a green and blue
	infrastructure for Ecosystem services provision
	Room: U6 – 1A
	Session Organisers: Silvia Ronchi ¹ , Andrea Arcidiacono ¹ , Angela Colucci ²
	¹ Department of Architecture and Urban Studies (DAStU), Politecnico di Milano, ² REsilienceLAB / SIEP-
	IALE
16.00-16.15	
	Jamarber Malltezi ¹ , Sherina Dalipaj ² , Erdona Demiraj ¹ , Sulejman Sulce ¹ , Jamarber Malltezi ¹
	¹ Agricultural Univeristy of Tirana, ² Tirana Parks and Recreational Agency, Municipality of Tirana
16.15-16.30	T0939 Survey of the Social Environmental Designs for Ecosystem-based Adaptation and Preliminary
	Disaster Prevention utilizing the Green Infrastructure and Eco-DRR from the research of Kumamoto
	Earthquake
	Naoko Fujita ¹¹ University of Tsukuba
16.30-16.45	
	Rosalea Monacella ^{1 1} Harvard University
16.45-17.00	
	Luisa Pedrazzini ^{1 1} Regione Lombardia
17.00-17.05	, , , , , , , , , , , , , , , , , , , ,
	Allen Hao Zhang ¹¹ Technological and Higher Education Institute of Hong Kong
17.05-17.10	
	Neven Tandarić ¹ , Christopher D. Ives ¹ , Charles Watkins ¹¹ University of Nottingham
17.10-17.15	
	Yilun Li ¹ , Shuxin Fan ¹ , Peiyao Hao ¹ , Li Dong ¹¹ School of Landscape Architecture, Beijing Forestry
17.15-17.20	University P0198 Agent-based simulation as an innovative approach to the design of green compact cities
17.15-17.20	Francesco Orsi ¹¹ University of Trento

Tuesday, 2 July 2019

16.00-16.45	
	Symposium 56 - Biodiversity spillover in fragmented landscapes and effects on
	ecosystem services provision and regulation
	Room: U6 – 1B
	Session Organisers: Andrea Larissa Boesing ¹ , Paula Ribeiro Prist ¹
	¹ Department of Ecology, University of São Paulo
16.00-16.15	T0546 Spillover of pollinator diversity and services from forest to oil palm in Jambi, Indonesia
	Kevin Li ¹ , Ingo Grass ¹ , Jonathan Fung ² , Fuad Nurdiansyah ³ , Damayanti Buchori ⁴ , Teja Tscharntke ¹
	¹ University of Goettingen, ² University of Bremen, ³ University of Jambi, ⁴ Bogor Agricultural University
16.15-16.30	
	Carolina Montealegre-Talero ¹ , Andrea Larissa Boesing ¹ , Jean Paul Metzger ¹ ¹ Department of Ecology,
	University of São Paulo
16.30-16.45	T_8915 Stepping into the forest: the potential for cross-habitat spillover of an emerging anthrax
	pathogen in West Africa
	Lindsay Campbell ¹ , Daniel Romero-Alvarez ² , A. Townsend Peterson ^{2 1} Florida Medical Entomology
	Laboratory, Dept of Entomology & Nematology, IFAS, University of Florida, ² Biodiversity Institute,
	Dept of Ecology and Evolutionary Biology, University of Kansas

16.00-17.30 Session Anthropogenic landscapes Room: U6 – 1D 16.00-16.15 T0804 Green seawall: challenge to conversion from gray to green infrastructure. Hajime Matsushima ¹ , Akira Suzuki ² , Yoshihiko Hirabuki ³ , Kouji Kimura ⁴ , Xiangmei Zhong ⁵ , A ¹ Research Faculty of Agruculture, Hokkaido University, ² Kita-no-satohama Hana-no-kakeha Network, ³ Faculty of Liberal Arts, Tohoku Gakuin University, ⁴ Snow Brand Seed Co., Ltd, ⁵ Gr school of Agriculture, Hokkaido University, ⁶ Board of Education, Chatan town 16.15-16.30 T0661 Ecological connectivity along the Tiber River: a GIS based study linking land use cha habitats availability Silvia Pili ¹ , Giampiero Mazzocchi ¹ , Davide Marino ^{2 1} Sapienza University, ² Università Molise	aduate
Room: U6 – 1D 16.00-16.15 T0804 Green seawall: challenge to conversion from gray to green infrastructure. Hajime Matsushima ¹ , Akira Suzuki ² , Yoshihiko Hirabuki ³ , Kouji Kimura ⁴ , Xiangmei Zhong ⁵ , A ¹ Research Faculty of Agruculture, Hokkaido University, ² Kita-no-satohama Hana-no-kakeha Network, ³ Faculty of Liberal Arts, Tohoku Gakuin University, ⁴ Snow Brand Seed Co., Ltd, ⁵ Gr school of Agriculture, Hokkaido University, ⁶ Board of Education, Chatan town 16.15-16.30 T0661 Ecological connectivity along the Tiber River: a GIS based study linking land use cha habitats availability	aduate
 16.00-16.15 T0804 Green seawall: challenge to conversion from gray to green infrastructure. Hajime Matsushima¹, Akira Suzuki², Yoshihiko Hirabuki³, Kouji Kimura⁴, Xiangmei Zhong⁵, A ¹Research Faculty of Agruculture, Hokkaido University, ²Kita-no-satohama Hana-no-kakeha Network, ³Faculty of Liberal Arts, Tohoku Gakuin University, ⁴Snow Brand Seed Co., Ltd, ⁵Gr school of Agriculture, Hokkaido University, ⁶Board of Education, Chatan town 16.15-16.30 T0661 Ecological connectivity along the Tiber River: a GIS based study linking land use cha habitats availability 	aduate
 Hajime Matsushima¹, Akira Suzuki², Yoshihiko Hirabuki³, Kouji Kimura⁴, Xiangmei Zhong⁵, A ¹Research Faculty of Agruculture, Hokkaido University, ²Kita-no-satohama Hana-no-kakeha Network, ³Faculty of Liberal Arts, Tohoku Gakuin University, ⁴Snow Brand Seed Co., Ltd, ⁵Grischool of Agriculture, Hokkaido University, ⁶Board of Education, Chatan town 16.15-16.30 T0661 Ecological connectivity along the Tiber River: a GIS based study linking land use chabitats availability 	aduate
 ¹Research Faculty of Agruculture, Hokkaido University, ²Kita-no-satohama Hana-no-kakeha Network, ³Faculty of Liberal Arts, Tohoku Gakuin University, ⁴Snow Brand Seed Co., Ltd, ⁵Gr school of Agriculture, Hokkaido University, ⁶Board of Education, Chatan town 16.15-16.30 T0661 Ecological connectivity along the Tiber River: a GIS based study linking land use cha habitats availability 	aduate
 Network, ³Faculty of Liberal Arts, Tohoku Gakuin University, ⁴Snow Brand Seed Co., Ltd, ⁵Graschool of Agriculture, Hokkaido University, ⁶Board of Education, Chatan town 16.15-16.30 T0661 Ecological connectivity along the Tiber River: a GIS based study linking land use chahabitats availability 	aduate
school of Agriculture, Hokkaido University, ⁶ Board of Education, Chatan town 16.15-16.30 T0661 Ecological connectivity along the Tiber River: a GIS based study linking land use cha habitats availability	
16.15-16.30 T0661 Ecological connectivity along the Tiber River: a GIS based study linking land use cha habitats availability	anges and
habitats availability	anges and
Silvia Pili ¹ Giampiero Mazzocchi ¹ Davide Marino ²¹ Sanjenza University ² Università Molice	
Sivia Fin , Glampiero Wazzoccin , Davide Warno Superiza Oniversity, Oniversita Wonse	
16.30-16.45 T_7777 Remote sensing in a landscape planning perspective: a multi-scale analysis for mi	smatches
between regulating and provisioning Ecosystem Services	
Federica Marando ¹ , Alessandro Sebastiani ¹ , Fausto Manes ^{1 1} Sapienza University of Rome	
16.45-17.00 T0348 Modeling of Landscape Pattern-Process Interaction for Ankara City	
Serhat Cengiz ¹ , Serhat Cengiz ¹ , Dicle Oguz ² , Sevgi Gormus ¹¹ Inonu University College of Fine	e Art and
Design Landscape Architecture Department, ² Ankara University	
17.00-17.15 T0649 Technomass: building a bridge between urban ecology, metabolism and planning	
Luis Inostroza ^{1, 1} Universidad Autonoma de Chile	
17.15 – T0264 Mediterranean riparian forests as carbon bankers	
17.30 M Rosário Fernandes ¹ , Francisca C. Aguiar ¹ , Alexandra Correia ¹ , M João Martins ¹ , Nuno Ric	o², José M.
C. Pereira ¹¹ Forest Research Centre (CEF), School of Agriculture, University of Lisbon, ² The N	avigator
Company	

Tuesday, 2 July 2019	
16.00-16.45	
	Symposium 67 - Towards visionary peri-urban landscapes? Environmental
	governance mixes for sustainable peri-urbanization.
	Room: U6 – 1E
	Session Organisers: Marcin Spyra ¹ , Christine Fürst ¹ , Tereza Aubrechtova ² , Alina Schürmann ¹
	¹ Marthin Luther University Halle – Wittenberg, ² University of Ostrava

16.00-16.15	P_8196 Long-term land use changes driven by urbanization and their environmental influences
	Zita Izakovičová ¹ , Peter Mederly ² , František Petrovič ^{2 1} Institute of Landscape Ecology, Slovak Academy
	of Sciences, ² Department of Ecology and Environmental Sciences, Constantine the Philosopher
	University, Nitra
16.15-16.30	P0072 Spatial modeling of environmental risk of shallow groundwater in a typical urbanizing area,
	northeast China
	Jianbing Wei ¹ , Shiqian Gao ¹ , Quanguo Cheng ¹¹ College of Environment, Shenyang University, Key
	Laboratory of Eco-restoration of Regional Contaminated Environment, MOE
16.30-16.35	T0929 Types of suburban neighbourhoods in Warsaw agglomeration in the perspective of spatial
	and social integrity
	Paweł Sudra ¹ , Dorota Mantey ^{2 1} National Institute for Spatial Policy and Housing (KIPPiM), ² University
	of Warsaw
16.35-16.40	T0357 Neglected urban open spaces as a potential cultural ecosystem services provisioning areas in
	peri-urban context
	Marcin Spyra ¹ , Tereza Aubrechtova ² , Luis Inostroza ³ , Petr Krpec ^{2 1} Martin-Luther University Halle-
	Wittenberg, ² University of Ostrava, ³ Ruhr-University Bochum
16.40-16.45	T0035 Linking land use pattern to soil antibiotic contamination in a peri-urban area
	Fangkai Zhao ¹ , Lei Yang ¹ , Liding Chen ¹ , Long Sun ¹ , Shoujuan Li ¹¹ Research Center for Eco-
	Environmental Sciences, Chinese Academy of Sciences

Springer Journal "Landscape Ecology" - Call for Papers!

Springer journal *Landscape Ecology* is the flagship journal of the **International** Association for Landscape Ecology.

It publishes theoretical, methodological, and empirical studies that help better understand and improve the ecology and sustainability of landscapes.

The journal welcomes manuscripts that focus on:

- (1) Flows and redistributions of organisms, materials, and energy in landscape mosaics;
- (2) Landscape connectivity and habitat fragmentation;
- (3) Ecosystem services in dynamic landscapes;
- (4) Landscape history and legacy effects;

(5) Landscape and climate change interactions (particularly landscape-based mitigation and adaptation approaches);

- (6) Landscape sustainability and resilience;
- (7) Ecological impacts and mechanisms of land use/land cover change;
- (8) Scaling relations of patterns and processes across landscapes;
- (9) Innovative methods in landscape analysis and modeling;
- (10) Accuracy assessment and uncertainty analysis of landscape studies.

Landscape Ecology publishes several types of papers such as Research Articles, Perspectives, Reviews, and Short Communications. As timely assessments of key topics in landscape ecology are critically important for advancing the theory and practice of the field, the journal encourages the submission of reviews and perspective articles that synthesize existing knowledge and ideas, critique existing perspectives and approaches, and explore new research frontiers. We also offer incentives to students and Early Career Researchers when their Perspectives or Reviews paper is accepted for publication. In addition, Short Communications are designed for rapid publications of novel research results as well as new methods and techniques.


Landscape Ecology is the key barometer of how the field is progressing and, therefore, accepts the best papers that represent *your* science and your profession. Learn more about Springer journal Landscape Ecology and submit your paper today! If you have any questions, please contact the Editor-in-Chief, Dr. Jianguo (Jingle) Wu (Arizona State University) (Jingle.Wu@asu.edu) or Takeesha Moerland-Torpey (Springer Nature, Netherlands) (takeesha.moerland-torpey@springernature.com).

Springer will be attending the 10th IALE World Congress. Feel free to stop by the exhibit stand to discuss the journal with Takeesha Moerland-Torpey, Associate Editor of the Ecology and Conservation journal program at Springer Nature.

For the latest *Landscape Ecology_(#SNLAND*) content:



@SpringerEcology @SpringerPlants



Thursday, 4 th July 2019	
08.30-10.00	PLENARY SESSION Round table discussion on the impacts of landscape ecology for societies today and in the future, Room: Aula Magna
	Cristine Fürst (chair and moderator)
	Yazidhi Bamatuze (Secretary general IALE Africa), Henry Bulley (IALE Africa), Li Li (Iale International), Ramesh Krishnamurthy (India), An Thinh Nguyen (Vietnam), Hans Bruyninckx (Europe), Veerle van Eetvelde (Europe), Felix Kienast (Switzerland), Emilio Padoa-Schioppa (Italy), Pinar Pamukshu (Turkey), Luis Inostroza (Chile); Rob Scheller (North America), Janet Franklin (North America), Sima Fakheran (Iran), Ksenia Merekalova (Russia)

	Thursday, 4 th July 2019
10.30-12.30	Symposium 19 - Promoting Ecosystem Services for Sustainable Development Goals
	Room: Aula Magna Session Organisers: Wenwu Zhao ¹ , Yihe Lu ² , Manish Kumar Goyal ⁵ , Francesco Cherubini ³ , Walter Musakwa ⁴ , Richard Ross Shaker ⁶ , Stefani Daryanto ⁷ ¹ Faculty of Geographical Science, Beijing Normal University, ² Research Center for Eco- Environmental Sciences, Chinese Academy of Sciences, ³ Norwegian University of Science and Technology, ⁴ University of Johannesburg, ⁵ Indian Institute of Technology Indore, ⁶ Ryerson
10.30-10.45	University, ⁷ Indiana University – Purdue University Indianapolis T0230 Impacts of land management and land cover change on albedo - a global assessment Cristina Maria Iordan ¹ , Bo Huang ¹ , Xiangping Hu ¹ , Otavio Cavalett ¹ , Helene Muri ¹ , Francesco
10.45-11.00	Cherubini11Norwegian University of Science and TechnologyT0873 The path towards MAES EstoniaMiguel Villoslada1, Kalev Sepp11Estonian University of Life Sciences
11.00-11.15	T0893 Detecting critical scales and fragmentation thresholds for chimpanzee habitat connectivity in Liberia Amy Frazier ¹ , Catherine Hudson ¹ , Miroslav Honzak ² , Keith Gaddis ³ , Celio Helder Sousa ^{3 1} Arizona State University ² Conservation International ³ National Aeronautics and Space Administration
11:15-11.30	T0991 Linking microbial structure to ecosystem function for improved prediction of ecosystem processes Kusum Naithani ¹¹ University of Arkansas
11.30-11.45	T0992 Worldwide human-wildlife conflicts: insights on why parrots forage in agricultural lands and its outcomes Jomar Magalhaes Barbosa ¹ , Miguel Ángel Romero Gil ¹ , Fernando Hiraldo ¹ , José Luis Tella ¹ ¹ Department of Conservation Biology, Estación Biologica de Doñana, C.S.I.C.
11.45-12.00	T1012 Niche Evolution of China's Provincial Social–Economic–Natural Complex Ecosystems, 2005–2015 Shuan-ning Zheng ¹ , Yuan-tong Jiang ¹ , Chun-yuan Zhao ¹ , Ye-ning Wang ^{1 1} Institute of Urban Environment, Chinese Academy of Sciences
12.00-12.15	T8783 The Ecosystem Services of wetlands: a diachronic analysis of landscape changes in six Italian Ramsar Sites Serena D'Ambrogi ¹ , Riccardo Santolini ² , Francesca Assennato ¹ , Alice Cavalli ³ , Susanna D'Antoni ¹ , Michele Munafò (ISPRA), Ines Marinosci ¹ , Giovanni Pasini ⁴ , Giovanna Panza ⁴ , Elisa Morri ^{2 1} /SPRA ² University of Urbino ³ /USS Pavia, ⁴ CREN

Thursday, 4 th July 2019	
10.30-12.30	
	Symposium 30 - Mapping and monitoring
	farmland biodiversity and ecosystem services
	Room: U6-02
	Session Organisers: Felix Herzog ¹ , Yunhui Liu ² , Majid Iravani ³ , Tian Xiang Yue ⁴
	¹ Agroscope ² China Agricultural University ³ University of Alberta / Alberta Biodiversity Monitoring
	Institute ⁴ Chinese Academy of Sciences
10.30-10.35	T0727 Beyond the stand: Reviewing landscape fragmentation measures and dynamics on
	biodiversity and ecosystem services in Southeast Asia
	Michaela Lo ¹ , Yves Laumonier ^{1 1} CIFOR
10.35-10.40	T0594 Beyond agricultural production: using remote sensing to map farmlands' biodiversity
	Edyta Wozniak ¹ , Wlodek Kofman ^{1,2} , Sebastian Aleksandrowicz ¹ , Marcin Rybicki ¹ , Stanislaw
	Lewiński ¹ , Artur Łączyński ^{3 1} Space Research Centre of The Polish Academy of Sciences ² Institut de
10.40-10.45	Planetologie et d'Astrophysique de Grenoble, CNRS/UGA ³ Central Statistical Office of Poland T0307 Similarities of carabid assemblages in neighboring cereal and grassland fields in three
10.40-10.45	intensive agricultural areas
	Damien Massaloux ¹ , Benoit Sarrazin ¹ , Anthony Roume ¹ , Vincent Tolon ¹ , Alexander Wezel ¹¹ /SARA-
	Lyon
10.45-11.00	T0234 Landscape effects on crop pest biocontrol are modulated by local pesticide use.
	Sandrine Petit ¹¹ INRA
11.00-11.15	T0936 Landscape agronomy: bibliometric insights on key issues and background concepts of a
	conceptual framework
	Davide Rizzo ¹ , Elisa Marraccini ² , Marc Benoît ³ , Claudine Thenail ⁴ , Sylvie Lardon ^{5 1} Chair in
	Agricultural Machinery and New Technologies, UniLaSalle ² InTerACT UP 2018.C102, UniLaSalle
	³ INRA ⁴ INRA, UMR 0980 BAGAP "Biodiversité AGroécologie et Aménagement du Paysage" ⁵ INRA et AgroParisTech, UMR Territoires
11:15-11.30	T0106 Could farming practices subsidized by the European agricultural policy lead to a better
	nature condition and fight against climate change?
	Marta Perez-Soba ¹¹ Joint Research Centre, European Commission
11.30-11.45	T0601 Multi-dimensional Assessment of Agrarian Cultural Landscape Values: A Case Study of
	Duman Agricultural Landscape of Barangay Sta. Monica
	Joshua Cunanan ¹ , Nappy Navarra ^{2 1} De la Salle - College of St. Benilde, School of Design and Arts
11.45-12.00	² University of the Philippines - DIliman T0335 Costs-effectiveness of wildlife-friendly practices for multiple taxa: a landscape scale
11.43-12.00	approach
	Hila Segre ¹ , Yohay Carmel ¹ , Assaf Shwartz ¹ ¹ Technion - Israel Institute of Technology
12.00-12.05	T0834 Contrasting classification models in coastal landscapes: studying Golfo de Arauco, at
	south-central Chile
	Vannia Ruíz ¹ , Juan Munizaga ² , Fernando Ureta ² ¹ Pontificia Universidad Católica de Chile
	² Universidad de Concepción

Thursday, 4 th July 2019	
10.30-12.30	Symposium 42 – Landscape monitoring: best practices and new developments for an integrated assessment of landscape change

	Room: U6-03
	Symposium organizers: Flurina Wartmann ¹ , Felix Kienast ¹ , Marcel Hunziker ¹
	¹ Federal Research Institute for Forest, Snow and Landscape (WSL)
10.30-10.45	T0075 - A review of integrated approaches for landscape monitoring Felix Kienast, Swiss Federal
	Research Institute for Forest, Snow and Landscape
10.45-11.00	T0231 An integrated monitoring of landscape perception
	Flurina M. Wartmann ¹ , Marcel Hunziker ¹ , Felix Kienast ^{1 1} Swiss Federal Research Institute for
	Forest, Snow and Landscape (WSL)
11.00-11.15	T0765 Monitoring mountain summer farming landscapes in Norway through an area frame
	survey
	Sebastian Eiter ¹ , Geir-Harald Strand ¹ , Wendy Fjellstad ¹ , Kari Stensgaard ¹ ¹ NIBIO - Norwegian
	Institute of Bioeconomy Research
11:15-11.30	T0444 Monitoring the visual landscape quality based on farm census data
11.15 11.50	Beatrice Schüpbach ¹ , Andreas Roesch ¹ , Thomas Walter ¹ , Erich Szerencsits ¹ Agroscope
11.30-11.45	T0817 Integrating wilderness qualities into landscape monitoring
11.30-11.45	Brenda Maria Zoderer ¹ , Erich Tasser ² , Steve Carver ³ , Ulrike Tappeiner ^{1 1} Department of Ecology,
	University of Innsbruck ² Institute for Alpine Environment, Eurac Research ³ School of Geography,
	University of Leeds
11.45-12.00	P_0227 Survey on community livelihoods and landscape change along the Nzhelele and Levubu
	river catchments in the Limpopo Province, South Africa
	Walter Musakwa ¹ , Shuai Wang ² , Fangli Wei ² , Lerato Malapane ³ , Eric Mashimbye ⁴ , Sydney
	Mavengahama ⁵ ¹ Department of Town and Regional Planning, University of Johannebsurg ² Beijing
	Normal University ³ University of Johannesburg ⁴ Stellenbosch University ⁵ North West University
12.00-12.15	T0884 Assessing the "Landscape quality" and the Cultural Ecosystem Services through
	quantitative and qualitative indicators: an overview of the literature
	Lionella Scazzosi ¹ , Raffaella Laviscio ¹ , Paola Branduini ¹ , Andrea L'Erario ²
	¹ PaRID – Research and International Documentation for Landscape, Dept. of Architecture, Built
	environment and Construction engineering (DABC), Politecnico di Milano, Italy
	² PhD student in Preservation of the Architectural Heritage, Dept. of Architecture and Urban Studies
	(DAStU), Politecnico di Milano, Italy
12.15-12.30	T0219 Landscape monitoring and performance evaluation to establish learning landscapes
	Enrico Celio ¹ , Sven-Erik Rabe ¹ ¹ ETH Zürich - IRL - PLUS
l	

Thursday, 4 th July 2019	
10.30-12.45	Symposium 59 - Understanding the capacity of Landscape connectivity and ecosystem integrity to supply multiple ecosystem services: insights into sustainable landscapes Room: Aula Martini (U6-04) Session Organisers: Luque Sandra ¹ , Le Louarn Marine ¹ , van Dijk Jiska ² ¹ IRSTEA National Research Institute of Science and Technology for Environment and Agriculture ² NINA
10.30-10.45	Introduction to Symposium 59
10.45-11.00	T0903 A Landscape level approach of green infrastructure multifunctionality: from species conservation to ecosystem services producing areas Philip Roche ^{1,2} , C. Sylvie Campagne ^{1,3} , Stien Heremans ⁴ , Geert De Blust ⁴ , Jiska Van Dijk ⁵ ¹ IRSTEA ² UMR RECOVER ³ Institute of Physical Geography & Landscape Ecology; Leibniz Universität Hannover ⁴ INBO ⁵ NINA

11.00-11.15	T0245 Combining connectivity and habitat suitability models as decision-making tools: a case
	study in the south of France
	Marine Le Louarn ¹ , Maxime Lenormand ¹ , Sandra Luque ¹¹ IRSTEA
11:15-11.30	T0362 How forest edges contribute to landscape connectivity?
	Deconchat Marc ¹ , Barbaro Luc ¹ , Brin Antoine ² , Calatayud François ¹
	¹ INRA/DYNAFOR ² EIPurpan/DYNAFOR
11.30-11.45	T0247 Quantifying simultaneously habitat loss and fragmentation for mobile species in
	continuous landscapes through Habitat Functionality - applied to Norwegian reindeer
	Bram Van Moorter ¹ , Ilkka Kivimaki ² , Manuela Panzacchi ¹ , Santiago Saura ³ , Marco Saerens ⁴
	¹ Norwegian Institute for Nature Research ² Aalto University ³ Joint Research Centre, European
	Commission ⁴Université catholique de Louvain
11.45-12.00	T0177 Planning tools for landscape connectivity and threatened species conservation in a
	forestry context
	Dydee Mann ¹¹ Forest Practices Authority
12.00-12.15	T0324 Global trends in protected area connectivity from 2010 to 2018
	Santiago Saura ¹ , Bastian Bertzky ¹ , Lucy Bastin ¹ , Luca Battistella ¹ , Andrea Mandrici ¹ , Gregoire
	Dubois ¹¹ European Commission, Joint Research Centre
12.15-12.20	T0385 A trait-based approach to unravel the effects of habitat connectivity and habitat amount
	on weeds
	Léa Uroy ¹⁻² , Cendrine Mony ³ , Aude Ernoult ¹ , Audrey Alignier ² ¹ University of Rennes, UMR CNRS
	6553 Ecobio, 35000, Rennes, France ² INRA of Rennes, UMR INRA 0980 Bagap, 35000, Rennes,
	France.
12.20-12.25	T0752 Modelling the connectivity of the coastal social-ecological networks subject to oceanic
	hazards
40.05.40.00	Antoine Collin ¹ , Dorothée James ¹ , Joachim Claudet ¹ ¹ EPHE, PSL Université Paris, CNRS LETG
12.25-12.30	T0271 Effects of wooded networks on biological control: synergy or antagonism?
	Florence Hecq ¹ , Charlotte Francis ¹ , Thierry Hance ^{2 1} Earth and Life Institute, Université Catholique de Louvain ² Université catholique de Louvain
12.30-12.35	P0106 Wetlands connectivity matters for maintenance of amphibian populations in different
12.30-12.35	wetland network configurations
	Patrizia Zamberletti ¹⁻² , Marta Zaffaroni ¹⁻³ , Francesco Accatino ¹⁻⁴ , Irena Creed ⁵ , Carlo De Michele ⁶
	¹ INRA ² BioSP ³ PSH ⁴ UMR SADAPT ⁵ School of Environment and Sustainability, University of
	Saskatchewan ⁶ Department of Civil and Environmental Engineering, Politecnico di Milano
12.35-12.40	T0464 Effects of network conductivity of linear landscape elements on arthropod and plant
12.33-12.40	communities in agricultural landscapes modelled with circuit theory
	Jan Thiele ¹ , Jens Schirmel ² , Sascha Buchholz ^{3 1} Thünen Institute of Biodiversity ² University of
	Koblenz-Landau, Institute for Environmental Science ³ Technische Universität Berlin, Department
	of Ecology
12.40-12.45	T0373 Study on ecological route selection of subtropical mountain expressway in China.
	Zhaoming Wang ¹ , Dong Zhang ¹ , Shegang Shao ¹ , Minmin Yuan ¹ , Dong Ni ¹ , Chao Wang ² ¹ Research
	Institute of Highway, Ministry of Transport, China. ² Guangdong traffic construction co. LTD

	Thursday, 4 th July 2019	
10.30-12.30	Symposium 18 Temporal dynamics in landscape science: New applications and opportunities in social-ecological systems Room: U6-05 Session Organisers: Alexander Killion ¹ , Mario Torralba ² , Patrick Behrer ³ , Jessica Gilbert ⁴ , Adam Dixon ⁵¹ The National Socio-Environmental Synthesis Center ² University of Kassel ³ Harvard University ⁴ Texas A&M University ⁵ University of Maryland Baltimore County	
10.30-10.45	Introduction to Symposium 18	

10.45-11.00	T0049 Designing spatiotemporal multifunctional landscapes to support dynamic wildlife
	conservation
	Alexander Killion ¹ , Adam Dixon ² , Jessica Gilbert ³ , Mario Torralba ⁴ , Patrick Greiner ⁵ , Patrick Behrer ⁶
	¹ Boise State University ² University of Maryland Baltimore County ³ Texas A&M University
	⁴ University of Kassel ⁵ Vanderbilt University ⁶ Harvard University
11.00-11.15	T0010 Examining socio-ecological connectivity through urban garden networks across varying
	cityscapes
	Monika Egerer ¹ , Nakisha Fouch ² , Elsa Anderson ³ , Mysha Clarke ⁴ , Melissa Davidson ⁵
	¹ Environmental Studies, University of California, Santa Cruz ² Dept. Wildlife and Fisheries Biology,
	Clemson University ³ Dept. of Biological Sciences, University of Illinois at Chicago ⁴ Geography and
	the Environment, Villanova University ⁵ School of Sustainability, Arizona State University
11.15-11.30	T0206 Spatiotemporal overlap of pesticide use and species richness in California, USA
	Ashley Larsen ¹ , Andrew MacDonald ² ¹ Bren School of Environmental Science & Management, UC
	Santa Barbara ² Earth Research Institute, UC Santa Barbara
11.30-11.45	T0669 Socio-ecological systems: Identification and spatial mapping in the Central Himalayas
	Praveen Kumar ¹ , P.K. Joshi ¹ , Christine Fürst ² School of Environmental Sciences, Jawaharlal Nehru
	University, New Delhi, India ² Institut für Geowissenschaften und Geographie, Martin Luther
	Universität Halle, Halle, Germany
11.45-12.00	T0862 Land systems on the move: A new spatiotemporal data-driven approach on land system
	modelling applied to the Mediterranean basin.
	Johanna Fusco ^{1 1} Institut Méditerranéen de Biodiversité et d'Ecologie (IMBE) / Mediterranean
	Institute for Biodiversity and Ecology (Aix-en-Provence, FR)
12.00-12.15	T_0974 The Connected Nature of Landscape Transformation: A case study of Asian Carp
	Jordan Besek ¹¹ SUNY at Buffalo
12.15-12.30	T0641 The tragedy of the parks: lessons for protecting nature in post-conflict Colombia
	Nicola Clerici ¹ , Dolors Armenteras ² , Peter Kareiva ³ , Rodrigo Botero ⁴ , Juan Pablo Ramírez Delgado ⁵ ,
	Duan Biggs ⁶¹ Biology Program, Faculty of Natural Sciences and Mathematics Universidad del
	Rosario ² Ecología del Paisaje y Modelación de Ecosistemas-ECOLMOD, Departamento de Biología,
	Universidad Nacional de Colombia ³ Institute of the Environment and Sustainability, University of
	California ⁴ Fundación para la Conservación y el Desarrollo Sostenible ⁵ Natural Resource and
	Environmental Studies Institute, University of Northern British Columbia ⁶ Environmental Futures
	Research Institute. Griffith University

Thursday, 4 th July 2019	
10.30-12.30	
	Symposium 74 Biocultural Landscapes During the Anthropocene
	Room: U6-06
	Session Organisers: Inocencio Jr. Buot ¹ , Regan Leonardus Kaswanto ²
	¹ University of the Philippines Los Baños ² Bogor Agricultural University
10.30-10.45	Introduction to Symposium 18
10.45-11.00	T0123 Water and Nutrient Dynamics in Muyong Forest and Rice Terraces (muyong-payoh
	system) in Banaue, Philippines
	Damasa Macandog ¹ , Milben Bragais ¹ , Jennifer Edrial ¹ , Marc Brian Manlubatan ¹ , Marc Anthony
	Rabena ¹ , Ma. Bernice Carmela Liquigan ¹ ¹ University of the Philippines Los Banos
11.00-11.15	T0036 Identification of the dynamics of change in the historical- ecological characteristics of the
	rural territory in the Northern Apennines: Val Tidone and Val di Nizza in the Oltrepò Pavese
	Anita Calegari
11.15-11.30	T0309 Biocultural landscape of Carpinus tschonoskii var. torta, a national natural monument in
	Japan
	Nobukazu Nakagoshi ¹¹ Hiroshima University
11.30-11.45	T0314 Pattern of vegetation structure along elevational gradients in a tropical biocultural
	landscape

	Inocencio E Buot Jr ^{1,2 1} University of the Philippines Los Banos ² University of the Philippines Open University
11.45-12.00	T0015 Fragmentation drivers in Polillo Islands key biodiversity area, Polillo Quezon, Philippines Leajim Villanueva ^{1,2} , Carmelita Rebancos ^{1,2} , Dante Gideon Vergara ^{1,2} , Eleno Peralta ^{1,3 1} UPLB ² SESAM ³ CNFR
12.00-12.15	T0305 An Assessment of a Biocultural Landscape using Community Wellbeing Approaches Merites Merida Buot ¹ , Virginia R. Cardenas, Ma. Zenia Dulce, Rona Montecalbo-Ignacio, Bertito M. Laganson, Rumela C. Bullecer ¹ Department of Human Kinetics, College of Arts and Sciences, University of the Philippines Los Banos
12.15-12.30	T0736 Vegetation stand structure analysis using quadrat method and auto-cad in a tropical forest ecosystem in Banaue, Ifugao, Northern Luzon, Philippines Mark Anthony Rabena ^{1,2} , Damasa Macandog ^{1 1} Institute of Biological Sciences, College of Arts and Sciences, University of the Philippines Los Banos ² Faculty of Management and Development Studies, University of the Philippines Open University

	Thursday, 4 th July 2019	
10.30-12.30		
	Symposium 49 Challenges for subterranean landscape	
	conservation in the world's karst regions	
	Room: U6-07	
	Session Organisers Claudia Canedoli ¹ , Chris Groves ² , Emilio Padoa-Schioppa ¹	
	¹ Università Milano Bicocca ² Crawford Hydrology Laboratory	
10.30-10.45	Introduction to Symposium 49	
11.00-11.15	T0111 Diversity of aquatic cave animals and their conservation status in China	
	Yahui Zhao ¹¹ Institute of Zoology, Chinese Academy of Sciences	
11.15-11.30	T0525 Protecting the World's Longest Cave: Should We Think About Caves or Karst Landscapes?	
	Chris Groves ¹ , Rickard S. Toomey ² , Rick Olson ² , Kurt Helf ² , Barclay Trimble ^{2 1} Crawford Hydrology	
	Laboratory, Department of Geography and Geology, Western Kentucky University	
	² Mammoth Cave National Park	
11.30-11.45	T0695 Vulnerable invertebrates in shallow subterranean habitats of Washington, D.C.	
	Jenna Keany ¹ , David Culver ¹ , Mikaila Milton ² ¹ American University Department of Environmental	
	Science ² National Park Service National Capital Parks East	
11.45-12.00	T0849 Landscape conservation of karst regions	
	Claudia Canedoli ¹ , Emilio Padoa-Schioppa ¹¹ Department of earth and environmental sciences	
	University of Milano-Bicocca	

	Thursday, 4 th July 2019	
10.30-12.30		
	Symposium 40 Challenge and opportunity	
	in the creation of bee landscapes	
	Room: U6-08	
	Session Organisers: Sabine van Rooij ¹ , Eveliene Steingrover ¹ , Arjen de Groot ¹ , Lawrence	
	Jones-Walters ¹	
	¹ Wageningen Environmental Research	
10.30-10.45	Introduction to Symposium 40	
10.45-11.00	T0811 'Bee landscapes' as an effective strategy to counter the decline of pollinating insects; an	
	example in the Netherlands	
	Steingröver Eveliene ¹ , van Rooij Sabine ¹ , Pleijte Marcel ¹ ¹ Wageningen Environmental Research	
11.00-11.15	T0083 From potential to practical: Conserving pollinators in urban public greenspace	

	Mary Gardiner ¹ , Katherin Turo ¹¹ The Ohio State University
11.15-11.30	T0863 How to use Citizen Science to promote action on wild pollinators Nieke Knoben ¹¹ Naturalis Biodiversity Center
11.30-11.45	T0854 Restoring and reconnecting (bumble)bee habitat in an agricultural landscape in the NetherlandsG. Arjen de Groot ¹ , David Kleijn ^{2 1} Wageningen Environmental Research ² Plant Ecology and Nature Conservation, Wageningen University
11.45-12.00	T_8801 Using floral strips in sunflower-dominated landscapes to promote wild bees and pollination servicesJosé A. González ¹ , Violeta Hevia ¹ , Jorge Ortega ¹ , Libertad Chapinal ¹ , Aura Pérez-Morín ¹¹ Social- ecological Systems Lab, Universidad Autónoma de Madrid
12.00-12.15	T0429 Effect of landscape structure on pollination service by the native honeybee (Apis cerana) to hyuganatsu (Citrus tamurana) in Aya UNESCO Biosphere Reserve Yasushi Mitsuda ¹¹ University of Miyazaki
12.15-12.30	T0808 How to optimise the creation of beescapes through a EU wide mapping approach Carlo Rega ¹ , Maria Luisa Paracchini ¹ <i>European Commission - Joint Research Centre</i>

	Thursday, 4 th July 2019	
10.30-12.30	Symposium 26 Application of novel remote sensing data and techniques to habitat and biological assessments Room: U6-09 Session Organisers: Bronwyn Price ¹ , Christian Ginzler ¹ , Janine Bolliger ¹ ¹ Swiss Federal Research Institute WSL	
10.30-10.45	Introduction to Symposium 26	
10.45-11.00	T_1010 Rapid Assessment Study of Typhoon Disaster in the Urban Agglomerations Along Western Taiwan Straits Region Based on Remote Sensing Data of Night Lighting Hao-wei Wang ¹ , Chun-yuan Zhao ¹ , Wan-gui Zhou ¹ , Ye-ning Wang ¹¹ Institute of Urban Environment, Chinese Academy of Sciences	
11.00-11.15	T0690 Retrieving early indicators of high impact of an invasive ecosystem engineer from remote sensing data André Große-Stoltenberg ¹ , Christine Hellmann ² , Jan Thiele ³ , Christiane Werner ² , Jens Oldeland ⁴ ¹ Landscape Ecology and Landscape Planning, Justus-Liebig-Universität Gießen ² Ecosystem Physiology, Albert-Ludwigs-Universität Freiburg ³ Thünen-Institut für Biodiversität ⁴ Biodiversity, Ecology and Evolution of Plants, Biocentre Klein Flottbek and Botanical Garden, Universität Hamburg	
11.15-11.30	T0275 Mapping compositional diversity in mediterranean sparse forests using sentinel-2 imagery Semiha Demirbas Caglayan ¹ , Uğur Murat Leloğlu ² , Can Bilgin ² , Achilleas Psomas ¹ , Lars Waser ¹ , Christian Ginzler ¹¹ Swiss Federal Research Institute WSL ² Middle East Technical University	
11.30-11.45	T_8857 Surrogate Method for Biodiversity Assessment and Conservation Prioritization in the Indian Himalayan Region Ramesh Krishnamurthy ¹ , Sujata Upgupta ¹ , Arunkumar Ananthakumar ¹ , Tanvi Gaur ¹ ¹ Wildlife Institute of India	
11.45-12.00	T0713 Landscape analysis of light pollution in Korean national parks using VIIRS DNB nighttime images Chan Yong Sung ¹¹ Hanbat National University	
12.00-12.15	T0878 Tropical reservoirs as hourglasses of dam-related ecosystem changes Fritz Kleinschroth ¹ , Scott Winton ¹ , ElisaCalamita ¹ , Jaboury Ghazoul ¹¹ <i>ETH Zurich</i>	
12.15-12.20	T0681 Automated mapping and modelling of habitat types at the national extent for Switzerland – a first prototype Bronwyn Price ¹ , Christian Ginzler ¹¹ Swiss Federal Research Institute WSL	

12.20-12.25	T0087 Harnessing the use of declassified historical satellite images in land use change research –
	case study from Latvia-Russia border area
	Zigmars Rendenieks ¹ , Mihai Daniel Nita ² , Volker Christian Radeloff ^{3 1} University of Latvia
	² Transilvania University of Brasov ³ University of Wisconsin Madison

	Thursday, 4 th July 2019	
10.30-12.45	Symposium 24 Multiple roles for landscape ecology in future farming systems Room: U6-10 Session Organisers: Diane Pearson ¹ , Richard Aspinall ² , Julian Gorman ³ ¹ Professor in Environmental Management, School of Agriculture and Environment, Massey University ² Independent scholar and honorary research fellow, James Hutton Institute ³ Research Fellow in Natural-resources Based Livelihoods, Research Institute for the Environment and Livelihoods, Charles Darwin University	
10.30-10.45	Introduction to Symposium 24	
10.45-11.00	T0168 What can landscape ecology contribute towards the challenges facing agriculture and the need for agricultural change in New Zealand? Diane Pearson ¹¹ School of Agriculture and Environment, Massey University	
11.00-11.15	T0258 Beyond Margalef: Testing the links of landscape structure and energy and information flows driven by farming with biodiversity Joan Marull ^{1 1} Metropolitan Laboratory of Ecology and Territory of Barcelona. Autonomous University of Barcelona	
11.15-11.30	T0295 Using landscape ecology to help take a more holistic approach to agribusiness: The Kakadu Plum industry in northern Australia as a case study. Julian Gorman ¹ , Diane Pearson ²¹ Charles Darwin University, ² Massey University	
11.30-11.45	T0439 Developing a comprehensive knowledge system to support the ecological optimization of agriculture in Switzerland Erich Szerencsits ¹ , Attilio Benini ¹¹ Agroscope	
11.45-12.00	T0454 Interplay of agroecology models in the study of landscape ecosystem services trade-offs Floriane Colas ¹ , Jeff Norville ¹ , Simon Labarthe ¹ , Vincent Martinet ¹ , Francesco Accatino ¹¹ /NRA	
12.00-12.15	T0583 Accounting for environment in sustainability assessments: measuring and modelling bioeconomic impacts across agricultural landscapes Richard Aspinall ¹ , Michele Staiano ^{2 1} Independent scholar, c/o James Hutton Institute ² Statistics Technology and Analysis of Data, Department of Industrial Engineering, University of Naples Federico II	
12.15-12.30	T0785 Estimating effect of farming practices on sediments and nutrients loading using SWAT model Petr Krpec ¹ , ¹ University of Ostrava	
12.30-12.45	T0842 Sustainable soil management in arable landscapes and invertebrate prey availability to farmland birds Sofia Biffi ¹ , Les Firbank ¹¹ University of Leeds	

Thursday, 4 th July 2019	
10.30-12.30	
	Symposium 46 Landscape trajectories during the long Anthropocene:
	dialogues between ecology and archaeology
	Room: U6-12
	Session Organisers: Giuseppe Bazan ¹ , Angelo Castrorao Barba ¹
	¹ Università di Palermo

10.30-10.45	Introduction to Symposium 46
10.45-11.00	T0011 Historical Ecology: a Robust Bridge between Archaeology and Ecology
	Carole Crumley ¹¹ Swedish Agricultural University, Uppsala
11.00-11.15	T0200 The transformations of the agricultural landscape between the 6th and the 1st
	millennium BC
	Leonor Peña-Chocarro ¹ , Guillem Pérez-Jordà ^{1 1} Spanish National Research Council
11.15-11.30	T_0965 Landscape trajectory reconstruction of Sele coastal plain: from the Magna Grecia
	settlement of Hera Argiva (Southern Italy) to present day.
	Carmine Guarino ¹ , Maria Rosaria Senatore ¹ , Giuseppe Baiamonte ¹ , Agostino Meo ¹¹ University of
	Sannio
11.30-11.45	T_9015 Using soil charcoal to explore the ecosystem history
	Pille Tomson ¹ , Kalev Sepp ¹¹ Estonian University of Life Sciences
11.45-12.00	T0405 Pines and Mines. Shaping the landscape of Sounion National Park (C. Greece) since the
	antiquity
	Dimitris Kazanis ¹¹ Department of Ecology and Systematics, Faculty of Biology, National and
	Kapodistrian University of Athens
12.00-12.15	T0761 An agricultural system in a hostile environment: the Late Roman site of Umm al-Dabadib
	- Kharga Oasis (Egypt)
	Antonello Migliozzi ¹ , Giovanni Battista Chirico ¹ , Stefano Mazzoleni ¹ , Corinna Rossi ²¹ Dipartimento
	di Agraria - Musa-Musei delle Scienze Agrarie, Università di Napoli Federico II
	² Department ABC - Politecnico di Milano
12.15-12.30	T0472 Deciphering the trajectories of historic landscapes for assisting the historic landscape
	characterization in Kuling Town, Lushan national park, China
	Diechuan Yang ¹ , Veerle van Eetveld ² Gao Chi ¹¹ Department of Landscape Architecture, Huazhong
	Agricultural University ² Ghent University

Thursday, 4 th July 2019	
10.30-12.40	Symposium 58 Urbanisation. Concepts, methods and spatially explicit indicators Room: U6- 13 Session Organisers Luis Inostroza ¹ , Steward Pickett ² ¹ Ruhr-University Bochum ² Cary Institute of Ecosystem Studies
10.30-10.45	Introduction to Symposium 58
10.45-11.00	T0435 The advance of the Anthropocene - Monitoring global urbanization processes from space Hannes Taubenböck ¹ , Christian Geiß ¹ , Michael Wurm ¹ ¹ Earth Observation Center (EOC), German Aerospace Center (DLR)
11.00-11.15	T0370 The higher, the cooler? Effects of building height on temperatures in residential areas of
	Beijing Weiqi Zhou ¹¹ State Key Laboratory of Urban and Regional Ecology, Research Center for Eco- Environmental Sciences, Chinese Academy of Sciences
11.15-11.30	T0531 Urban landscape metrics and heat vulnerability
	Zoe Hamstead ¹ , Elizabeth Cook ²¹ University at Buffalo ² The New School
11.30-11.45	T0146 A multi-methods approach to study health outcome effects of urban nature in the context of urban heat Nadja Kabisch ¹¹ Humboldt-Universität zu Berlin
11.45-12.00	T0028 Asian urbanism and compact-green development: Concepts and framework for a spatially explicit indicator for transit-oriented Asian metropolis Peilei Fan ¹¹ Michigan State University
12.00-12.15	T0186 Identifying and assessing indicators for quantifying urbanization gradients Marcela Suarez-Rubio ¹ , Renata Krenn ¹¹ University of Natural Resources and Life Sciences (BOKU)

12.15-12.20	T0673 Mapping and assessing urban geographical systems
	Tatiana Kharitonova ¹ , Ksenia Merekalova ¹ , Gulnara Shigabaeva ² , Dmitry Marinskikh ² ¹ Lomonosov
	Moscow State University ² Tyumen State University
12.20-12.25	T0567 Global patterns and 40-year trends in built-up areas within and around protected areas
	Bastian Bertzky ¹ , Begoña de la Fuente ¹ , Giacomo Delli ¹ , Andrea Mandrici ¹ , Grégoire Dubois ¹
	¹ European Commission, Joint Research Centre (JRC), Ispra, Italy
12.25-12.30	T_9004 Influence of socio-economic status on biodiversity patterns in an urban landscape
	Sarel Cilliers ¹ , Marié J. du Toit ¹ , Juaneé Cilliers ² ¹ School of Biological Sciences, Unit for
	Environmental Sciences and Management, North-West University ² School of Geo- and Spatial
	Sciences, Unit for Environmental Sciences and Management, North-West University
12.30-12.35	T0455 Functionality check of the ecological regional network (RERU) with respect to the
	fragmentation caused by urban pressure and infrastructural barriers in Umbria Region
	Lorena Fiorini ¹ , Alessandro Marucci ¹ ¹ University of L'Aquila
12.35-12.40	T0425 A multivariate approach for the classification of landscape typologies in a compact city
	Mahyar Masoudi ^{1,2} , Puay Yok Tan ¹ , Daniel Richards ^{3 1} National University of Singapore ² Campus for
	Research Excellence and Technological Enterprise, Singapore ³ Natural Capital Singapore, Singapore-
	ETH Centre (SEC), ETH Zurich
1	

Thursday, 4 th July 2019	
10.30-12.00	Symposium 16 Data Science in environmental research, planning and evaluation – for a scalable multi-source environmental monitoring network Room: U6-1A Session Organisers: Lausch Angela ¹¹ Department Computational Landscape Ecology, Helmholtz Centre for Environmental Research – UFZ
10.30-10.45	Introduction to Symposium 16
10.45-11.00	T_9012 Data Science in environmental research, planning and evaluation – for a scalable multi- source environmental monitoring network Lausch Angela ¹¹ Helmholtz Centre for Environmental Research - UFZ
11.00-11.15	T0225 Individual and Interactive Influences of Anthropogenic and Ecological Factors on Forest PM2.5 Concentrations at an Urban Scale Yin Ren ¹¹ Institute of Urban Environment, Chinese Academy of Sciences
11.15-11.30	T0655 Design and Implementation of an Integrated Platform for Forest Landscape Visualization Chen Wang ¹ , Alessandro Gimona ¹ , Yang Jiang ^{2 1} The James Hutton Institute, Aberdeen, UK, AB15 8QH ² School of Computing Science and Digital Media, Robert Gordon University, UK, AB10 7QB
11.30-11.45	T0812 Widening the perspective in landscape monitoring by integrating ground-based repeat photographs as a quantitative data source Ulrike Bayr ¹ , Oskar Puschmann ¹¹ Norwegian Institute of Bioeconomy Research (NIBIO)
11.45-12.00	T0940 Quantum Landscape: Understanding landscape heterogeneity as a response of thespectral variability observed by remote sensingMarcelo Miranda ¹ , Cynnamon Dobb ^{2 1} Pontificia Universidad Católica de Chile ² Universidad Mayorde Chile

Thursday, 4 th July 2019	
10.30-12.30	
	Symposium 05 The ecological role of sound in terrestrial and aquatic
	landscapes: theories, methods and application of ecoacoustics
	Room: U6-1B
	Session Organisers: Almo Farina ¹ , Susan Fuller ² , Sandra Muller ³ , Alice Eldridge, Gianni

	Pavan ⁴ , David Monacchi ⁵ ; Giusi Boscaino ⁶
	¹ Urbino University ² Science & Engineering Faculty, Queensland University of Technology ³
	Geobotany, Faculty of Biology, University of Freiburg, Freiburg, Germany ⁴ Pavia University CNR
	⁵ Conservatorio Rossini Pesaro, ⁶ Capo Granitola – Mazara del Vallo
10.30-10.35	Introduction to Symposium 05
10.35-10.40	T0104 An ecoacoustics approach to investigating the environmental complexity of landscapes
	Almo Farina ¹ , Paolo Salutari ^{2 1} Department of Pure and Applied Sciences, Urbino University
	² International Institute of Ecooacoustics
10.40-10.45	T0301 What does an eradication sound like? Monitoring the French Island landscape with
	acoustic monitoring preceding a feral cat eradication.
	Elizabeth Znidersic ¹ , Michael Towsey ² , Michael Johnston ³ , Anthony Truskinger ² , Paul Roe ^{2 1} Charles
	Sturt University ² Queensland University of Technology. Ecoacoustics Group ³ Invasive and Insular
	Research and Management
10.45-11.00	T0286 A changing chorus for peri-urban native forests: an ecoacustic examination of the effects
	of urbanisation on biodiversity
	Susan Fuller ¹¹ Science & Engineering Faculty, Queensland University of Technology
11.00-11.15	T0343 Modelling the Acoustic Complexity Index to analyze the avian dawn chorus: a
	phenological approach to identifying differences between vocalizing bird communities in
	managed temperate forest plots
	Taylor Shaw ¹ , Sandra Müller ¹¹ University of Freiburg
11.15-11.30	T0380 Acoustic diversity increases with forest patch size - a test of the theory of island
	biogeography in agricultural landscapes
	Sandra Müller ¹ , Daniel Güntert ¹ , Luca Thomas ¹ , Michael Scherer-Lorenzen ¹ ¹ Geobotany, Faculty of
	Biology, University of Freiburg, Freiburg, Germany
11.30-11.45	T0458 Acoustic metrics to characterize underwater acoustic diversity in the Southern Ocean
	Irene T. Roca ¹ , Ilse Van Opzeeland ^{2 1} Helmholtz Institute for Functional Marine Biodiversity at the
	University of Oldenburg (HIFMB) ² Alfred Wegener Institute for Polar and Marine Research (AWI)
11.45-12.00	T0654 Soundscapes for the assessment of diversity and functionality of marine ecosystems
	Nadia Pieretti ¹ , Roberto Danovaro ^{1 1} Polytechnic University of Marche, Department of Life and
	Environmental Sciences
12.00-12.15	T0656 Listening to biodiversity under extreme weather
	Mao-Ning Tuanmu ¹ , Tzu-Hao Lin ² , Joe Chun-Chia Huang ³ , Chia-Yun Lee ¹
	¹ Biodiversity Research Center, Academia Sinica ² Department of Marine Biodiversity Research,
	Japan Agency for Marine-Earth Science and Technology ³ School of Environmental Sciences and
	Natural Resources, Universiti Kebangsaan Malaysia
12.15-12.30	T0702 Loss of a winter wonderland? Soundscapes indexes demonstrate the effects noise
	pollution on winter populations and communities.
	John Quinn ¹ , Alexander Schindler ²¹ Furman University ² Clemson University

Thursday, 4 th July 2019	
10.30-12.30	Session Landscape Metrics Room: U6-1C
10.30-10.45	T0069 From empirical to theoretical descriptors of landscapes complexity Jakub Nowosad ¹ , Tomasz Stepinski ^{2 1} Institute of Geoecology and Geoinformation, Adam Mickiewicz University ² Space Informatics Lab, University of Cincinnati
10.45-11.00	T0726 Scale and scaling in space: Top 10 rules for landscape ecologists Jianguo Wu ¹¹ School of Life Sciences & School of Sustainability, Arizona State University
11.00-11.15	T0920 Land cover proportion and heterogeneity can help predict the accuracy of spatial pattern metrics after downscaling Peter Kedron ¹ , Amy Frazier ¹¹ Arizona State University

11.15-11.30	T0716 Promoting Landscape Performance Assessment: A Guideline on Performance Baseline
	Collection
	Yi Luo ¹ , Kanglin Chen ¹ , Jinxing Wei ² ¹ University of Florida ² Texas Tech University
11.30-11.45	T_4444 Connecting Ecosystem Functions to Landscape Structure at Right Scales: Beyond
	Correlation Analysis
	Jiquan Chen ¹ , Geoiffrey Henebry ¹ , Raffaele Lafortezza ² , Roy David ¹ , Peilei Fan ¹ , Giovanni Sanesi ²
	¹ Michigan State University ² University of Bari
11.45-12.00	T0388 Plot-level variability in phytosociological and structural characterization of tropical
	herbaceous vegetation in West Africa
	Thiburce Bokossa ¹ , Amadé Ouedraogo ² , Sylvanus Mensah ¹ , Romain Glèlè Kakaī ¹¹ Laboratoire de
	Biomathématiques et d'Estimations Forestières ² Département de Biologie et Physiologie
	Végétales, Université de Ouagadougou
12.15-12.30	T0927 How do ecological equivalence metrics incorporate landscape parameters in a
	biodiversity offset context?
	Clarice Borges Matos ¹ , Martine Maron ² , Jean Paul Metzger ¹ ¹ University of São Paulo – Ecology
	Department – Institute of Biosciences ² University of Queensland – Landscape Ecology &
	Conservation Group and School of Geography, Planning and Environmental Management

	Thursday, 4 th July 2019	
10.30-12.30	Symposium 04 Reconstructing past landscapes to simulate future sustainable scenarios through multidisciplinary approaches Room: U6-1D Session Organisers Rebecca Kariuki ¹ , Colin Courtney-Mustaphi ² , Claudia Capitani ³ ¹ School of Life Sciences and Bio-Engineering, Nelson Mandela African Institution of Science and Technology (NM-AIST), P.O BOX 447, Arusha, Tanzania ² Department of Archaeology and Ancient History, Uppsala University, Sweden ³ York Institute for Tropical Ecosystems, Environment Department, University of York	
10.30-10.45	Introduction to Symposium 04	
10.45-11.00	T0719 From biocultural to individual rural landscapes: case studies of historical characterisation in the Northern Apennines, Italy Rebekka Dossche ¹ , Pescini Valentina ¹ , Cevasco Roberta ² , Stagno Anna ^{1 1} University of Genoa ² University of Gastronomic Sciences	
11.00-11.15	T0166 Which future for the terraced landscape? From historical analyses to future scenarios simulation for the lvrea's Morainic Amphitheatre (Piedmont, Italy) Enrico Pomatto ¹ , Paola Gullino ¹ , Adriana Ghersi ² , Marco Devecchi ¹ , Federica Larcher ^{1 1} Department of Agricultural, Forest and Food Sciences, University of Turin ² Department of Architecture and Design, University of Genoa	
11.15-11.30	T0229 Reconstructing rural landscape: an integrated approach to analyse future scenarios and changes. The case study of Mongardino municipality (Italy) Fabrizio Aimar ¹ , Paola Gullino ² , Marco Devecchi ^{2 1} Interuniversity Department of Regional and Urban Studies and Planning, Polytechnic University of Turin, 39 Viale Pier Andrea Mattioli, 10125, Turin, Italy ² Department of Agricultural, Forest and Food Sciences, University of Turin, 2 Largo Paolo Braccini, 10095, Grugliasco (TO), Italy	
11.30-11.45	T0251 Loss of forest integrity in NW Amazonia: division of a basin Dolors Armenteras ¹ , Tania Marisol Gonzalez Delgado ¹ , Uriel Murcia ²¹ Universidad Nacional de Colombia ² Instituti Sinchi	
11.45-12.00	T_1009 Implementing landscape conservation approach in southern western ghats of India: achievements, issues and opportunities Aditi Bhardwaj ¹ , Anil Kumar Bhardwaj ² , Ruchi Badola ^{2 1} Tata Institute of Social Sciences ² Wildlife Institute of India	

12.00-12.15	T0088 How to approach reverse transfers of minor landmarks in mining and post-mining
	landscapes
	Tomáš Hájek ¹¹ member of The Economic and Social Council of Most Region and member of
	International Association of Landscape Archaelogy

	Thursday, 4 th July 2019
10.30-12.30	Symposium 66 The landscape approach - key to enhance sustainable land use in Europe and North- America as well? Room: U6-1E Session Organisers Bas Pedroli ¹ , Wenche Dramstad ² ¹ Wageningen University & Research (WUR) ² Norwegian Institute of Bioeconomy Research (NIBIO)
10.30-10.45	Introduction to Symposium 66
10.45-11.00	T0402 Moving from rhetoric to reality: Operationalising the landscape approach in practice Terence Sunderland ¹ , James Reed ^{2 1} University of British Columbia & Centre for International Forestry Research ² Centre for International Forestry Research
11.00-11.15	T_8922 Multiple aims - one landscape Wenche E. Dramstad ¹ , Svein Olav Krøgli ¹ , Misganu Debella-Gilo ^{1 1} Norwegian Institute of Bioeconomy Research (NIBIO)
11.15-11.30	T0589 40 years of environmental activism in the province of Girona, Catalonia – from case advocacy to regional planning, a story of success. Sergi Nuss ¹ , Mita Castañer Vivas ¹ , Joan Vicente Rufí ¹ , Josep Vila Subirós ¹ , Dani Boix Massafret ² , Laura Llorens Guasch ²¹ Geography Department - University of Girona ² Environmental Sciences Department - University of Girona
11.30-11.45	T0739 Wrapping it up? How does landscape approach work in marginal areas? Hannes Palang ¹ , Anu Printsmann ¹ , Raili Nugin ¹ , Kadri Kasemets ¹ , Tarmo Pikner ¹ , Tauri Tuvikene ¹ ¹ Center for Landscape and Culture, Tallinn University
11.45-12.00	T0403 Engaging multiple stakeholders in landscape approaches that reconcile climate, conservation and development objectives James Reed ¹ , Terry Sunderland ^{2 1} Center for International Forestry Research ² University of British Columbia
12.00-12.15	T0779 From integrated landscape approach to new European commons - about stakeholders, participatory processes and social learning Theo van der Sluis ¹ , Bas Pedroli ^{2 1} Wageningen Environmental Research
12.15-12.30	T0130 Landscape approaches for implementing green infrastructure in local planning practice: a review Martina van Lierop ¹ , Stephan Pauleit ^{1 1} Technical University of Munich, School of Life Sciences Weihenstephan, Strategic Landscape Planning and Management

Thursday, 4 th July 2019	
10.30-12.45	
	Session Urban Planning
	Room: U6-1F
10.30-10.45	T0452 Evaluating environmental and ecological landscape characteristics relevant to urban resilience across gradients of land-sharing-sparing and urbanity Matthew Dennis ¹ , Philip James ² ¹ University of Manchester ² University of Salford
10.45-11.00	T0754 The combination of a Green and Open Space Factor with a microclimate simulation model as a steering tool to support green and climate-sensitive urban planning

	Florian Reinwald ¹ , Zita Ring ¹ , Florian Kraus ² , Bernhard Scharf ² , Doris Damyanovic ²¹ University of
	Natural Resources and Life Sciences, Vienna ² Green4Cities GmbH
11.00-11.15	T0066 Strong contribution of rapid urbanization and urban agglomeration development to
	regional thermal environment dynamics and evolution
	Zhaow Yu ¹ , Yawen Yao ¹ , Henrik Vejre ^{1 1} University of Copenhagen
11.15-11.30	T0415 Conformance and Performance Implementation Evaluation of Green Space Planning
	Based on Landscape Ecological Effects in Beijing Metropolitan Area
	Wei Fu ^{1 1} Beijing University of Civil Engineering and Architecture
11.30-11.45	T0426 Climate Justicescape: Integrating green infrastructure in Social-Ecological-Technological
	vulnerability assessment for identifying climate justice patterns in USA
	Chingwen Cheng ¹ ¹ Arizona State University
11.45-12.00	T0182 Exploring Planning Strategy of Urban Agriculture Based on Informal Sector in China
	Luoman Zhao ^{1,2 1} RWTH Aachen University ² Institute of Landscape Architecture
12.00-12.15	T0311 Efficiency and impacts of land use (governance) in the urban-rural nexus
	Markus Meyer ¹ , Andrea Früh-Müller ^{1 1} Research Group on Agricultural and Regional Development
	Triesdorf
12.15-12.30	T0349 Assessment of the management effectiveness of Dinadiawan River protected landscape
	in Aurora province, Philippines
	Diomedes Racelis ¹ , Elenita Racelis ² , Mayo Grace Caoili-Amit ³ ¹ IRNR, College of Forestry and
	Natural Resources, University of the Philippines Los Banos ² TREES, College of Forestry and Natural
	Resources, University of the Philippines Los Banos ³ College of Public Affairs and Development,
	University of the Philippines Los Banos
12.30-12.45	T0304 How landscape heterogeneity influences the ecosystem services provision of urban green
	spaces?
	Yujing Xie ^{1 1} Fudan University

	Thursday, 4 th July 2019
14.00-15.30	Symposium 63 How is landscape ecology shaped by research policies? Room: Aula Magna Symposium organizers: Werner Rolf ¹ , Isabel Loupa-Ramos ² , Jonathan Porter ³ , Veerle Van Eetvelde ⁴ , Wenche Dramstad ⁵ ¹ Technical University of Munich, ² Technical University of Lisbon, ³ Countryscape, ⁴ University of Ghent, ⁵ Norwegian Institute of Bioeconomy research - NIBIO
14.00-14.30	Introduction of Session and presentation of survey results Werner Rolf
14.30-15.15	Moderated Discussion Moderator: Jonathan Porter
15.15-15.30	Conclusions and Lookout

Thursday, 4 th July 2019	
14.00-15.30	
	Symposium 69 Satellite and UAV (Drone) systems for
	assessing and monitoring of ecological landscapes of Africa
	Room: U6-02
	Session Organisers: Moses Azong ¹ , Henry Bulley ² , Jane Bemigisha ³ , Yazidhi Bamutaze ⁴ ,
	Aniko Polo-Akpisso ⁵
	¹ Council for Scientific and Industrial Research ² BMCC, City University of New York ³ ESIPPS
	International Ltd. ⁴ Makerere University, College of Agricultural and Environmental

	Sciences ⁵ Laboratory of Botany and Plant Ecology Faculty of Sciences, University of Lomé
14.00-14.15	Introduction to Symposium 69
14.15-14.30	T0620 Modelling land use/cover transitions and vegetation dynamics in the fragile Rwizi
	catchment, Lake Victoria Basin
	Yazidhi Bamutaze ¹ , Philip Massa ² , Anthony Egeru ² ¹ Department of Geography, Geo-Informatics
	and Climatic Sciences ² Makerere University
14.30-14.45	T0794 Multi - season biomass estimation as an indicator of rangeland quantity using MODIS
	imagery
	Abel Ramoelo ¹ , Moses Cho ² South African National Parks
14.45-15.00	T0798 Setting up unmanned aerial system (UAS) or drone services for agriculture in Uganda
	Jane Bemigisha ¹ , John Begumana ¹ , Eunice Mahoro Duli ¹ , Kennedy Adriko ¹ , Janice Nakamya ¹ ,
	Dorothy Nanyonjo ¹¹ ESIPPS International Ltd
15.00-15.15	T0956 Digital Image Classification with Machine Learning: Application to Unmanned Aerial
	Vehicles (UAVs)
	Abdelaziz Lawani ¹ , Alain Abi-Kaberou ^{2 1} Eastern Kentucky University, Department of Agriculture ² Global Partners
45 45 45 30	P0036 Application of NDVI and aerial imaging for land use classification and plant disease
15.15-15.20	
	diagnosis Yen-Cheng Chiang ¹¹ Department of Landscape Architecture, National Chiayi University
15.20-15.25	T0196 Geospatial analysis of vegetative drought impacts on southern African biomes (1998-
15.20-15.25	2017)
	Farai Maxwell Marumbwa ¹ , Moses Azong Cho ² , Paxie Chirwa ^{3 1} University of Zimbabwe,
	Department of Geography and Environmental Science, ² Natural Resources and Environment Unit,
	The Council for Scientific and Industrial Research (CSIR), ³ Forest Science Postgraduate Programme,
	Department of Plant and Soil Sciences, University of Pretoria, Pretoria
15.25-15.30	T0587 Characterising Spatial and Temporal Heterogeneity of Vulnerable Miombo Woodlands of
-0.20 -0.00	the Copperbelt Province of Zambia using Remote Sensing and Landscape Metrics
	Mwelwa Mwape Malunga ¹ , Moses Cho ² , Paxie Chirwa ³ , Adedayo Yerokun ⁴
	¹ University of Pretoria ² Natural Resources and Environment Unit. The Council for Scientific and
	Industrial Research (CSIR) ³ Postgraduate Forest Programme, University of Pretoria ⁴ Zambia Open
	University

Thursday, 4 th July 2019	
14.00-15.30	
	Symposium 42 - Landscape monitoring: best practices
	and new developments for an integrated assessment of landscape change Room: U6-03
	Symposium organizers: Flurina Wartmann ¹ , Felix Kienast ¹ , Marcel Hunziker ¹
	¹ Federal Research Institute for Forest, Snow and Landscape (WSL)
14.00-14.15	T0781 Identification of landscape character for urban waterfront landscape based on HLC and
	LCA: A case of urban waterfront area, Wuhan
	Tongxi Gao ¹ , Chi Gao ¹ Huazhong Agricultural University
14.15-14.30	T0358 Extracting perceived landscape properties from texts for Landscape Character
	Assessment
	Olga Koblet ¹ , Ross S. Purves ¹¹ University of Zurich
14.30-14.45	T0352 Exploring sensitivity of perceived elements in landscape to change through user-
	generated content
	Ross Purves ¹ , Manuel Bär ¹¹ Department of Geography, University of Zurich
14.45-15.00	T0285 Physical and social aspects of forest preference and recreation – approaches to a
	comprehensive monitoring
	Marcel Hunziker ¹ , Christoph Fischer ¹ , Tessa Hegetschweiler ¹ ¹ Swiss Federal Inst. for Forest, Snowe
	and Landscape Research, WSL

15.00-15.15	T0930 The landscape services of urban spontaneous forests in Padova (north-eastern Italy) Vito Emanuele Cambria ¹ , Thomas Campagnaro ¹ , Marco Perfetti ¹ , Simone Iacopino ¹ , Tommaso Sitzia ¹ ¹ Department Land, Environment, Agriculture and Forestry - University of Padua
15.15-15.30	T0109 Landscape Ecology Time Analysis of Wetland in Pesnica Valley, Northeastern Slovenia Iztok Erjavec ¹¹ NGO

Thursday, 4 th July 2019	
14.00-15.30	
	Symposium 72 Theoretical and practical challenges
	for planning landscape restoration
	Room: Aula Martini (U6-04)
	Session Organisers: Cristian Echeverria ¹
	¹ Universidad de Concepción
14.00-14.15	Introduction to Symposium 72
14.15-14.30	T0252 Understanding ecological restoration effectiveness in southwestern China
	Sijing Qiu ¹ , Jian Peng ^{1 1} College of Urban and Environmental Sciences, Peking University
14.30-14.45	T0640 Restoring riparian forests according to existing regulations could greatly improve habitat
	connectivity for forest fauna in Chile
	Isabel M Rojas ¹ , Anna M Pidegon ¹ , Volker C Radeloff ¹ ¹ SILVIS Lab, Department of Forest and
	Wildlife Ecology, University of Wisconsin-Madison, USA
14.45-15.00	T0772 Theoretical approaches and practical challenges for landscape restoration planning from
	the landscape sustainability science.
	Cristian Echeverria ¹ , Rodrigo Fuentes ¹ , Francisco De la Barrera ¹ , Mauricio Aguayo ¹¹ Universidad de
	Concepcion
15.00-15.15	T0865 Guidelines for defining the decision space for landscape-scale ecosystem restoration
	Cara R. Nelson ^{1,2} ¹ Department of Ecosystem and Conservation Sciences, University of Montana
	² IUCN Commission on Ecosystem Management, Ecosystem Restoration Thematic Group

Thursday, 4 th July 2019	
14.00-15.30	
	Symposium 18 Temporal dynamics in landscape science:
	New applications and opportunities in social-ecological systems
	Room: U6-05
	Session Organisers: Alexander Killion ¹ , Mario Torralba ² , Patrick Behrer ³ , Jessica Gilbert ⁴ , Adam Dixon ⁵
	¹ The National Socio-Environmental Synthesis Center ² University of Kassel ³ Harvard University
	⁴ Texas A&M University ⁵ University of Maryland Baltimore County
14.00-14.15	T0828 Pines stand still, vines move: Century-scale dynamics of a mountainous mediterranean
	landscape
	Vassilis Detsis ¹ , Antonis Hadjikyriacou ² , Vagelis Papadias ³ , Christos Chalkias ^{3 1} Harokopio University,
	Department of Home Economics & Ecology ² Boğaziçi University, History Department ³ Harokopio
	University, Geography Department
14.15-14.30	T0091 Transformation of land use in an agricultural landscape on landscape structure and soil
	based ecosystem services over the last 250 years
	Mike Baude ¹ , Burghard C. Meyer ¹¹ Department of Physical Geography and Geoecology, Institute of
	Geography University of Leipzig
14.30-14.45	T0934 Integrating different time scales in the analysis and cartography of cultural landscape
	units in the mountain systems of Northwestern Portugal: Arga Hill as a case-study.
	Andreia Pereira ¹ , Lúcio Cunha ^{1 1} Departamento de Geografia e Turismo, Faculdade de Letras da
	Universidade de Coimbra; Centro de Estudos em Geografia e Ordenamento do Território

14.45-15.00	T0241 Change in aesthetic value of landscapes over the last 150 years Uta Schirpke ¹ , Andreas Altzinger ¹ , Georg Leitinger ² , Erich Tasser ¹¹ Institute for Alpine Environment, Eurac Research ² Department of Ecology, University of Innsbruck
15.00-15.15	T0547 Conceptual approach for analyzing the landscape dynamics in agricultural areas Ilia Tamburadzhiev ¹ , Kamen Nam ¹¹ Sofia university "St. Kliment Ohridski", Faculty of Geology and Geography, Department of Landscape sciences and Environmental Protection
15.15-15.30	T_9005 Social and ecological factors and consequences of the rural settlement pattern transformation in North-West Russia on the turn of the Middle Ages and New time Olga Trapeznikova ¹ , Alexey Frovov ²¹ Sergeev Institute of Environmental Geoscience ² The Institute of World History of RAS

Thursday, 4 th July 2019	
14.00-15.30	Symposium 74 Biocultural Landscapes During the Anthropocene Room: U6-06 Session Organisers: Inocencio Jr. Buot ¹ , Regan Leonardus Kaswanto ² ¹ University of the Philippines Los Baños ² Bogor Agricultural University
14.00-14.15	T0086 Creating a Network Model of System Component Connectivity to Visualize Agroecosystem Interactions in Ecologically Designed Permaculture Landscapes in the Philippines Jabez Joshua Flores ¹ , Ara Kathleen Bagunu ² ¹ School of Environmental Science and Management, University of the Philippines Los Banos ² Permaculture Research PH
14.15-14.30	T0174 Malevolence or Benevolence: The Nocturnal Urban Forest in the 21st Century, The Case of Seoul Forest and North Seoul Dream Forest, Seoul, South Korea Charl Justine Darapisa ¹¹ Seoul National University
14.30-14.45	T0580 Re(Connecting) with the Ifugao Rice Terraces as a Biocultural Landscape through a Youth Capacity Building and Exchange Program: A Conservation and Sustainable Development Approach Joane Serrano ¹ , Marissa Bulong ² ¹ UP Open University ² Ifugao State University
14.45-15.00	T0728 Striving for a Balance Between Sprawl and Bio-cultural Landscapes: The Case of the Ifugao Rice Terraces in the Philippines Consuelo Habito ¹ , Rosalyn Sontillanosa ^{2 1} Faculty of Management and Development Studies, University of the Philippines Open University ² National Mapping Resource Information
15.00-15.05	T0127 Recommendations for Sustainable Cultivation of Organic Rice Farming in Malang East Java Indonesia Amin Setyo Leksono ¹ , Zainal Abidin ¹ , Jati Batoro ¹ , Aminudin Afandhi ² , Anisa Zairina ³ ¹ Departments of Biology, Faculty of Mathematics and Natural Sciences, Universitas Brawijaya, Indonesia ² Faculty of Agriculture, Universitas Brawijaya, Indonesia ³ Forestry Study Program, Faculty of Forestry, Malang Institute of Agriculture, Indonesia
15.05-15.10	T0303 Malay Community Perspective towards the Conservation of the Traditional Houses Landscape in Langkawi Azman A Rahman ¹ , Siti Asmaa Hasshim ¹ , Abd Manan Samad ¹¹ Universiti Teknologi MARA
15.10-15.15	T0774 Impacts of Oil Palm Plantation to the People of Barangay Sagpangan, Aborlan, Palawan, Philippines Lita Sopsop ¹ , Mylene Martinez ² ¹ Western Philippines University

Thursday, 4 th July 2019	
14.00-15.30	
	Symposium 03 Integrating food systems into landscape research
	Room: U6-07
	Session Organisers: Maria Garcia-Martin ¹ , Tobias Plieninger ¹ , Mario Torralba ¹

	¹ Universities of Göttingen and Kassel
14.00-14.15	Introduction to Symposium 03
14.15-14.30	T0236 Towards a framework to connect food value chains to landscape sustainability. An
	example from the Mediterranean.
	María García-Martín ¹ , Tobias Plieninger ¹ , Mario Torralba ² , Cristina Quintas-Soriano ^{2 1} Georg-
	August-Universität Göttingen ² University of Kassel
14.30-14.45	T0787 Potential contributions of food systems to sustainable landscape development
	Iris Bohnet ¹ , Kristina Janeckova ¹ , Ruth Beilin ² , Petr Sklenicka ¹¹ Czech University of Life Sciences
	Prague ² University of Melbourne
14.45-15.00	T0059 Fostering biocultural diversity in landscapes through place-based food networks: a
	"solution scan" of European and Japanese models
	Tobias Plieninger ¹¹ University of Göttingen & University of Kassel
15.00-15.15	T0840 Effects of land systems dynamics on local food systems: insights from seven
	Mediterranean local case-studies
	Esther Sanz Sanz ^{1 1} INRA UR Ecodéveloppement
15.15-15.20	T0607 Local and landscape drivers of biodiversity and ecosystem service trade-offs in
	urban agricultural landscapes
	Monika Egerer ¹ , Shalene Jha ² , Stacy Philpott ¹¹ University of California, Santa Cruz
	² University of Texas at Austin

Thursday, 4 th July 2019	
14.00-15.30	Symposium 12 Landscape resilience and ecological governance in Anthropocene Room: U6-08 Session Organisers: Yangfan Li ¹ , Yi Li ¹ ¹ Xiamen University
14.00-14.15	Introduction to Symposium 12
14.15-14.30	T0776 Landscape resilience and ecological governance in Anthropocene Yangfan Li ¹ , Yi Li ¹¹ College of the Environment and Ecology, Xiamen University
14.30-14.45	T0113 Tree species functional traits and forest network topology to characterize landscape resilience to natural disturbances Núria Aquilué ¹ , Élise Filotas ² , Dylan Craven ³ , Marie-Josée Fortin ⁴ , Christian Messier ¹ ¹ Centre for Forest Research (CFR), Université du Québec à Montréal ² Département Science et Technologie, TÉLUQ, Université du Québec, Biodiversity, Macroecology & Biogeography, Faculty of Forest Sciences and Forest Ecology, University of Göttingen, ⁴ Department of Ecology & Evolutionary Biology, University of Toronto
14.45-15.00	T0287 Effects of China's Payment for Ecosystem Services Programs and Agricultural Subsidies on Cropland Use Conghe Song ¹ , Qi Zhang ² , Ying Wang ^{3 1} University of North Carolina at Chapel Hill ² Boston University ³ China University of Geosciences Wuhan
15.00-15.15	T0317 Landscape stability analysis based on the mathematical morphology of landscape (a case study of lacustrine thermokarst plains with fluvial erosion within the Cryolithozone) Alexey Victorov ¹ , Olga Trapeznikova ¹ , Timofey Orlov ¹¹ Sergeev Institute of Environmental Geoscience of RAS
15.15-15.20	T0246 Optimizing the spatial arrangement of trees in residential neighborhoods for bettercooling effectsZhifeng Wu ¹ , Liding Chen ^{2 1} Institute of Urban Environment, Chinese Academy of Sciences ² ResearchCenter for Eco-Environmental Sciences, Chinese Academy of Sciences

Thursday, 4 th July 2019	
14.00-15.30	Symposium 60 Implementing the Green Infrastructure Approach in Central Europe and beyond Room: U6-09 Session Organisers: Marco Neubert ¹ , Thomas Wrbka ² , Hana Skokanova ³ , Henriette John ¹ ¹ Leibniz Institute of Ecological Urban and Regional Development ² University Vienna – Division for Conservation Biology, Vegetation and Landscape Ecology ³ Silva Tarouca Research Institute for Landscape and Ornamental Gardening, Department of Landscape Ecology
14.00-14.15	Introduction to Symposium 60
14.15-14.30	T0789 The knowledge about the term Green Infrastructure in the public and general needs for a Green Infrastructure assessment Henriette John ¹ , Marco Neubert ^{1 1} Leibniz Institute of Ecological Urban and Regional Development
14.30-14.45	T_0998 Methodological geospatial guidance to support strategic deployment of Green Infrastructure Christine Estreguil ¹ , Gorm Dige ² , Stefan Kleeschulte ³ , Hugo Carrao ³ , Julie Raynal ⁴ , Anne Teller ⁴¹ European Commission, Joint Research Centre (JRC) ² European Environment Agency ³ European Topic Center on Urban, Land and Soil systems, Space4environment ⁴ European Commission, DG-Environment
14.45-15.00	T0788 Transnational Mapping of Green Infrastructure in Central Europe Neubert Marco ¹ , John Henriette ¹¹ Leibniz Institute of Ecological Urban and Regional Development
15.00-15.15	T_1014 A Federal Green Infrastructure Concept for Germany Mayer Florian ^{1 1} Bundesamt für Naturschutz (Federal Agency for Nature Conservation)
15.15-15.20	T0184 Territorial system of ecological stability as a regional example for Green Infrastructure planning in the Czech Republic Hana Skokanova ¹ , Tomáš Slach ¹¹ Silva Tarouca Research Institute

Thursday, 4 th July 2019	
14.00-15.30	
	Symposium 64 Deciphering environmental gradients in landscapes
	for a better understanding of biodiversity dynamics
	Room: U6-10
	Session Organisers: Jacques Baudry ¹ , Angela Lausch ² , Paola Mairota ³
	¹ National Institute for Agonomic Research (INRA) ² Helmholtz Centre for Environmental
	Research - UFZ UFZ ³ University of Bari "Aldo Moro"
14.00-14.15	Introduction to Symposium 64
14.15-14.30	T0707 Satellite remote sensing of ecosystem functions for the assessment of ecosystems
	conservation status
	Paola Mairota ¹ , Domingo Alcaraz-Segura ² , Sofia Lino-Vaz ³ , Francisco Javier Cabello-Pinar ⁴
	¹ University of Bari "Aldo Moro" ² University of Granada ³ University of Porto and University of
	Granada ⁴ University of Almeria
14.30-14.45	T0466 Assessing the wheat and rapeseed vegetation structure in space and time from local to
	landscape scale using Sentinel-1 and 2 time series and their use in ecology
	Mercier Audrey ¹ , Laurence Hubert-Moy ¹ , Julie Betbeder ² , Joan Van-Baaren ³ , Vincent Leroux ⁴ ,
	Jacques Baudry ^{5 1} LETG Rennes UMR 6554 LETG; Université Rennes 2 ² CIRAD, Forest ecosystems
	goods and services ³ UMR 6553 ECOBIO, Université de Rennes 1 ⁴ Unité Ecologie et Dynamiques des
	Systèmes Anthropisés; ⁵INRA , UMR BAGAP
14.45-15.00	T0889 Two statistical approaches to infer multiscale effects of Landscape : Modelling effects of
	landscape variables using buffers or spatial influence functions

	Florence Carpentier ¹ , Martin Olivier ^{1 1} INRA
15.00-15.15	T0237 From threshold-based methods to functional windows to characterize relations between
	landscape variables and biological responses
	Benjamin Bergerot ¹ , Hugues Boussard ²¹ UMR CNRS 6553 ECOBIO ² UMR INRA BAGAP
15.15-15.20	T0372 The response of biodiversity of urban ecological corridor to urbanization in Beijing
	Mengyuan Zhang ¹ , Shuxin Fan ¹ , Peiyao Hao ¹ , Li Dong ^{1 1} College of Landscape Architecture, Beijing
	Forestry University

	Thursday, 4 th July 2019
14.00-15.30	Symposium 46 Landscape trajectories during the long Anthropocene: dialogues between ecology and archaeology Room: U6-12 Session Organisers: Giuseppe Bazan ¹ , Angelo Castrorao Barba ¹ ¹ Università di Palermo
14.00-14.15	P0121 Effects of colonisation on an Indigenous landscape in southeastern Australia Aedeen Cremin ¹ , Peter Bindon ^{2 1} Australasian Society for Historical Archaeology ² Australian Ethnographic Institute
14.15-14.30	T0103 Distinct phases of natural landscape dynamics and intensifying human activity in the central Kenya Rift Valley during the past 1300 yearsGeert Van der Plas ¹ , Gijs De Cort ² , Nik Petek ³ , Daniele Colombaroli ⁴ , Paul Lane ³ , Dirk Verschuren ¹ ¹ Limnology Unit, Department of Biology, Ghent University ² Department of Earth Sciences, Royal Museum for Central Africa ³ Department of Archaeology and Ancient History, Uppsala Universitet ⁴ Centre for Quaternary Research, Department of Geography, Royal Holloway University of London
14.30-14.45	P0129 The use of LiDAR in reconstructing lost landscapes of abandoned Ruthenian and German villages in southern Poland Andrzej Affek ¹ , Agnieszka Latocha ² , Jacek Wolski ¹ , Maria Zachwatowicz ³ , Małgorzata Wieczorek ² ¹ Institute of Geography and Spatial Organization Polish Academy of Sciences ² Faculty of Earth Sciences and Environmental Management, University of Wrocław ³ Faculty of Biology, University of Warsaw
14.45-15.00	T0615 The Archaeological-Natural Resilience in the Proto-urban Megalith site of Pietra Tara.Monte Gallo PalermoFrancesca Mercadante ¹ , Gianluigi Pirrera ² ¹ GeoArchPA ² AIPIN (Associazione Italiana per l'ingegneria Naturalistica)
15.00-15.15	P0167 Ancient Soil bioengineering and floristic resilience for archeonaturalistic restoration in Sicily Gianluigi Pirrera ¹ , Vera Greco ^{2 1} Biocity Engineering Srl ² Parco archeologico di Naxos Taormina
15.15-15.20	P0133 Lithic and megalithic itineraries in the Sicilian naturalistic archaeological landscape Francesca Mercadante ¹ , Vera Greco ² , Gianluigi Pirrera ³ ¹ GeoArchPA ² Regione Siciiana ³ AIPIN (Associazione Italiana per l'ingegneria Naturalistica)

Thursday, 4 th July 2019	
14.00-15.30	
	Symposium 01 Disappearing snow and altered ecosystems:
	Observations, experiments, and outcomes
	Room: U6-1A
	Session Organisers: Brian Buma ¹
	¹ University of Colorado

14.00-14.15	Introduction to Symposium 01
14.15-14.30	T0050 Warmer winters and a disappearing subnivium Kimberly L. Thompson ¹ , Warren P. Porter ¹ , Benjamin Zuckerberg ¹ , Jonathan N. Pauli ¹¹ University of
	Wisconsin – Madison
14.30-14.45	T0782 The potential for biodiversity loss at landscape scale due to declining snow cover
	Pekka Niittynen ¹ , Risto Heikkinen ² , Miska Luoto ^{1 1} University of Helsinki ² Finnish Environment Institute
14.45-15.00	T0496 Winter climate change, snow depth, and prescribed fire affect prairie plant extinction and
	growth
	Jonathan Henn ¹ , Laura Ladwig ¹ , Ellen Damschen ¹ ¹ University of Wisconsin-Madison, Department of
	Integrative Biology
15.00-15.15	T0169 Differential responses of forest understory and overstory plants to advancing snowmelt:
	a test by stand-scale manipulation
	Makoto Kobayashi ¹¹ Hokkaido University
15.15-15.20	T0549 Experimentally Simulating Warming and Snow Loss in a Mountain Meadow Ecosystem
	Jill Sherwood ¹ , Diane Debinski ² , Petrutza Caragea ³ , Matthew Germino ^{4 1} Map and Geospatial Hub,
	Arizona State University ² Department of Ecology, Montana State University ³ Department of
	Statistics, Iowa State University ⁴ Forest and Rangeland Ecosystem Science Center, United States
	Geological Survey

Thursday, 4 th July 2019	
14.00-14.30	
	Symposium 05 The ecological role of sound in terrestrial and aquatic landscapes: theories, methods and application of ecoacoustics
	Room: U6-1B Session Organisers: Almo Farina ¹ , Susan Fuller ² , Sandra Muller ³ , Alice Eldridge, Gianni Pavan ⁴ , David Monacchi ⁵ ; Giusi Boscaino ⁶ ¹ Urbino University ² Science & Engineering Faculty, Queensland University of Technology ³ Geobotany, Faculty of Biology, University of Freiburg, Freiburg, Germany ⁴ Pavia University CNR ⁵ Conservatorio Rossini Pesaro, ⁶ Capo Granitola – Mazara del Vallo
14.00-14.15	T0923 Optimization of temporal sampling regimes for temperate forest and grassland preserves Jonathan Eiseman ¹ , Maarten Vonhof ¹ , Sharon Gill ¹ ¹ Department of Biological Sciences, Western Michigan University
14.15-14.30	T0608 First assessment of the soundscape of the Integral Nature Reserve "Sasso Fratino" in the Central Apennine, Italy Roberta Righini ¹ , Gianni Pavan ^{1 1} Univeristy of Pavia, Department of Earth and Environmental Sciences, Center for Bioacoustics and Environmental Research

Thursday, 4 th July 2019	
14.00-15.30	
	Symposium 52 Urban Sprawl:
	From Measurement to Management
	Room: U6-1D
	Session Organisers: Jochen A. G. Jaeger ¹
	¹ Concordia University Montreal, Dept. of Geography, Planning and Environment
14.00-14.15	Introduction to Symposium 52

14.15-14.30	T 0967 Urban sprawl on the rise: Global trends 1990–2014
	Behnisch Martin ¹ , Krueger Tobias ¹ , Jaeger Jochen A. G. ²
	¹ Leibniz Institute of Ecological Urban and Regional Development (IOER)
	² Concordia University Montreal, Dept. of Geography, Planning and Environment
14.30-14.45	T0928 Measuring the total impact of soil consumption
	Maddalena Gioia Gibelli ¹ , Viola Dosi ¹ , Roberto La Greca ¹ , Riccardo Santolini ² ¹ Studio architetto
	Gibelli²Università degli Studi di Urbino, Campus Scientifico E. Mattei, Urbino (PU), Italy
14.45-15.00	T0203 Mapping urban area in China using Landsat and nighttime light on Google earth engine
	Platform: A multi-scale comparative perspective
	Yina Hu ¹ , Jian Peng ¹¹ Peking University
15.00-15.15	T0135 Leading the way toward respecting limitations on a finite planet: Proposing quantitative
	targets and limits to urban sprawl
	Jochen Jaeger ¹ , Christian Schwick ² ¹ Concordia University Montreal, Dept. of Geography, Planning
	and Environment ² Die Geographen Schwick und Spichtig
15.15-15.20	T0434 Urban Sprawl Metrics help to identify ecological impacts: Implementation and
	Application of New Neigbourhood Metrics to assess Habitat Network Structure and Connectivity
	Hans-Georg Schwarz-v.Raumer ¹ ¹ Univerity of Stuttgart, Institute of Landscape Planning and
	Ecology

	Thursday, 4 th July 2019	
14.00-15.30	Symposium 51 Modeling the structure and functioning of forest landscapes under changing climate and disturbance regimes Room: U6-1F Session Organisers: Giorgio Vacchiano ¹ , Heike Lischke ² , Paola Mairota ³ , Rupert Seidl ⁴ ¹ Università di Milano ² Swiss Federal Institute WSL ³ Università di Bari ⁴ University of Natural Resources and Life Sciences (BOKU)	
14.00-14.15	Introduction to Symposium 51	
14.15-14.30	P0053 Effective allocation design of riparian buffer strips in plantation forest landscapes for controlling sediment discharge from logged forests in southern JapanSatoshi Ito ¹ , Takuro Mizokuchi ¹ , Kiwamu Yamagishi ¹ , Yasushi Mitsuda ¹ , Ryoko Hirata ¹ University of MiyazakiT_8897 Retrospective prediction of forest damage caused by storm 'Vaia': a comparison of three	
14.30-14.43	approaches to estimating the distribution of wind damage Tom Locatelli ¹ , Duncan Heathfield ² , Giorgio Vacchiano ³ , Barry Gardiner ⁴ , Donato Morresi ⁵ , Matteo Garbarino ^{5 1} Forest Research ² World In A Box ³ Università degli Studi di Milano, DISAA ⁴ EFI Planted Forests Facility ⁵ Università degli Studi di Torino, DISAFA	
14.45-15.00	T0120 From mycelia to mammoths - simulating biotic disturbance agents in a changing world Juha Honkaniemi ¹ , Werner Rammer ¹ , Rupert Seidl ¹¹ University of Natural Resources and Life Sciences, Institute of Silviculture, Vienna, Austria	
15.00-15.15	T0437 The scaling of resilience: projecting regeneration failure under future climate and fire regimes for Greater Yellowstone Werner Rammer ¹ , Zak Ratajczak ² , Leroy Westerling ³ , Monica G. Turner ² , Rupert Seidl ¹¹ Insitute of Silviculture, University of Natural Resources and Life Sciences, Vienna ² Department of Integrative Biology, University of Wisconsin ³ Sierra Nevada Research Institute, University of California	

	Thursday, 4 th July 2019
16.00-16.30	Symposium 63 How is landscape ecology shaped by research policies?

	Room: Aula Magna Symposium organizers: Werner Rolf ¹ , Isabel Loupa-Ramos ² , Jonathan Porter ³ , Veerle Van Eetvelde ⁴ , Wenche Dramstad ⁵ ¹ Technical University of Munich, ² Technical University of Lisbon, ³ Countryscape, ⁴ University of Ghent, ⁵ Norwegian Institute of Bioeconomy research - NIBIO
15.30-15.45	Reflection
15.45-16.00	Summing up

	Thursday, 4 th July 2019	
16.00-17.00	Symposium 42 Landscape monitoring: best practices and new developments for an integrated assessment of landscape change Room: U6-03 Symposium organizers: Flurina Wartmann ¹ , Felix Kienast ¹ , Marcel Hunziker ¹ ¹ Federal Research Institute for Forest, Snow and Landscape (WSL)	
16.00-16.15	T0703 Drivers of change in a coastal landscape: Case of The Yali wetlands, Central Chile. Vannia Ruiz ¹ , Francisco De la Barrera ² , Carolina Martínez ¹¹ Pontificia Universidad Católica de Chile ² Universidad de Concepción	
16.15-17.00	Discussion	

Thursday, 4 th July 2019	
16.00-16.30	
	Symposium 18 Temporal dynamics in landscape science:
	New applications and opportunities in social-ecological systems
	Room: U6-05
	Symposium organizers: Alexander Killion ¹ , Mario Torralba ² , Patrick Behrer ³ , Jessica Gilbert ⁴ , Adam Dixon ⁵
	¹ The National Socio-Environmental Synthesis Center ² University of Kassel ³ Harvard University ⁴ Texas A&M University ⁵ University of Maryland Baltimore County
16.00-16.15	T0164 Combining paleoecological knowledge and trait-based ecology for the
	sustainable management of agroecosystems
	Annegreet Veeken ¹ , Suzanne McGowan ¹ , Franziska Schrodt ¹ , Maria João Ferreira Dos
	Santos ²¹ University of Nottingham ² University of Zurich
16.15-16.30	T0250 Designign Soil in the Antropocene era - Territorial upgrade through the reinterpretation
	of "soil consumption" in the framework of landscape resilience
	Vittoria Mencarini ¹ , Luca Emanueli ² , Gianni Lobosco ²¹ Università degli studi di Ferrara, ² Università
	degli studi di Ferrara - Departement of Architecture - Sealine departmental research center

Thursday, 4 th July 2019	
16.00-17.30	

	Symposium 31 Biocultural Seascapes of the Anthropocene Room: U6-06 Session Organisers: Gloria Pungetti ¹ , Sun-Kee Hong ² ¹ University of Sassari and University of Cambridge ² Mokpo National University
16.00-16.15	Introduction to Symposium 31
16.15-16.30	T0902 Anthropogenic seascapes
	Gloria Pungetti ¹¹ Universities of Sassari and Cambridge
16.30-16.45	T0296 Island Biocultural Diversity - past, present and future
	Sun-Kee Hong ¹¹ Mokpo National University
16.45-17.00	T0183 Marine and coastal cultural ecosystem services: Current status and future prospect in
	Japan
	Misako Matsuba ¹¹ Japan Agency for Marine-Earth Science and Technology
17.00-17.15	T0506 Sustainable biocultural diversity in Southwestern seascape of the Republic of Korea
	Jae-Eun Kim ¹¹ Institution for Marine and Island Cultures, Mokpo National University

	Thursday, 4 th July 2019	
16.00-17.00	Symposium 03 Integrating food systems into landscape research Room: U6-07 Symposium organizers: Maria Garcia-Martin ¹ , Tobias Plieninger ¹ , Mario Torralba ¹ ¹ Universities of Göttingen and Kassel	
16.00-16.15	T0451 Exploring tradeoffs and synergies between food production and carbon sequestration in a grassland-dominated landscape based on extensive beef-cattle systems. Francesco Accatino ¹ , Alberto Tonda ² , Muriel Tichit ¹¹ UMR SADAPT, INRA, AgroParisTech, Université Paris-Saclay ² UMR GMPA, INRA, Université Paris-Saclay	
16.15-17.00	Discussion	

Thursday, 4 th July 2019	
16.00-16.415	
	Symposium 12 Landscape resilience
	and ecological governance in Anthropocene
	Room: U6-08
	Symposium organizer: Yangfan Li ¹ , Yi Li ¹
	¹ Xiamen University
16.00-16.15	T0293 Connectivity conservation between coastal protected areas under anthropogenic
	disturbances and climate change
	Yi Li ¹ , Bingchao Yin ¹ , Qihao Jin ¹ , Yangfan Li ¹¹ Xiamen University
16.15-16.30	T_0981 The dynamics of carbon flows in coastal landscape under rapid urbanization: integrated
	land-sea and resilience perspective
	Fan Bingxiong ¹ , Li Yangfan ^{1 1} Xiamen University
16.30-16.45	Discussion of Symposium 12

Thursday, 4 th July 2019	
16.00-17.30	
	Symposium 60 Implementing the Green Infrastructure
	Approach in Central Europe and beyond

	Room: U6-09
	Symposium organizers: Marco Neubert ¹ , Thomas Wrbka ² , Hana Skokanova ³ , Henriette John ¹ ¹ Leibniz Institute of Ecological Urban and Regional Development ² University Vienna – Division for Conservation Biology, Vegetation and Landscape Ecology ³ Silva Tarouca Research Institute for Landscape and Ornamental Gardening, Department of Landscape Ecology
16.00-16.15	T0582 Green Infrastructure at regional and local scale – Assessing connectivity and functionality
	through stakeholder involvement Florian Danzinger ¹ , Thomas Wrbka ¹¹ Division of Conservation Biology, Vegetation Ecology and Landscape Ecology, Department of Botany and Biodiversity Research, University of Vienna
16.15-16.30	T0404 Strategic Alpine Connectivity Areas (SACA): a tool for targeting nature conservation
	interventions in the European Alps Yann Kohler ¹ , Guillaume Costes ² , Rachel Luethi ³¹ Alpine Network of Protected Areas
	ALPARC ² Conservatoire d'espaces naturels Haute Savoie ASTERS ³ Swiss National Park
16.30-16.45	T0125 Assessing landscape services as foundation for Green Infrastructure functionality: the case of the Biosphere Reserve Wienerwald.
	Mita Drius ¹ , Katharina Theresa Sams ² , Friedrich Knopper ² , Christiane Brandenburg ² , Thomas
	Wrbka ¹ ¹ Division of Conservation Biology, Vegetation Ecology and Landscape Ecology, Dept of
	Botany & Biodiversity Research, University of Vienna ² Institute of Landscape Development,
	Recreation and Conservation Planning, Dept of Landscape, Spatial and Infrastructure Sciences, University of Natural Resources and Life Sciences
16.45-17.00	T0710 Ecological networking assessment to evaluate ecosystem services and improve green
	infrastructure
	Maria Rita Minciardi ¹ , Chiara Richiardi ¹ , Stefania Poma ² , Simonetta Alberico ³ , Simone Ciadamidaro ¹ , Gian Luigi Rossi ^{1 1} ENEA ² Parco del Po vercellese alessandrino ³ Città Metropolitana di
	Torino
17.00-17.15	T0895 Applying socio-ecological lens to blue-green solutions in the city under the multiple
	social-ecological transitions. The case study of Lodz (Poland).
	Kinga Krauze ¹¹ European Regional Centre for Ecohydrology PAS
17.15-17.30	T0672 Planning Green Infrastructure: strategies and action plans. Gian Luigi Rossi ¹ , Simone Ciadamidaro ¹ , Maria Rita Minciardi ¹ , Simonetta Alberico ² , Stefania
	Grasso ³ , Paola Vayr ^{2 1} ENEA - Laboratorio Biodiversità e Servizi ecosistemici ² Città Metropolitana di
	Torino - Dipartimento Ambiente e Vigilanza Ambientale ³ Città Metropolitana di Torino -
	Dipartimento Territorio, Viabilità ed Edilizia

Thursday, 4 th July 2019	
16.00-16.30	
	Symposium 64 Deciphering environmental gradients in landscapes
	for a better understanding of biodiversity dynamics
	Room: U6-10
	Symposium organizers: Jacques Baudry ¹ , Angela Lausch ² , Paola Mairota ³
	¹ National Institute for Agonomic Research (INRA) ² Helmholtz Centre for Environmental
	Research - UFZ UFZ ³ University of Bari "Aldo Moro"
16.00-16.15	T0888 Spatial and temporal stationarity of inter-component relationships in boreal forest
	landscapes of Russia
	Ksenia Merekalova ¹ , Alexander Khoroshev ¹ ¹ Lomonosov Moscow state university
16.15-16.30	T_8874 Remote sensing of forest mast seeding
	Giorgio Vacchiano ¹ , Paola Mairota ² ¹ University of Milano, DISAA ² University of Bari "Aldo Moro",
	DISAAT

	Thursday, 4 th July 2019	
16.00-16.30	Symposium 01 Disappearing snow and altered ecosystems: Observations, experiments, and outcomes Room: U6-1A Brian Buma ¹ ¹ University of Colorado	
16.00-16.15	T0007 Widespread snow loss driving mass mortality of a forest – but might it be temporary? Brian Buma ¹ , Allison Bidlack ² , Richard (Jr) Lader ³¹ University of Colorado, Denver ² Alaska Coastal Rainforest Center, University of Alaska Southeast ³ International Arctic Research Center and Alaska Climate Adaptation Science Center, University of Alaska Fairbanks	
16.15-16.20	T0735 Snow Cover Distribution in a small basin in South Western Siberia: Field Observations andIsotopic CompositionDmitry Pershin ¹ , Dmitry Chernykh ¹ , Natalia Malygina ¹ , Roman Biryukov ¹ , Dmitry Zolotov ¹ , AllaEirikh ¹¹ Institute for Water and Environmental Problems, Siberian Branch, Russian Academy ofSciences, Barnaul	
16.20-16.25	T0542 Landscapes of fear in novel winters: woody debris addition increases small-mammal winter seed predation in habitats with snow removed Peter Guiden ¹ , John Orrock ¹¹ University of Wisconsin-Madison	
16.25-16.30	T0273 Climate change and mountain life: the risk comes from permafrost (?) Luisa Pedrazzini ¹¹ Regione Lombardia DG Territorio e protezione civile	

Thursday, 4 th July 2019	
16.00-17.15	
	Symposium 62 The European Landscape Convention 20 years after:
	Achievements, Progresses, and Opportunities
	Room:U6-1B
	Symposium organizers: Wei-Ning Xiang ¹ , Daniele La Rosa ² , Christian Albert ³
	¹ University of North Carolina at Charlotte ² University of Catania, Dept. Civil Engineering
	and Architecture ³ Leibniz University Hannover, Institute of Environmental Planning
16.00-16.15	Introduction Symposium 62
16.15-16.30	T0572 From the European Landscape Convention to green infrastructure: making progress or stepping backwards? Stephan Pauleit
16.30-16.45	T0682 The Big Hope. Landscape discourse and landscape policies in Italy after the European
	Landscape Convention
	Claudia Cassatella ^{1 1} Politecnico di Torino
16.45-17.00	T9NN8 The European Landscape Convention at 20 – Reflections and opportunities from
	landscape planning processes in Italy
	Daniele La Rosa ^{1 1} Department of Civil Engineering and Architecture, University of Catania
17.00-17.15	T0792 Typisation of the Slovak Landscape
	Zita Izakovičová ^{1 1} Institute of Landscape Ecology, Slovak Academy of Sciences

Thursday, 4 th July 2019	
16.00-16.45	
	Symposium 52 Urban Sprawl:
	From Measurement to Management
	Room: U6-1D

	Symposium organizers: Jochen A. G. Jaeger ¹
	¹ Concordia University Montreal, Dept. of Geography, Planning and Environment
16.00-16.15	T0797 Using edge density metrics to assess landscape fragmentation along Quezon City's
	Mariblo creek system
	Michael Abuan ¹ , Nappy Navarra ¹ ¹ University of the Philippines
16.15-16.30	T0825 Characterizing and understanding the transformation of urban morphology: a case study
	of Austin metropolitan area, Texas, U.S.
	Chunhong Zhao ¹ , Anna M. Hersperger ^{1 1} Swiss Federal Research Institute WSL, Land-change-
	science Research Unit
16.30-16.45	T0368 The TOD Suitability Index: A Planning Framework for Transit-Oriented Developments
	(TOD)
	Angelo Paulo Mogul ¹¹ Land & Man Integrated Design

	Thursday, 4 th July 2019	
16.00-17.15	Symposium 36 The importance of coppice forests for landscape diversity and the factors influencing the proportion and distribution of young growth stages. Room: U6-1E Debbie Bartlett ¹ , Valeriu-Norocel Nicolescu ² ¹ University of Greenwich ² University of Braşov	
16.00-16.15	Introduction Symposium 36	
16.15-16.30	T0129 Coppice woodlands in South East England: the socio-economic and non-market factors influencing structural diversity in the wooded landscape Debbie Bartlett ^{1 1} University of Greenwich	
16.30-16.45	T0818 Shaping future forestry for sustainable coppices in southern Europe: the contribution of LIFE FutureForCoppiceS projectAndrea Cutini ¹ , Elena Gottardini ² , Simonetta Bagella ³ , Roberto Fratini ⁴ , Giuliano Patteri ⁵ , Bruno Ciucchi ⁶¹ CREA Council for Agricultural Research and Economics - Research Centre for Forestry and Wood ² Edmund Mach Foundation ³ University of Sassari ⁴ University of Florence ⁵ Agenzia Forestas ⁶ Terre regionali toscane	
16.45-17.00	T0364 The social-ecological system of coppiced forest in the Italian Central Apennine Marco Cervellini ¹ , Giandiego Campetella ¹ , Stefano Chelli ¹ , Enrico Simonetti ¹ , Roberto Canullo ¹ ¹ University of Camerino - School of Biosciences and Veterinary Medicine, Plant Diversity and Ecosystems Management Unit	
17.00-17.15	T0138 Interspecific variation in growth responses to tree size, competition and climate of western Canadian boreal mixed forests Xinyu Jiang ¹¹ Guangdong Institute of Eco-environmental Science & Technology, Guangzhou, 510650, China	

Thursday, 4 th July 2019	
16.00-16.30	
	Symposium 51 Modeling the structure and functioning
	of forest landscapes under changing climate and disturbance regimes
	Room: U6-1F
	Symposium organizers: Giorgio Vacchiano ¹ , Heike Lischke ² , Paola Mairota ³ , Rupert Seidl ⁴
	¹ Università di Milano ² Swiss Federal Institute WSL ³ Università di Bari ⁴ University of
	Natural Resources and Life Sciences (BOKU)
16.00-16.15	T0671 Seed dispersal, climate change and disturbance scenario strongly and differently affect predictions of forest landscape models

	Heike Lischke ¹ , Petter Gunnar ² , Paola Mairota ³ , Giorgio Vacchiano ⁴ , Josef Bruna ⁵¹ Dynamic Macroecology, WSL ² Mountain Forest Ecology,, ETH Zürich ³ Di.S.A.A.T., University of Bari ⁴ Forest Management And Maintenance, University of Milano ⁵ Inst. of Botany, Academy of Sciences
16.15-16.30	T_9017 Future forest dynamics under climate change, land use change, and harvest in subtropical forests in Southern China Zhuo Wu

FRIDAY, 5 th July 2019	
08.45-10.00	PLENARY TALK
	A voice outside landscape ecology - From genetics to artificial intelligence: the brilliant intuitions of Primo Levi on the destiny of Man Gianfranco Pacchioni
	Room: Aula Magna
	University Milano-Bicocca

	Friday, 5 July 2019
10.30-12.30	
	Symposium 20 - Challenges of Arid and Semi-Arid Landscapes in the Anthropocene: Searching for New approaches for Adaptation, Conservation, Planning and Management Room: Aula Magna Session Organisers: Sima Fakheran, Vice President of IALE-International, President of IALE-Iran; Wenjiang Liu, ² Executive Deputy Director of Research Center for Ecology and Environment of Central Asia (RCEECA), the Chinese Academy of Sciences (CAS); Xi Chen, ³ Vice President, Xinjiang Branch of Chinese Academy of Sciences (CAS), Director of Research Center for Ecology and Environment of Central Asia, CAS; Josef Senn, Scientific staff member, Swiss Federal Research Institute WSL
10.30-10.45	
10.45-11.00	T0051 Effects of Land preparation and Reforestation on Eco-hydrological Services in the Loess Plateau of China Wei Wei ¹¹ State Key Lab of Urban and Regional Ecology, Research Center for Ecoenvironmental Sciences, Chinese Academy of Sciences
11.00-11.15	T0097 Desertification classification framework and its application within the Northern Kulunda Steppe in Western Siberia Schreiner Vera ¹ , Meyer Burghard ^{2 1} Institut für Geowissenschaften und Geographie, Martin-Luther- Universität Halle-Wittenberg, ² Department of Physical Geography and Geoecology, Institute of Geography University of Leipzig
11.15-11.30	T0152 Impacts of landscape changes on regional climate: The case of vegetation restoration in theLoess Plateau of ChinaQian Cao ¹ , Jianguo Wu ² , Deyong Yu ¹ , Wei Wang ^{3 1} Beijing Normal University ² Arizona StateUniversity ³ National Center for Atmospheric Research
11.30-11.45	T0367 Synergies between Ecological Restoration and Energy Production- A Case of Bioenergy and Climate Change Mitigation Potential of Arid Wastelands in Northern Nigeria Oludunsin Arodudu ¹¹ Maynooth University
11.45-12.00	
12.00-12.15	Tankwa Karoo National Park, South Africa Lesego Khomo ^{1 1} UNISA
12.15-12.30	T0529 Tree Rings as Bio-indicator of Riverscape Changes in Central Iran Hosseiin Moradi ¹ , Mahsa Mirzakhani ¹ , Rasoul Yousefpour ² , Hans-Peter Kahle ² , Javad Soosani ³ ¹ Department of Natural Resources, Isfahan University of Technology, ² Chair of Forestry Economics and Forest Planning, University of Freiburg, ³ Faculty of Agriculture and Natural Resources, Lorestan University

Friday, 5 July 2019	
10.30-12.00	
	Symposium 29 Earost disturbances as drivers of
	Symposium 28 - Forest disturbances as drivers of
	tree species range shifts under global change
	Room: U6 - 02 Session Organisers: Juha Honkaniemi ¹¹ Institute of Silviculture, University of Natural Resources and Life
	Sciences, Vienna (BOKU); Brian Buma ² , ² Department of Integrative Biology, University of Colorado
	Denver:.
10.30-10.45	Introduction to Symposium 28
	T0100 Plant pathogens have their say: Impact of a novel Phytophthora species on plant
	composition and ecosystem functions of kauri forests
	Luitgard Schwendenmann ¹ , Beate Michalzik ^{2 1} University of Auckland, ² University of Jena
11.00-11.15	
	compositional changes in northern forests over the past century Victor Danneyrolles ¹ , Yan Boucher ² , Jason Laflamme ² , Mark Vellend ³ , Yves Bergeron ⁴ , Dominique
	Arseneault ¹¹ Université du Québec à Rimouski, ² Ministère des Forêts, de la Faune et des Parcs du
	Québec, ³ Université de Sherbrooke, ⁴ Université du Québec en Abitibi-Témiscamingue
11.15-11.30	
	Mediterranean forests.
	Josep M Serra-Diaz ¹ , Yu Liang ² , Robert M Scheller ³ , Janet Franklin ^{4 1} Université de Lorraine,
	AgroParisTech, INRA, Silva ² CAS Key Laboratory of Forest Ecology and Management, Institute of
	Applied Ecology, The Chinese Academy of Sciences, ³ Fellow, Center for Geospatial Analytics Dynamic
	Ecosystems & Landscapes Lab. North Carolina State University, ⁴ University of California Riverside
11.30-11.45	
	Lucie Dietz ¹ , Catherine Collet ¹ , Jean-Luc Dupouey ¹ , Lisa Laurent ¹ , Eric Lacombe ^{1 1} Université de
	Lorraine, AgroParisTech, Inra, Silva, 54000, Nancy, France
11.45-12.00	T0663 Climate-induced slope processes favour widespread microrefugia for nival and alpine plant
	species across treelines
	Rodolfo Gentili ^{1 1} University of Milano-Bicocca, Department of Earth and Environmental Sciences

	Friday, 5 July 2019	
10.30-12.45		
	Symposium 47 - Biophysical Methods for the Quantification, Mapping and Assessment of Ecosystem Services	
	Room: U6 - 03	
	Session Organisers: Bastian Steinhoff-Knopp ¹ , Benjamin Burkhard ¹¹ Leibniz Universität Hannover	
10.30-10.45	Introduction to Symposium 47	
10.45-11.00	T0336 A two-dimensional assessment framework for quantifying cultural ecosystem services of green infrastructures in urban area: a case study of parks in Three-hills and Five-gardens area in Beijing, China Xueying Tu ¹⁻² , Qing Chang ¹ , Veerle Van Eetveld ² , Wangxin Su ¹¹ China Agricultural University, ² Ghent University	
11.00-11.15	T_8918 Quantification and mapping of regulating and provisioning services in urban areas making use of a system dynamics model	

r	
	Javier Babí Almenar ^{1,2,3} , Thomas Elliot ¹ , Benedetto Rugani ¹ , Claudio Petucco ^{1 1} Luxembourg Institute of
	Science & Technology, ² University of Trento, ³ University of Bordeaux
11.15-11.30	T0614 Quantification and modeling of multiple ecosystem services in the Venice lagoon (Italy): an
	analysis from a sustainability perspective
	Silvia Rova ¹ , Felix Müller ² , Patrick Meire ³ , Fabio Pranovi ¹¹ Environmental Sciences, Informatics and
	Statistics Dept., University Ca' Foscari of Venice, ² Institute for Natural Resource Conservation,
	Christian Albrechts University of Kiel, ³ Ecosystem Management Research Group, Biology Dept.,
	University of Antwerp
11.30-11.45	T0604 Integrated mapping and assessment of agroecosystems in Northern Germany
	Paula Rendon ^{1,2} , Bastian Steinhoff-Knopp ¹ , Benjamin Burkhard ² Institute of Physical Geography and
	Landscape Ecology, Leibniz University of Hannover, ² Leibniz Centre for Agricultural Landscape
	Research (ZALF) Müncheberg
11.45-12.00	T0145 Assessing the decrease in soil-related ecosystem services by soil erosion
	Bastian Steinhoff-Knopp ¹ , Kristin Kuhn ¹ , Benjamin Burkhard ¹¹ Leibniz University Hannover
12.00-12.15	T0249 Ecosystem functions and services: from plot to landscape scale
	Georg Leitinger ¹ , Uta Schirpke ² , Lisa Huber ¹ , Johannes Rüdisser ¹ , Erich Tasser ² , Ulrike Tappeiner ¹
	¹ University of Innsbruck, Department of Ecology, ² Eurac Research, Institute for Alpine Environment
	T_0975 A tiered approach for biophysical ecosystem services quantification, mapping and
12.15-12.30	assessment
12.15-12.50	Benjamin Burkhard ¹ , Paula Rendón ¹ , Claudia Dworczyk ¹ , Bastian Steinhoff-Knopp ¹
	¹ Leibniz University Hannover, Institute of Physical Geography and Landscape Ecology
12.30-12.45	T_8882 Risk of unsustainable use of ecosystem services through capacity / use assessment: current
	state and scenarios for support decision making
	C. Sylvie Campagne ^{1,2,3} , Philip Roche ^{1 1} /RSTEA, UMR RECOVER, Aix-en-Provence, ² Institute of Physical
	Geography & Landscape Ecology, ³ Leibniz Universität Hannover

	Friday, 5 July 2019	
10.30-12.30		
	Symposium 43 - Planning with nature for sustainable landscape development: lessons-learned from around the world Room: U6 - 04 Session Organisers: Christian Albert, Leibniz University Hannover, Institute of Environmental Planning; Zhifang Wang, College of Architecture and Landscape Architecture, Peking University	
10.30-10.45	Introduction to Symposium 43	
10.45-11.00	T0346 City scale landscape planning based upon prioritization and governance of NBS Zhifang Wang ¹ , Sirui Wang ¹ , Yinglu Miu ¹ , Yaojin Zhou ¹ , Zhongwei Zhu ¹ , Hongpeng Fu ¹¹ College of Architecture and Landscape, Peking University	
11.00-11.15	T0938 Urban regeneration with productive nature-based solutions – what are the framing conditions? Examples from seven post-industrial European cities Rieke Hansen ¹ , Sabina Leopa ² , Pietro Elisei ² , Axel Timpe ^{1 1} <i>RWTH Aachen University, ²URBASOFIA</i>	
11.15-11.30	T0670 Exploring Co-Benefits, Negative Externalities and Impact Pathways of Nature-based Solutions in Urban Areas Maria Susana Orta Ortiz ¹ , Davide Geneletti ¹¹ University of Trento, Department of Environmental, Civil and Mechanical Engineering	
11.30-11.45	T0360 Regional policies to better protect natural heritage of peri-urban open spaces: example from European Union Marcin Spyra ¹ , Alina Schürmann ¹ Martin Luther University, Halle – Wittenberg	
11.45-12.00	T0160 Stelvio national park: interregional planning for future landscapes	

	Riccardo Giacomelli ¹¹ University of Trento, DICAM, Doctoral Course in Civil, Environmental and
	Mechanical Engineering
	T0644 Planning nature-based solutions in the Lahn river landscape
12.00-12.15	Christian Albert ¹ , Mario Brillinger ¹ , Sarah Gottwald ¹ , Paulina Guerrero ¹ , Jennifer Henze ¹ , Stefan
	Schmidt ¹¹ Leibniz University Hannover, Institute of Environmental Planning
	T0359 A health-data led approach to green and blue infrastructure and health studies-A case study
	of Ireland
12.15-12.30	Oludunsin Arodudu ¹ , Ronan Foley ¹ , Michael Brennan ² , Gerald Mills ³ , Tine Ningal ³ , Malachy Bradley ²
	¹ Maynooth University, ² Eastern and Midland Regional Assembly, ³ School of Geography, University
	College Dublin

	Friday, 5 July 2019	
10.30- 12.30	Symposium 15 - Toward a landscape-scale management of large carnivores in human-dominated areas Room: U6 - 05 Session Organisers: Olivia Dondina, Valerio Orioli, University of Milano-Bicocca, Department of Earth and Environmental Sciences; Alberto Meriggi, University of Pavia, Department of Earth and Environmental Sciences	
10.30-	Introduction to Symposium 15	
10.45		
10.45- 11.00	T0082 Change of woody cover affects ocelot recovery in South Texas, USA Jason Vincent Lombardi ¹ , Michael E. Tewes ¹ , Humberto L. Perotto-Baldivieso ¹¹ Caesar Kleberg Wildlife Research Institute, Texas A&M University-Kingsville	
11.00- 11.15	T0933 How Iberian lynx interact with humanized landscapes? Insights from a Portuguese study Inês Marques Duarte ¹ , Susana Dias ¹ , Leónia Nunes ^{1,2,3} , Francisco Castro Rego ¹¹ Centre for Applied Ecology "Professor Baeta Neves" (CEABN), InBIO, School of Agriculture, University of Lisbon, ² CITAB - Centre for the Research and Technology of Agro-Environmental, ³ Biological Sciences, University of Trás-os-Montes e Alto Douro	
11.15-	T0406 Evaluating impact of major developments in Myanmar on clouded leopard connectivity and	
11.30	population dynamics Zaneta Kaszta ¹ , Samuel A. Cushman ² , Saw Htun ³ , Dawn Burnham ¹ , David W. Macdonald ¹¹ Wildlife Conservation Research Unit (WildCRU), University of Oxford, ² USDA Forest Service, Rocky Mountain Research Station, ³ WCS Myanmar	
11.30- 11.45	T0475 Using Systematic Conservation Planning to identify habitat conservation priorities for brown bears in the Romanian Carpathians Viorel Popescu ¹ , Mihai Pop ² , Ruben Iosif ² , Iulia Miu ² , Laurentiu Rozylowicz ² ¹ Ohio University, Department of Biological Sciences, ² University of Bucharest	
11.45- 12.00	T0648 Should I stay or should I go? Different strategies of recolonization of a lowland ecological corridor by wolf Valerio Orioli ¹ , Alberto Meriggi ² , Luciano Bani ¹ , Olivia Dondina ¹¹ University of Milano-Bicocca, ² University of Pavia	
12.00	T0195 Striped hyenas - human-wildlife conflict in a highly populated area	
12.00- 12.15	Yariv Malihi ¹¹ INPA - Israel Nature Reserves & National Parks Authority	
12.15	T0846 Understanding spatial patterns of livestock depredation risk by wolves in a human-	
12.15- 12.30	dominated landscape of northern Apennines, Italy Marco Davoli ¹ , Tobias Kuemmerle ¹ , Arash Ghoddousi ¹ , Olivia Dondina ² , Elena Fabbri ³ , Romolo Caniglia ^{3 1} Humboldt-Universität zu Berlin, ² Università degli Studi di Milano-Bicocca · Department of Earth and Environmental Sciences, ³ Institute for Environmental Protection and Research (ISPRA)	
12.30-	T0192 Integrating ecology and social science to understand dynamics of human-black bear (Ursus	
12.45	americanus) interactions across an exurban landscape	

Anita T Morzillo ¹ , Nicholas Yarmey ¹ , Howard Kilpatrick ² , Rick Jacobson ² , Jason Hawley ^{2 1} University of
Connecticut, ² Connecticut Department of Energy and Environmental Protection

Friday, 5 July 2019	
10.30-12.30	
	Symposium 38 - 3-D landscape metrics and visualization techniques - applications in spatial planning, environmental assessment and participatory decision processes Room: U6 - 06 Session Organisers: Christine Fürst, Martin Luther University Halle-Wittenberg, Inst. Geosciences and
	Geography, Dept. Sustainable Landscape Development; Mihai Stupariu, University of Bucharest, Department of Computer Science; Ileana Stupariu, ³ University of Bucharest, Department of Regional Geography and Environment
10.30-10.45	Introduction to Symposium 38
10.45-11.00	T0078 Using 3-D metrics in spatial planning – application areas and suitability of indicators Christine Fürst ^{1 1} Dept. Sustainable Landscape Development, Martin Luther University Halle- Wittenberg
11.00-11.15	T0588 Do we need 3D-landscape metrics? Ulrich Walz ¹¹ Dresden University of Applied Sciences
11.15-11.30	T0376 Differentiating between 2D and 3D landscape metrics: the role of surface variability Mihai-Sorin Stupariu ¹ , Christine Fürst ² , Ileana Pătru-Stupariu ¹¹ University of Bucharest, ² Martin Luther University Halle-Wittenberg
11.30-11.45	
11.45-12.00	
12.00-12.15	
12.15-12.30	T0040 Landscape Visualization: Its Application for Participatory Decision Making Elham Nasr Azadani ^{1 1} Pennsylvania State University

	Friday, 5 July 2019	
10.30-12.45		
	Symposium 41 - Ecology, water and the city: strengthening water-sensitive	
	planning with Nature-Based Solutions in urban contexts	
	Room: U6 - 07	
	Session Organisers: Daniele La Rosa, University of Catania, Department of Civil Engineering and	
	Architecture; Raffaele Pelorosso, Tuscia University	
10.30-10.45	Introduction to Symposium 41	
10.45-11.00	T0948 Sustainable Urban Drainage Systems in Eastern Europe: an analytical overview of constraints and enabling conditions for the development of water-related Nature-Based Solutions	

	Anton Shkaruba ¹ , Olga Likhacheva ² , Hanna Skryhan ³ , Viktar Kireyeu ⁴ , Iryna Shpakivska ⁵ <i>Estonian</i>
	University of Life Sciences, ² Pskov State University, ³ Belarusian-Russian University, ⁴ St. Petersburg
	State University, ⁵ Institute of the Ecology of Carpathians
11.00-11.15	T0306 The Benefits of Nature-Based Solutions in Urban Landscapes in terms of Improving
	Ecosystem Services; The Case of the URBAN GreenUP Project in Izmir
	Cigdem Coskun Hepcan ¹ , Serif Hepcan ¹ , Gulsah Adiguzel ² , Merve Ozeren Alkan ¹¹ Ege University,
	² Mehmet Akif Ersoy University
11.15-11.30	T0668 Potentialities, uncertainties and opportunities for storm water modelling introduction in NBS
	urban planning
	Raffaele Pelorosso ¹ , Daniele La Rosa ² , Federica Gobattoni ¹¹ Tuscia University, ² Catania University
11.30-11.45	T_8747 Analyzing the spatial equity of the benefits of Sustainable Urban Drainage Systems – case
	study from Mediterranean urban context
	Viviana Pappalardo ¹ , Daniele La Rosa ¹ , Raffaele Pelorosso ^{2 1} Department of Civil Engineering and
	Architecture, University of Catania, ² DAFNE Department, University of Tuscia
11.45-12.00	T0233 Transitioning to a water-sensitive paradigm through and with Sustainable Urban Drainage
	Systems (SuDS)? - Analysis of transformative dynamics in Linz (Austria) and Toulouse (France)
	Marc Gimenez Maranges ¹ , Jürgen Breuste ¹ , Angela Hof ^{1 1} Paris Lodron Universität Salzburg
12.00-12.15	T0650 LIM: inovative technology for designing, building and management of Green Infrastructure
	Projects
	Paulo Renato Mesquita Pellegrino ¹ , Newton Célio Becker de Moura ² , Adriana Afonso Sandre ¹¹ Faculty
	of Architecture and Urbanism, University of São Paulo ² Faculty of Architecture and Urbanism, Federal
	University of Ceara
	T0545 Multi-target blue green infrastructures for urban regeneration and runoff control using a
12.15-12.30	network of LID-BMPs. The case study of Naples
12.15-12.50	Marialuce Stanganelli ¹ , Francesco De Paola ¹ , Carlo Gerundo ¹ , Pasquale Romano ¹ Department of Civil,
	Architectural and Environmental Engineering, University of Naples Federico II
12.30-12.45	T0300 Estimating the Relationship of Urban Blue Infrastructure to and the Mitigation Effects on
	Land Surface Temperature in the Urban Environment
	Junxiang Li ¹ , Caiyan Wu ¹ , Maroš Finka ² , Conghe Song ^{3 1} East China Normal University, ² Slovak
	University of Technology in Bratislava (STU), ³ Department of Geography, University of North Carolina
	at Chapel Hill, Chapel Hill, NC 27599, USA

	Friday, 5 July 2019	
10.30-12.30		
	Symposium 29 - Good anthropocene practices in contributing landscape ecology. Discourses and perspectives on governance process towards resilience and adaptation of complex systems Room: U6 - 08 Session Organisers: Angela Colucci ¹ , ¹ SIEP-IALE / REsilienceLAB, Emma Puerari ² , ² Department of Planning and Environment, Faculty of Spatial Sciences, University of Groningen; Luca Sára Bródy ³ , ³ Gran Sasso Science Institute (GSSI)	
10.30-10.45	Introduction to Symposium 29	
10.45-11.00	T0115 Urban psychology: neuroscience, epigenetics and resilience as contributions for an ecological response to the Anthropocene Marialfonsa Fontana Sartorio ¹¹ Associazione qualità e formazione	
11.00-11.15	T0322 Alignment of Social and Ecological Structures Increased the Ability of Trans-boundary River Management Shuai Wang Wang ¹¹ Beijing Normal University	
11.15-11.30	T0366 Institutional barriers of the adaptation process of the cities and their reactions to the climate change	

	Tereza Aubrechtová ¹ , Jan Geletič ² , Olga Halasová ³ , Michal Lehnert ^{3 1} University of Ostrava, Faculty of Science, ² CZECHGLOBE - Global Change Research Institute, CAS, ³ Palacký University Olomouc, Faculty of Physical Cultre
11.30-11.45	involvement, green co-design and gamification tools
	Giuliana Gemini ¹ , Silvia Pezzoli ¹ , Alessandro Lué ¹ , Federico Lia ^{1 1} Poliedra - Politecnico di Milano
11.45-12.00	T0591 Delineation of county landscape governance units for WuSheng Yaojing Zhou ¹ , Zhifang Wang ¹ , Sirui Wang ¹ , Yinglu Miao ¹ , Zhongwei Zhu ¹¹ School of Architecture and Landscape Design, Peking University
12.00-12.15	T0622 Good anthropocene practices: emerging trends and perspectives for the implementation of renovated adaptive governance models Angela Colucci ^{1 1} SIEP-IALE / REsilienceLAB / Co.O.Pe.Ra.Te. srl
12.15-12.30	T0722 From the past straight into the future: the Italian Commons revived as socio-ecological systems in an Ecosystem Service perspective. Silvia Scozzafava ¹¹ Independent

	Friday, 5 July 2019
10.30-12.35	
	Symposium 57 - Green Infrastructure as a way to rethink Ecological Landscape
	Planning
	Room: U6 - 09
	Session Organisers: Camila Sant' Anna ¹ , ¹ University of Brasília / University of Goiás, Maria do Carmo
	De Lima Bezerra ² , ² UnB – University of Brasilia
10 20 10 15	Later duration to Company 17
10.30-10.45	
10.45-11.00	Invited speaker
11.00-11.15	
	for conservation
	Lorenzo Marini ¹ , Ignasi Bartomeus ² , Francesco Lami ^{1 1} DAFNAE, University of Padova, ² Dpto. Ecologia
11 15 11 20	Integrativa, Estacion Biologica de Dõnana (EBD-CSIC) T0714 Ecological Landscape Planning: An applied study of the Cantareira State Park's buffer zone
11.15-11.50	Adriana Afonso Sandre ¹ , Júlia Assis ¹ , Paulo Pellegrino ¹¹ University of São Paulo, School of Architecture
	and Urbanism
11.30-11.45	T0261 Using an ecomimicry design approach to achieve ecologically-attuned, multifunctional urban
	green infrastructure
	Caroline Nash ¹ , Stuart Connop ¹¹ University of East London
11.45-12.00	
	Brasília, DF, Brazil
	Rômulo Ribeiro ^{1 1} UNiversity of Brasília
12.00-12.15	T0532 Defining ecological corridors for birds in urban landscapes using multipath model and landscape configuration analysis
	Gabriela Rosa Graviola ¹ , João Carlos Castro Pena ¹ , Milton Cezar Ribeiro ^{1 1} UNESP - São Paulo State
	University
	T0334 Islands in the Sky: Green roofs demonstrate the problems of implementing green
12.15-12.30	
	Heather Rumble ¹ , Alan Gange ^{2 1} University of Portsmouth, ² Royal Holloway, University of London
12.30-12.35	T_0534 Mapping the cooling capacity of existing green infrastructure to support urban planning in
	the city of Ghent
	Luyuan Li ¹ , Pieter Uyttenhove ¹ , Veerle Van Eetvelde ² , Xin Cheng ¹ ¹ Department of Architecture and
	urban planning, Ghent University, ² Department of Geography, Ghent University

	Friday, 5 July 2019	
10.30-12.30		
	Symposium 73 - Social theory and landscape ecology – Interpreting, explaining and	
	modeling landscape management practices and decision making in the	
	Anthropocene	
	Room: U6 - 10	
	Session Organisers: AndreasAagaard Christensen ¹ , Veerlevan Eetvelde ² , AnnaHersperger ³ , Terry Marsden ⁴ , MatthiasBuchecker ⁵ ; ¹ University of Copenhagen, Department of Geosciences and Natural Resource Management; ² University of Ghent, Department of Geography, Landscape Research Unit, ³ Swiss Federal Research Institute WSL, Land Change Science Research Unit; ⁴ Cardiff University, School of Geography and Planning; ⁵ Swiss Federal Research Institute WSL, Social Sciences in Landscape Research Unit	
10.30-10.45	Introduction to Symposium 73	
10.45-11.00	T_1018 Landscape ecological theory building in an interdisciplinary context – learning from the past	
	towards the future	
	Veerle Van Eetvelde ¹¹ Ghent University, Department of Geography	
11.00-11.15	T0383 Inscape/Landscape Concept by P. M. Dansereau: synthesis for landscape management Miloslav Lapka ¹¹ Faculty of Economics, University of South Bohemia in Ceske Budejovice	
11.15-11.30		
11.15-11.50	and -ethics in the Western Cape Province, South Africa	
	Jakob Raffn ¹ , Morten Graversgaard ¹ , Tommy Dalgaard ¹¹ Aarhus University - Department of	
	Agroecology	
11.30-11.45		
	studies of decision making in European and post-colonial agricultural landscapes	
44.45.43.00	Andreas Aagaard Christensen ¹¹ University of Copenhagen	
11.45-12.00	T0563 Deriving more generally applicable knowledge from multiple-case data: an example from strategic spatial planning processes	
	Anna M. Hersperger ¹ , Simona R. Gradinaru ² , Eduardo Oliveira ³ , Sofia Pagliarin ⁴ , Gaëtan Palka ^{5 1} Swiss	
	Federal Research Institute WSL ² University of Bucharest, ³ Université catholique de Louvain, ⁴ Bamberg	
	University, ⁵ CNRS Rennes	
12.00-12.15	T0961 Exploring the concept of problem framing as a basis to understand actors' preparedness to	
	implement landscape management decisions	
	Matthias Buchecker ¹ , Raphael Gaus ¹¹ Swiss Federal Research Institute WSL	
12.15-12.30		
	methodology? Bradley Walters ^{1 1} Mount Allison University, Sackville, N.B. CANADA	
12.30-12.45		
12.30-12.43	Steen Brock ¹¹ Aarhus University	

	Friday, 5 July 2019	
10.30-12.30		
	Session soil, vegetation and biodiveristy	
	Room: U6 - 12	
10.30-10.45	T0709 Structure and dynamics of forest landscapes of the north-western Caucasus Marina Petrushina ¹ , Maxim Bocharnikov ^{1 1} Lomonosov Moscow State University, Faculty of Geography	
10.45-11.00	T0867 Assessing impact of human disturbance in shaping forest plant communities structure, productivity and diversity in highly fragmented high-Andean forests	

	Mariasole Calbi ¹¹ Freie Universitaet Berlin - Botanischer Garten und Botanischer Museum Berlin
11.00-11.15	T0238 Impacts of forest restoration on soil organic carbon and nitrogen dynamics
	Xiaolin Dou ¹¹ Research Center for Eco-Environmental Sciences, Chinese Academy of Sciences
11.15-11.30	T0918 Secondary forests have functionally eroded pollinator communities and reduced plant genetic diversity Urs G Kormann ¹ , F. Andrew Jones ² , Adam S. Hadley ³ , W. Douglas Robinson ⁴ , Matthew G. Betts ³
	¹ Swiss Ornithological Institute Sempach, Bern University of Applied Sciences, ² Department of Botany and Plant Pathology, Oregon State University, ³ Forest Biodiversity Research Network, Forest Ecosystems and Society, Oregon State University, ⁴ Department of Fisheries and Wildlife, Oregon
	State University
11.30-11.45	T0691 Legumes contribution to nitrogen supply in other plants and microhabitats in a green roof
	substrate.
	Stuart Dick ¹¹ University of Portsmouth
11.45-12.00	T0329 Black beauty on the rocks – distribution, function and C-storage potential of Tangel humus in the Calcareous Alps
	Michelangelo Olleck ^{1,2,} Jörg Ewald ^{1,2 1} Hochschule Weihenstephan-Triesdorf, University of Applied Sciences
12.00-12.15	T0925 Grazing animals are important for distribution of plant genes in alpine summer farming
	landscapes and rangelands
	Hanne Sickel ¹ , Ellen Svalheim ^{1 1} Norwegian Institute of Bioeconomy Research (NIBIO), Department of Landscape Monitoring

	Friday, 5 July 2019	
10.30-12.00		
	Session Public Participation Introduction	
	Room: U6 – 13	
10.30-10.45	Introduction to Session Public Partecipation Introduction	
10.45-11.00	T0749 Urban Green Infrastructure for Children's Ecological Learning : Design and Collaborative Management of an Urban Park in Kitakyushu City, Fukuoka, Japan.	
	Tomomi Sudo ¹ , Keitaro Ito ¹ , Ingunn Fjørtoft ^{2 1} Laboratory of Environmental Design, Department of Civil Engineering, Kyushu Institute of Technology, ² Faculty of Art, Fork Culture and Teacher Education, University College of South-Eastern Norway	
11.00-11.15	T0692 Potentials and issues in involving peri-urban agricultural stakeholders to enhance	
	landscape multifunctionality. A selection of cases from "Los_Dama!" and the Alpine metropolitan	
	areas.	
	Alessandro Betta ¹ , Martina Van Lierop ² , Aurore Meyfroidt ^{3 1} University of Trento - Department of	
	Civil, Environmental and Mechanical Engineering (DICAM), ² Technical University of Munich, School of	
	Life Sciences Weihenstephan, Strategic Landscape Planning and Management, ³ University Grenoble Alpes, UMR PACTE	
11.15-11.30	T0625 Landscape preferences as predictor for social acceptance of the energy turnaround. How	
	the perceived change of landscape quality contributes to the development of sustainable energy policies.	
	Boris Salak ¹ , Marcel Hunziker ¹ , Felix Kienast ¹ , Reto Spielhofer ² , Ulrike Wissen ² , Adrienne Grêt-	
	Regamey ^{2 1} Swiss Federal Institute for Forest, Snow and Landscape Research (WSL), ² ETH PLUS Zürich	
11.30-11.45	T0561 Management and Perception of metropolitan Natura 2000 sites: the case study of La	
	Mandria Park (Turin, Italy)	
	Federica Larcher ¹ , Luca Battisti ¹¹ Department of Agricultural, Forest and Food Sciences, University of	
	Turin	
11.45-12.00	T0191 Co-producing urban meadows as a nature-based solution: Land manager perceptions of the	
	opportunities and challenges.	

Helen Hoyle ¹ , Anna Jorgensen ² , Philip Warren ³ , Nigel Dunnett ² , Karl Evans ^{3 1} Centre for Sustainable
Planning and Environments, UWE Bristol, ² Department of Landscape, University of Sheffield,
³ Department of Animal and Plant Sciences, University of Sheffield

	Friday, 5 July 2019	
10.30-12.15		
	Session Remote sensing	
	Room: U6 – 1A	
10.30-10.45	T0228 Landscape patterns of forest types using object-based classification method based	
	on GF-1 remote sensing data in the Qinling Mountains, China	
	Xuehua Liu ¹ , Wanlong Sun ^{1 1} Tsinghua University	
10.45-11.00	T0764 Anthropogenic gap dynamics in forest landscapes of Northeastern Europe during recent	
	history	
	Urmas Peterson ¹ , Jaan Liira ² ¹ Department of Remote Sensing, Tartu Observatory of University of	
	Tartu, ² Department of Botany, Institute of Ecology and Plant Sciences, Faculty of Science and	
11.00-11.15	Technology, University of Tartu T0189 Remote sensing data for the assessment of condition dynamics of river basins vegetation	
11.00-11.15	cover in European Russia	
	Natalia Mishchenko ¹ , Tatiana Trifonova ² , Natalia Mishchenko ¹ , Oleg Savelyev ¹¹ Vladimir State	
	University, ² Lomonosov Moscow State University and Vladimir State University	
11.15-11.30	T0916 Modeling landscape patterns presented by the coastal ridge landforms in the lake basins of	
11110 11100	arid regions	
	Timur Gonikov ¹ ¹ Lomonosov Moscow State University / Faculty of Geography	
11.30-11.45	T0449 3-D beach metrics: an instrument to inform resilience on Mediterranean beaches.	
	Jose Lascurain ^{1 1} SGM sl	
11.45-12.00	T0636 Thermal fields invariants in the southern taiga landscape using Landsat images	
	Anastasia Baibar ¹ , Robert Sandlersky ^{2 1} Lomonosov Moscow State University, ² A.N. Severtsov	
	Institute of Ecology and Evolution RAS	
12.00-12.15	T_0791 Investigating the patterns of recurrent fires in highly urbanized Mediterranean landscapes	
	Vincenzo Giannico ¹ , Mario Elia ¹ , Giuseppina Spano ¹ , Raffaele Lafortezza ¹ , Giovanni Sanesi ¹	
	¹ Università degli Studi di Bari Aldo Moro	

	Friday, 5 July 2019	
10.30-12.30		
	Symposium 35 - Planning and design for sustainable and healthy cities: mainstreaming urban ecological measures beyond demonstration projects Room: U6 – 1B Session Organisers: Ina Saumel ¹ , Federica Larcher ² ; ¹ TU Berlin, ² University of Turin, Dept. Agricultural, forest and food sciences	
10.30-10.45	Introduction to Symposium 35	
10.45-11.00	T0224 Agenda for Urban Farmland Conservation and Green Infrastructure Development in a Sprawled Suburban City in Tokyo, Japan Akito Murayama ¹ , Akiko Iida ^{1 1} Associate Professor, Department of Urban Engineering, School of Engineering, The University of Tokyo	

T0400 Ecosystem services spillovers from trees could reduce or increase urban heat inequities
depending on the spatial patterns of residential segregation. A case study from Santiago de Chile.
Ignacio C. Fernández ¹¹ Centro de Modelación y Monitoreo de Ecosistemas, Universidad Mayor
T0515 Urban community foodsheds in Tokyo Metropolis
Akiko lida ¹ , Kai Kurimoto ¹ , Kazuki Kuse ¹ , David Mason ¹ , Takahiro Yamazaki ¹ , Makoto Yokohari ¹
1 Department of Urban Engineering, Graduate School of Engineering, The University of Tokyo
T0564 Residential Greenery and Human Well-being: the Case Study of Berlin
Luca Battisti ¹ , Lauranne Pille ² , Thomas Wachtel ² , Federica Larcher ¹ , Ina Säumel ^{2 1} University of Turin,
² Integrative Research Institute THESys Transformation of Human-Environment-Systems Humboldt-
Universität zu Berlin
T0593 Validating users' preferences for accessibility to green spaces in cities: a planning framework
to increase cultural services
Chika Takatori ¹ , Daniele La Rosa ²¹ Graduate School of Environmental Studies, Nagoya University,
² Department Civil Engineering and Architecture, University of Catania
T0741 What have we learned from nature restoration and collaborative ecological landscape design
in urban area in Japan?
Keitaro Ito ¹ , Tomomi Sudo ¹¹ Lab. Environmental Design, Kyushu Institute of Technology, Japanese
National University Corporation
National University Corporation
T0777 Transformation towards Water Sensitive Communities: Experiences from Water Scarce Cities

	Friday, 5 July 2019	
10.30-12.30		
	Symposium 07 - Anthropocene or Urbanocene? The need of a new theory of global sustainability, including urban metabolism Room: U6 – 1C Session Organisers: Massimo Palme ¹ , Luis Inostroza ² , Daniele La Rosa ^{3 1} Universidad Católica del Norte, ² Ruhr Universitat Bochum, ³ Università di Catania	
10.30-10.45	Introduction to Symposium 07	
10.45-11.00	T0864 Anthropocene, urbanocene, capitalocene Massimo Palme ¹¹ Universidad Católica del Norte	
11.00-11.15	T0917 Anthropocene, its 40 alternatives and planetary urbanization – considering the urbanocene proposition Franciszek Chwalczyk ¹¹ Adam Mickiewicz University in Poznan, Faculty of Social Sciences	
11.15-11.30		
11.30-11.45		
11.45-12.00		
12.00-12.15	T0686 A Green Infrastructure and urban metabolism strategy for urban retrofitting Daniele La Rosa ¹ , Riccardo Privitera ¹¹ University of Catania	
12.15-12.30	T0513 Public spaces and common scapes. Five questions in [scalar] transition. Carola Clemente ¹ , Marilisa Cellurale ¹ , Michele Bianchi ¹¹ Sapienza, University of Rome	

	Friday, 5 July 2019	
10.30-12.15		
	Symposium 27 - Working with Natural Processes: Co-benefits at the Landscape Scale	
	Room: U6 – 1D Session Organisers: Jessica Neumann ¹ , Chris Short ² , Emma Shuttleworth ³ , ¹ University of Reading / International Association for Landscape Ecology UK Chapter (ialeUK), ² CCRI, University of Gloucester, ³ University of Manchester	
10.30-10.45	T0499 Green infrastructure planning for reduction of flood risks and improvement of ecosystem viability within lowland river landscapes in Latvia and Lithuania Anda Ruskule ¹ , Ivo Vinogradovs ² , Anita Zariņa ² , Dana Prižavoite ¹ , Kristina Veidemane ¹ , ¹ Baltic Environmental Forum – Latvia, ² University of Latvia	
10.45-11.00	TO453 A multi-criteria approach for the Nature-Based Solutions (NBSs) assessment. The case- study of the Isar River (DE) Francesco Pugliese ¹ , Gerardo Caroppi ¹ , Francesco De Paola ¹ , Aude Zingraff-Hamed ² , Jerd Lupp ² Maria Luce Stanganelli ¹ , Maurizio Giugni ^{1 1} University of Naples Federico II, Department of Civil, Architectural and Environmental Engineering, ² Technical University of Munich, Chair for Strategic Landscape Planning and Management	
11.00-11.15	T0851 Exploring the acceptability and feasibility of different Natural Flood Management measures in the West Thames, UK, and the evidence needed to support decision-making. Angie Elwin ¹¹ University of Reading	
11.15-11.30	T0833 Delivering Natural Flood Risk Management through restoration of upland peatlands – evidence from landscape scale restoration in the southern Pennines, UK Martin Evans ¹ , Emma Shuttleworth ¹ , Tim Allott ¹ , Martin Kay ¹ , David Milledge ² , Joseph Holden ³ ¹ University of Manchester, ² Newcastle University, ³ University of Leeds	
11.30-11.45	T0282 Sustainable development through Eco-DRR and WWNP in Aso region, Kyushu, Japan Tomohiro Ichinose ^{1 1} Keio University	
11.45-12.00	T0048 Reduction of flood and sediment disaster risk using traditional knowledge of satoyama landscape on the west side of Lake Biwa, Japan Katsue Fukamachi ¹ , ¹ <i>Kyoto University</i>	
12.00-12.15	Symposium 27 final discussion	

Friday, 5 July 2019	
10.30-12.45	
	Symposium 32 - Past, present, and future resilience of forest landscapes:
	Unpacking effects of multi-scale climate change
	Room: U6 – 1E
	Session Organisers: Rupert Seidl ¹ , Winslow D. Hansen ^{2 1} University of Natural Resources and Life
	Sciences (BOKU) Vienna, ² Columbia University
10.30-10.45	Introduction to Symposium 32
10.45-11.00	T0276 Forest resilience to climate change: An investigation across scales
	Rupert Seidl ^{1,1} University of Natural Resources and Life Sciences (BOKU) Vienna
11.00-11.15	T0597 Multiscale climate change impacts on the Amazon rainforest
	Anja Rammig ¹ , Katrin Fleischer ¹ , Christian Zang ¹ , Delphine Clara Zemp ² , Carlos Quesada ^{3 1} Technical
	University of Munich, ² University of Goettingen ³ National Institute for Amazonian Research (INPA)
11.15-11.30	T0488 Variability is more important than the mean: sensitivity of vegetation to rainfall in
	seasonally dry tropical forests

	Naomi Schwartz ¹ , Jennifer Powers ² , Xue Feng ^{2 1} Department of Geogaphy, University of British
	Columbia, ² University of Minnesota
11.30-11.45	T0500 Evaluating savanna-forest stability from temporal trajectories of change
	Carla Staver ¹ , Casey Ryan ² , Sam Bowers2 1Yale University, ² University of Edinburgh
11.45-12.00	T0098 Topographic complexity increases the climate resilience of mountain forests
	Katharina Albrich ¹ , Werner Rammer ¹ , Rupert Seidl ¹¹ Institute of Silviculture, University of Natural
	Resources and Life Sciences, Vienna
12.00-12.15	T0522 Ecological constraints on the pace of upslope range shifts by subalpine forests with
	warming
	Lara Kueppers ¹¹ University of California, Berkeley
12.15-12.30	T0660 Scale-dependent changes in the structure of naturally dynamic old-growth boreal forests
	on two continents
	Niko Kulha ¹ , Leena Pasanen ² , Lasse Holmström ² , Louis De Grandpré ³ , Sylvie Gauthier ³ , Timo
	Kuuluvainen ¹¹ Department of Forest Sciences, University of Helsinki, ² Research Unit of Mathematical
	Sciences, University of Oulu, ³ Laurentian Forestry Center, Canadian Forest Service
12.30-12.45	T0347 Effects of climate variability on the resilience of tropical, temperate, and boreal forest
	landscapes
	Winslow Hansen ¹ , Rupert Seidl ^{2 1} Columbia University, ² University of Natural Resources and Life
	Sciences (BOKU)

	Friday, 5 July 2019	
10.30-12.45		
	Session Dynamic and Disturbance	
	Room: U6 – 1F	
10.30-10.45	T0871 Ecosystem changes induced by Robinia pseudoacacia: results from invaded	
	landscapes in the Veneto Region	
	Thomas Campagnaro ¹ , Simone Iacopino ¹ , Flora Giulia Simonelli ¹ , Tommaso Sitzia ¹¹ Dept. of	
	Land, Environment, Agriculture and Forestry - Università degli Studi di Padova	
10.45-11.00	T0742 The effect of the invasive species Buddleja davidii on plant-pollinator networks is mediated	
	by honeybee abundance	
	Daria Corcos ¹¹ DAFNAE, University of Padova, Viale dell'Università 16, 35020 Legnaro (Padua), Italy	
11.00-11.15	T_2222 Integrating vegetation suitability into the ecological restoration in the LoessPlateau, China	
44.45.44.20	Cong Wang ¹¹ Research Center for Eco-environmental Sciences, Chinese Academy of Sciences	
11.15-11.30	T_9003 Amazon deforestation drives malaria transmission, and malaria burden reduces forest clearing	
	Andrew MacDonald ¹ , Erin Mordecai ² <i>Earth Research Institute, University of California, Santa</i>	
	Barbara,	
	² Department of Biology, Stanford University	
11.30-11.45	T0628 Transboundary Climate Adaptation Strategies Are Needed For East Asian Temperate	
	Forests.	
	Hyeyeong Choe ¹ , James Thorne ²¹ Kangwon National University, ² University of California Davis	
11.45-12.00	T0795 Responses of Spring Phenology to Preseason Warming and Temperature Sensitivity	
	Changes in High Latitudes of China Yue Yang ¹ , Haibo Du ² , Hong S. He ³ , Shengwei Zong ² , Zhengfang Wu ² , Mai-He Li ^{4 1} Northeast Normal	
	University, Changchun, China, ² School of Geographical Sciences, Northeast Normal University,	
	130024, Changchun, China, ³ School of Natural Resources, University of Missouri, Columbia, MO,	
	USA, ⁴ Forest Dynamics, Swiss Federal Research Institute WSL, Birmensdorf, Switzerland	
12.00-12.15	T0844 Urbanization and black locust dominance effects on understory plant biodiversity in three	
	European cities compared	
	Simone Iacopino ¹ , Sabina Burrascano ² , Cecilia Bacchetti ³ , Giovanni Trentanovi ¹ , Tommaso Sitzia ¹	
	¹ Università degli Studi di Padova, Dipartimento Territorio e Sistemi Agro-forestali, ² Sapienza	
	Università di Roma, Dipartimento di Biologia Ambientale, ³ Regione Lazio	

12.15-12.30	T0292 Landscape Approach Methodology for Islands Environmental Monitoring
	Artem Kudriavtcev ¹¹ Pacific International Landscape Center Far East Federal University
12.30-12.45	T0211 Does land use change influence human well-being and development in the Amazon's
	agriculture frontier?
	Andrea Santos Garcia ¹ , Paul C. West ² , James S. Gerber ² , Maria Victoria R. Ballester ¹ <i>Environmental</i>
	analysis and Geoprocessing Lab, Centre for Nuclear Energy in Agriculture, University of São Paulo,
	² Global Landscapes Initiative, Institute on the Environment, University of Minnesota

Friday, 5 July 2019	
14.00-14.55	
	Symposium 20 - Challenges of Arid and Semi-Arid Landscapes in the Anthropocene:
	Searching for New approaches for Adaptation, Conservation, Planning and
	Management
	Room: Aula Magna
	Session Organisers: Sima Fakheran, Vice President of IALE-International, President of IALE-Iran; Wenjiang Liu, ² Executive Deputy Director of Research Center for Ecology and Environment of Central Asia (RCEECA), the Chinese Academy of Sciences (CAS); Xi Chen, ³ Vice President, Xinjiang Branch of Chinese Academy of Sciences (CAS), Director of Research Center for Ecology and Environment of Central Asia, CAS; Josef Senn, Scientific staff member, Swiss Federal Research Institute WSL
14.00-14.15	T0571 A rapid method for quantifying landscape-scale vegetation disturbances by surface coal mining in arid and semiarid regions
	Qun Ma ¹ , Chunyang He ² , Xuening Fang ^{2 1} Shanghai Normal University, ² Beijing Normal Universit)
14.15-14.30	T0600 The impact of historic land-clearing on the fire-response of an endangered bird species
	Simon J Verdon ¹ , Michael F Clarke ¹ , Simon J Watson ^{1 1} La Trobe University
14.30-14.35	5 1 <i>7</i>
	adaptive water resources management in the Heihe River Basin
	XiangzhengDeng ¹ , Zhihui Li ¹¹ Institute of Geographic Sciences and Natural Resources
	Research, Chinese Academy of Sciences
14.35-14.40	T0632 Development of a system of systems framework to better understanding feedback
	loops and multi-scale interactions in social-ecological systems in Sub-Saharan Africa
	Martin Schultze ¹ , Christine Fürst ^{1 1} Institute of Geosciences and Geography/ Martin-Luther University Halle-Wittenberg

	Friday, 5 July 2019
14.00-15.15	
	Symposium 47 - Biophysical Methods for the Quantification, Mapping and Assessment of Ecosystem Services
	Room: U6 - 03 Session Organisers: Bastian Steinhoff-Knopp ¹ , Benjamin Burkhard ^{1 1} Leibniz Universität Hannover

14.00-14.15	T0443 Ecosystem services of German landscapes
	Karsten Grunewald ¹ , Ralf-Uwe Syrbe ² , Ulrich Walz ³ , Sophie Meier ² , Burkhard Schweppe-Kraft ⁴ ¹ Leibniz
	Institute of Ecological Urban and Regional Development, ² IOER, ³ HTW Dresde, ⁴ BfN
14.15-14.30	T0504 A cumulative indicator for mapping recreational ecosystem services supply and demand in
	Germany.
	Johannes Hermes ¹ , Christian Albert ¹ , Christina von Haaren ¹¹ Leibniz University Hannover, Institute of
	Environmental Planning
14.30-14.45	T0613 Lowland riparian hardwood forests – regulating services of the European remnants
	Andrzej Affek ¹ , Anna Kowalska ¹ , Ewa Kołaczkowska ¹ , Bogusława Kruczkowska ² , Edyta Regulska ¹ , Jacek
	Wolski ¹¹ Institute of Geography and Spatial Organization, Polish Academy of Sciences, ² Faculty of
	Agriculture and Biology, Warsaw University of Life Sciences
14.45-15.00	T0664 Identification of hotspots and bundles of forest ecosystem services in Europe
	Francesco Orsi ¹ , Davide Geneletti ¹¹ University of Trento
15.00-15.15	T0822 Impacts of forest management on ecosystem services: reliable projections require fine-scale
	information on landscape characteristics
	Anu Akujärvi ¹ , Anna Repo ¹ , Altti Akujärvi ² , Aleksi Lehtonen ³ , Jari Liski ¹¹ Finnish Environment Institute,
	² VTT Technical Research Centre of Finland, ³ Natural Resources Institute Finland

	Friday, 5 July 2019
14.00-14.15	
	Symposium 43 - Planning with nature for sustainable landscape development:
	lessons-learned from around the world
	Room: U6 - 04
	Session Organisers: Christian Albert, Leibniz University Hannover, Institute of Environmental Planning;
	Zhifang Wang, College of Architecture and Landscape Architecture, Peking University
14.00-14.15	T0158 The adoption of an Ecosystem services-based approach for green infrastructure design: practical insights from the case study of Rescaldina Municipality (Milan Metropolitan city, Italy) Silvia Ronchi ¹ , Andrea Arcidiacono ¹ , Laura Pogliani ¹¹ <i>Politecnico di Milano - Department of</i> <i>Architecture and Urban Studies (INRA), ²Agroécologie–Plateforme GenoSol, BP 86510, F-21000 Dijon,</i> <i>France, ³Femto-ST Institute, Univ. Bourgogne Franche-Comté/CNRS Besançon – France, ⁴IRD,</i> <i>Sorbonne Université, UMMISCO, F-93143, Bondy, France</i>

	Friday, 5 July 2019
14.00-15.00	
	Symposium 38 - 3-D landscape metrics and visualization techniques - applications in spatial planning, environmental assessment and participatory decision
	processes
	Room: U6 - 06
	Session Organisers: Christine Fürst, Martin Luther University Halle-Wittenberg, Inst. Geosciences and Geography, Dept. Sustainable Landscape Development; Mihai Stupariu, University of Bucharest, Department of Computer Science; Ileana Stupariu, ³ University of Bucharest, Department of Regional Geography and Environment

14.00-14.15	T0073Integrating the three-dimensional pattern metrics and circuity-theory to develop the
	greenspace ecological networks
	Fanhua Kong ¹ , Fan Fei ² , Jiayu Chen ¹ , Haiwei Yiin ²¹ International Institute for Earth System Science
	(ESSI), Nanjing University, ² School of Architecture and Urban Planning, Nanjing University
14.15-14.30	T0325 Topographic controls over soil-vegetation relationships in the Southern Urals, Russia under
	climatic changes
	Alexander Khoroshev ¹ , Darya Sharova ¹ , Glafira Leonova ¹¹ Lomonosov Moscow State University,
	Faculty of Geography
14.30-14.45	T0943 Innovative design and inventory technologies in historical urban complex on the example of
	terraced of terraced landscape in a UNESCO protected area.
	Dagmara Pasinska ¹ , Wojciech Rydlewicz ^{2 1} Institute of Architecture and Urban Planning, Technical
	University of Lodz, ² Softdesk Systems Centre
	T0629 Analyzing urban thermal environment corresponding to the 3D urban spatial pattern
14.45-14.50	Fanhua Kong ¹ , Jiayu Chen ¹ , Haiwei Yiin ^{2 1} International Institute for Earth System Science (ESSI),
	Nanjing University, ² School of Architecture and Urban Planning, Nanjing University
14.45-14.50	T0763 Three-dimensional Point Cloud Data Based Eye-level Urban Greenery Assessment
	and Greening Simulation Model
	Han Kyul Heo ¹ , Dong Kun Lee ¹ , Yoon-hee Jeung ² , Ho Gul Kim ^{3 1} Seoul National University,
	² Research Institute for Gangwon, ³ Cheongju University
14.50-15.00	
14.30-13.00	

	Friday, 5 July 2019
14.00-14.45	
	Symposium 41 - Ecology, water and the city: strengthening water-sensitive
	planning with Nature-Based Solutions in urban contexts
	Room: U6 - 07
	Session Organisers: Daniele La Rosa, University of Catania, Department of Civil Engineering and
	Architecture; Raffaele Pelorosso, Tuscia University
14.00-14.15	T0147 Watersigns. Memories of water and urban design strategies
	Sebastiano D'Urso ¹¹ Department of Civil Engineering and Architecture. University of Catania
14.15-14.30	T0852 Mapping Water
	Gioia Gibelli ¹ , Luca Dorbolò ¹ , Viola Maria Dosi ¹ , Caterina Selva ¹¹ STUDIO Gioia Gibelli
14.30-14.45	T0297 The research on the application of water sensitive urban design in sponge city construction
	of China
	Zhufang Wang ¹ , Yinjiang Zhang ¹¹ Shanghai Ocean University

	Friday, 5 July 2019
14.00-15.	20
	Symposium 35 - Planning and design for sustainable and healthy cities:
	mainstreaming urban ecological measures beyond demonstration projects Room: U6 – 1B
	Session Organisers: Ina Saumel ¹ , ¹ TU Berlin, Federica Larcher ² , ² University of Turin, Dept. Agricultural,
	forest and food sciences

44.00 44.45	TOPOO Dumentie alemning of adaptation tasks alemias serves as the survey wing multi-shipsting
14.00-14.15	T0800 Dynamic planning of adaptation technologies across sectors using multi-objective
	optimization for Suwon-city
	Jung Hee Hyun ¹ , Dong Kun Lee ¹ , Chae Yeon Park ¹ Seoul National University, Interdisciplinary Program
	in Landscape Architecture
14-15.14.30	T0667 Creative tensions in City Teams: Bringing together conflictious stakeholder for successful
	urban transformation Reddy Suhana Elisabeth
14.30-14.45	T0065 Opportunities and Challenges of Forest Landscape Restoration (FLR) in Latin America and the
	Caribbean
	James McBreen ¹¹ International Union for Conservation of Nature (IUCN)
14.45-14.50	T0020 Spatial interaction between urbanization and ecosystem services: a case study of the
	Changsha-Zhuzhou-Xiangtan urban agglomeration in China
	Xiao Ouyang ¹¹ hunan normal university
14.50-14.55	T0060 Strategic Urban Ecosystem Planning in a Changing Climate: Growing the Resilient Urban
	Forest Today for the Sustainable and Healthy City of Tomorrow
	Naomi Zürcher ¹¹ Arbor Aegis / European Forum on Urban Forestry
14.55-15.00	T0212 The Rieselfeld district in Freiburg: promoting sustainable urbanisation and resilience levering
	on green blue infrastructure
	Maria-Beatrice Andreucci ¹¹ Sapienza University of Rome, Planning Design Technology of Architecture
	Department
15.00-15.05	T0339 Potential of new urban greenery areas in the context of present and future global
	challenges.
	Ingrid Belčáková ¹ , Martina Slámová ²¹ Technical University in Zvolen, Faculty of Ecology and
	Environmental Sciences, Dpt. of UNESCO for Sustainable Development and Ecological Awareness,
	² Technical University in Zvolen, Faculty of Ecology and Environmental Sciences, Dpt. of Landscape
	Planning and Design
15.05-15.10	T0440 Urban farming, productive green space, local food system, community foodshed, Tokyo
	Jan Macháč ¹ , Jan Brabec ¹ , Petr Meyer ² , Jiří Louda ¹¹ J. E. Purkyne University in Usti nad Labem, Czech
	<i>Republic, Institute for Economic and Environmental Policy, ²J. E. Purkyne University in Usti nad Labem,</i>
	Czech Republic, Faculty of Science
15.10-15.15	T0498 Assessment of the structural connectivity of green spaces to identify stepping stones for
	garden city development of Quezon City, Philippines
	Aicel Mae Alvarez ¹ , Nappy Navarra ¹¹ College of Architecture, University of the Philippines
15.15-15.20	T0616 An innovative approach to Floating Islands as multifunctional devices for ecosystem services
	provision
	Cleandho M. de Souza ¹ , Paulo Renato Mesquita Pellegrino ¹¹ University of Sao Paulo

	Friday, 5 July 2019
14.00-14.30	
	Symposium 07 - Anthropocene or Urbanocene? The need of a new theory of global sustainability, including urban metabolism
	Room: U6 – 1C
	Session Organisers: Massimo Palme ¹ , Luis Inostroza ² , Daniele La Rosa ^{3 1} Universidad Católica del Norte, ² Ruhr Universitat Bochum, ³ Università di Catania
14.00-14.15	T_0952 Urban microclimate and overheating in urban canyons in Valparaiso, Chile
	Claudio Carrasco ¹ , Massimo Palme ^{2 1} Facultad de Ingenieria, Universidad de Valparaíso, ² Escuela de
	Arquitectura, Universidad Católica del Norte
14-15.14.30	T_1005 Fatbergers: material ecologies, it's matter and the complexities of waste
	Rosalea Monacella ^{1 1} Harvard University

	Friday, 5 July 2019	
15:30 -	CONGRESS CLOSING	
16:00	Room: Aula Magna	





Editor-in-Chief Prof. Dr. Marc A. Rosen

Section Editor-in-chief

Prof. Dr. Vincenzo Torretta Prof. Dr. Helmut Haberl Prof. Dr. Giuseppe Ioppolo Prof. Dr. Tomonobu Senjyu Dr. Tan Yigitcanlar Prof. Dr. Iain Gordon Prof. Dr. Manfred Max Bergman Dr. Derek J. McPhee Prof. Dr. Kerry Shephard

Message from the Editor-in-Chief

I encourage you to contribute a research or comprehensive review article for consideration for publication in *Sustainability*, an international open access journal which provides an advanced forum for research findings in areas related to sustainability and sustainable development. The journal publishes original research articles, reviews, conference proceedings (peer reviewed full articles) and communications. I am confident you will find the journal contributes to enhancing understanding of sustainability and fostering initiatives and applications of sustainability-based measures and activities

Aims and Scope

Our aim is to encourage scientists to publish their experimental and theoretical research relating to natural sciences, social sciences and humanities in as much detail as possible, in order to promote scientific predictions and impact assessments of global change and development.

Subject Areas

Defining, quantifying, measuring and monitoring sustainability

Sustainable utilization of resources such as land, water, atmosphere and other biological resources

Effects of global climate change on development and sustainability

Sustainable chemistry

Health-related aspects of sustainability

Developments in cultural diversity, tradition, social systems, globalization, immigration and settlement, and their impact on cultural or social sustainability

System analysis methods, including life cycle assessment and management

Education and awareness of sustainability

Policies and laws relating to sustainability

Editorial Office

Sustainability Editorial Office sustainability@mdpi.com MDPI, St. Alban-Anlage 66 4052 Basel, Switzerland Tel: +41 61 683 77 34 Fax: +41 61 302 89 18 www.mdpi.com mdpi.com/journal/sustainability





Editor-in-Chief Prof. Dr. Gordon Huang

Message from the Editor-in-Chief

Climate (ISSN 2225-1154) invites you to submit research and review articles, new direction papers, and short communications relevant to climate on all scales. *Climate* was established in 2013 to rapidly publish research results on all aspects of interdisciplinary climate research and has been indexed in the Emerging Sources Citation Index. It has received significant attention and recognition in the scientific community, reflected by substantial increases in the number of papers submitted, published, downloaded, and cited. As Editor-in-Chief, I encourage you to consider publishing your research work in *Climate*.

Aims and Scope

Global, regional, and urban climate and their interplays Climate dynamics and variability Impact of climate on short-term extreme events Chemistry, aerosol, cloud, and climate interactions Hydroclimate Interactions of air, land, water, and plant Interactions of water-, energy-, and carbon-cycles Impact of climate on air/water quality, ecosystem, human health, food production Impact of climate on economy and society Climate mitigation and adaptation policies and strategies Sustainability, clean energy, and pollution control Geoengineering

Editorial Office

Climate Editorial Office climate@mdpi.com MDPI, St. Alban-Anlage 66 4052 Basel, Switzerland Tel: +41 61 683 77 34 Fax: +41 61 302 89 18 www.mdpi.com mdpi.com/journal/climate

POSTER PROGRAM

Building U6 – ground floor

Poster can be displayed all the week - Poster sessions:

Monday 1st 18.30-19.00 / Tuesday 2nd 17:30-19:00 / Thursday 4th 17:30-18:30

Symposium 02	
P0174 Delineation of urban growth boundary based or	ecological security pattern Rui Zhou ¹ , Jun Gao ¹
¹ Shanghai Normal University	
Symposium 03	
P0031 Agrarian landscape rehabilitation following land	scape bionomics Vittorio Ingegnoli ¹ , Stefano
Bocchi ¹¹ State University of Milan	
P0093 Investigating the off-stage landscape service but	dens of olive oil production
Maria Rita Pasimeni ¹ , Donatella Valente ¹ , Irene Petrosill	o ¹ , Giovanni Zurlini ¹¹ Lab. of Landscape Ecology,
Dept. of Biological and Environmental Sciences and Tech	nologies, University of Salento
Symposium 04	
P0064 We need to talk about walls: examining the lega	cy of the Berlin Wall on a peri-urban forest
Elsa Anderson ¹ Technische Universitat of Berlin	
Symposium 05	
P0210 Forest-bird relationships within two differently	managed Natura 2000 alpine sites: an application
of the bioacoustics approach at small scale Alessia Por	taccio ¹ , Tommaso Sitzia ¹ , Andrea Favaretto ² , Thoma
Campagnaro ¹¹ TESAF Department, University of Padova	² Bioprogramm (Soc.Coop.R.L.)
T0847 Evaluation of anthropogenic disturbances on the	e soundscape of urban parks
Alessandro Bisceglie	
Symposium 07	
T0659 A circular and Nature-based view of urban syste	ms: The low-entropy city Raffaele Pelorosso ¹¹ Tuscie
University	
Symposium 08	
T_0964 Effects of habitat fragmentation and landscape	structure on core and peripheral populations of
the eastern green lizard (Lacerta viridis)	
Ana María Prieto Ramírez	
P0170 Enhancing tree health and urban biodiversity al	
traits to support urban forest planning and manageme	
Alzetta ² , Davide Geneletti ¹ , Grazia Zulian ³ , Federico Ago	stini ⁴ ¹ University of Trento ² Comune di Padova
³ European Commission Joint Research Centre ⁴ University	of Padova
T0738 Understory vegetation recovery after wildfire di	sturbances in boreal forest
Bo Liu	
Symposium 09	
P0001 Scenario analysis of ecosystem service changes a	and interactions in a mountain-oasis-desert system
a case study in Altay Prefecture, China	
Qi Fu	
P_8193 National Park Collaborative Management Func	tional Zoning Study in China—Taking Shennongjia
National Park as an example Jie Li ¹ , Weiyue Li ¹ , Jun Gao	¹ , Jing Fu ¹¹ School of Environmental and
Geographical Sciences, Shanghai Normal University	
P0008 Future trends in the provision of ecosystem serv	ices of mountain grassland Uta Schirpke ^{1,2} , Marina

P0008 Future trends in the provision of ecosystem services of mountain grassland Uta Schirpke^{1,2}, Marina Kohler², Georg Leitinger², Veronika Fontana¹, Erich Tasser¹, Ulrike Tappeiner^{1,2 1}Institute for Alpine Environment, Eurac Research ²Department of Ecology, University of Innsbruck

P0082 The influence of hiking pressure on wildlife activity in the Baekdudaegan Mountain Range Trail in Korea Byung Mook Hwang¹, Dongwook W. Ko¹, Chan Ryul Park ¹Department of Forest, Environment, and Systems, Kookmin University ²Urban Forests Research Center, National Institute of Forest Science (NIFoS)

P0088 Study on supply and demand matching of ecosystem services in Loess Hilly Regiona case study of Lanzhou, Gansu Province Chunfang Liu¹¹College of Social Development and Public Administration, Northwest Normal University

P0120 Relationships between habitat structure and ecosystem services: carbon stock in alpine forests and prairies Emilio Padoa-Schioppa¹, Angela Proietto², Francesca Mazzucchelli¹, Claudio Liga¹, Davide Abu El Khair¹, Claudia Canedoli1¹University of Milano-Bicocca; Department of Earth and Environmental Sciences ²University of Milano

T0543 Current landscape-ecological state of protected areas of the northern Caucasus Marina Petrushina¹ ¹Lomonosov Moscow State University

Symposium 10

P_8221 The role of landscape and relief aspects on carbon stock in secondary tropical forests of humandominated landscapes Isabella Romitelli¹, Jomar Magalhães Barbosa², Jean Paul Walter Metzger¹ ¹University of São Paulo ²Miguel Hérnandez University

P0034 Integrated assessment of forest bioenergy options using the Landscape simulation and Ecological Assessment (LECA) tool – a study of Lithuania Ulla Mörtberg¹, Xi Pang¹, Renats Trubins², Gintautas Mozgeris^{3 1}Department of Sustainable Development, Environmental Science and Engineering, KTH Royal Institute of Technology, Stockholm ²Swedish University of Agricultural Sciences, Alnarp ³Agriculture Academy of Vytautas Magnus University, Institute of Forest Management and Wood Science

P0046 Temperate European floodplain forests face the threats of water management projects Ivo Machar¹, Jan Brus² ¹Palacky University Olomouc, Faculty of Science, Dpt. of Development and Environmental Studies ²Palacky University Olomouc, Faculty of Science, Dpt. of Geoinformatics

T0043 Application of the space-for-time substitution method in validating long-term biomass predictions of a forest landscape model Jun Ma¹, Xiangming Xiao², Rencang Bu³, Yuanman Hu^{3 1}Fudan University ²University of Oklahoma ³Institute of Applied Ecology, Chinese Academy of Sciences

Symposium 11

P0030 Why preserved and how to preserve in the future? Peri-urban agriculture and its cultural landscape in the shrinking city: A case study in the northeast Kyoto, Japan. Lihua Cui¹, Shozo Shibata^{2 1}Graduate School of Agriculture, Kyoto University ²Graduate School of Global Environmental Studies, Kyoto University

P0043 Urban agriculture in Czechia: a colorful mosaic of forms and activities Miroslav Šifta¹, Jana Šiftová¹ ¹Charles University

P0098 Designing a tool for the sustainability evaluation of intra-urban agriculture using a participatory approach Paola Clérino¹, Agnès Lelièvre^{1 1}AgroParisTech, INRA, Université Paris-Saclay

P0128 Soil invertebrates as bioindicators of biodiversity support in urban agriculture Baptiste Grard¹, Claire Chenu¹, Apolline Auclerc¹, Laure Vieublé¹, Antoine Lagneau², Sophie Joimel^{1 1}UMR ECOSYS (AgroParisTech - INRA) ²Agence Régionale de la Biodiversité, département de l'Institut d'Aménagement et d'Urbanisme

P0150 Agricultural areas as Ecosystem Services tanks: considerations on the metropolitan area of Rome through a GIS-based land use change analysis Silvia Pili¹, Giampiero Mazzocchi¹, Roberta Mele¹, Davide Marino^{2 1}University of Sapienza, Rome ²Molise University

P0202 Epigeal fauna of urban food production sites show no obvious relationships with area or soil characteristics Sofia Biffi¹, Cleandho M de Souza², Les Firbank¹¹University of Leeds ²University of Sao Paulo

P0228 Spatial context and legal environment of urban agriculture in the Ruhr metropolitan area (Germany) Kathrin Specht¹, Julian Schimichowski¹, Runrid Fox-Kämper¹ ¹ILS- Research Institute for Regional and Urban Development

Symposium 12

P0057 Quantifying the effects of defective planning on pastures using urbanization and landscape indicators Ana-Maria Calotă¹, Ileana Pătru-Stupariu¹ ¹University of Bucharest

Symposium 13

P_8213 Identification of good-practice patterns in urban design for improved temperature regulation in warming climates Joanna Zawadzka¹, Ronald Corstanje¹, Jim Harris^{1 1}Cranfield University

P0025 Sustainable future scenarios for environmentally sustainable livelihoods in the Zanzibar Archipelago Rebecca Newman¹¹University of York

P0050 Landscape planning of the region Ekaterina Pozachenyuk¹, Irina Kalinchuk¹, Ekaterina Pizova¹¹V.I. Vernadsky Crimean Federal University

T0144 Statistical and configurationally relationships between landscape metrics and water quality parameters

Ali Jafari

T0272 Land management for climate change mitigation: afforestation vs. bioenergy plantations Jan Sandstad Næss¹, Otavio Cavalett¹, Bo Huang¹, Xiangping Hu¹, Francesco Cherubini¹ Industrial Ecology Programme, Norwegian University of Science and Technology

Symposium 16

P_0235 A portable indoor air detection box Chun-yuan Zhao¹, Wan-gui Zhou¹, Hao-wei Wang¹ ¹Institute of Urban Environment, Chinese Academy of Sciences

P0038 Hybrid Method for Landscape Quality assessment blending with Street Views and Artificial Intelligence Technology in Computer Vision-the case of the linear road landscape between Beijing and Tianjin in

Kun Zhang

P0152 The Democratization of Technology in Geoscientific Research Sarah Brown¹, Martin G. Evans¹, Claire S. Goulsbra¹, Emma Shuttleworth¹¹University of Manchester

Symposium 17

P0044 China needs more re-habitats than US-Japan developed countries in mega-cities Hongbing WANG¹, Yonghong HU²⁻³, Jun QIN^{3 1}College of Life Sciences, Shanghai Normal University ²Shanghai Chenshan Plant Science Research Centre, Chinese Academy of Sciences ³Shanghai Chenshan Botanical Garden

P0144 How landscape planning can benefit from computational algorithm; introduction of process mining approach Mahsa Bazrafshana¹, Paola Sturla^{2 1}Swiss Federal Research Institute for Forest, Snow and Landscape Research/WSL, 8903 Birmensdorf, Switzerland ²Politecnico di Milano, Department of Architecture and Urban Studies, Via Bonardi 3 20133 Milano, Italia

P0145 The impact of composition and configuration of urban green space on its cooling effect Majid Amanibeni

P0209 Transformations of the Corumbé stream: an analysis through the concept of Hemerobia Juliana Maria de Souza Freitas¹¹FAUUSP - Faculdade de Arquitetura e Urbanismo da Universidade de São Paul

T0056 The role of urban form to achieve greener and more permeable matrixes in high-density cities Patricia Mara Sanches¹, Eduardo Roberto Alexandrino¹, Demóstenes Ferreira da Silva Filho^{1 1}Luiz de Queiroz College of Agriculture - Forest Science Department

T340 The effect of configuration on urban heat through edge effects between patches: Multiple-scale assessment through high resolution thermal imaging

JINGLI YAN

Symposium 18

P_9073 Ecological footprint of country houses and their role in changes in suburbanized landscapes in central Russia Tatiana Trifonova¹, Karen Karapetian^{2 1}Lomonosov Moscow State University and Vladimir State University ²Vladimir State University

P0095 Evaluating temporal changes in landscape connectivity for Alouatta caraya (Primates: Atelidae) among forest fragments in Pampa biome, south Brazil Marcia Maria de Assis Jardim¹, Beatriz Terrones², Ricardo Aranha Ramos¹, Andreu Bonet^{2 1}*Museu de Ciências Naturais (MCN), Fundação Zoobotânica do Rio Grande do Sul (FZB-RS), Porto Alegre, RS, Brazil ²Department of Ecology, University of Alicante, Alicante*

P0154 Land-use change in oil palm dominated tropical landscapes - An agent-based model to explore ecological and socio-economic trade-offs Jan Salecker¹, Claudia Dislich^{1,2}, Elisabeth Hettig^{3,1}, Jann Lay^{3,1}, Katrin Meyer¹, Kerstin Wiegand^{1 1}University of Goettingen ²UFZ - Helmholtz Centre for Environmental Research ³GIGA German Institute of Global and Area Studies

Symposium 19

P_0236 Impacts of mining on net primary productivity of the vegetation: a case study of Shengli Coalfield Wan-gui Zhou¹, Chun-yuan Zhao¹, Ye-ning Wang¹, Hao-wei Wang¹¹Institute of Urban Environment, Chinese Academy of Sciences

P0019 Assessing urban expansion and its effects on dune recreational value. An insight into the **Mediterranean coast** Maria Laura Carranza¹, Mita Drius², Flavio Marzialetti¹, Maria Carla De Francesco¹, Angela Stanisci¹¹EnviX-Lab, Department of Bioscience and Territory, University of Molise ²National Research Council, Institute of Marine Sciences (CNR-ISMAR)

P0039 En route towards zero hunger in Africa: Optimizing the benefits of intercropping grain legumes to cereals Stefani Daryanto¹, Bojie Fu², Wnewu Zhao¹, Lixin Wang³, Pierre-André Jacinthe^{3 1}Beijing Normal University ²Chinese Academy of Sciences ³Indiana University Purdue University Indianapolis

P0060 Ecological Effects and Potential Risks of the Water Diversion Project in the Heihe River Basin Mengmeng Zhang¹¹Research Center for Eco-Environmental Sciences, Chinese Academy of Sciences

P0063 Resilience through synergies between agriculture and tourism for two contrasting trajectories in the Tyrolean Alps Georg Leitinger¹, Lisa Huber¹, Erich Tasser², Hannes Herrmann³, Rike Stotten^{3 1}University of Innsbruck, Department of Ecology ²Eurac Research, Institute for Alpine Environment ³University of Innsbruck, Department of Sociology

P0069 Meta-analysis approach to assess the effectiveness of contour tillage in reducing water erosion in China Lizhi Jia¹, Wenwu Zhao^{1 1}State Key Laboratory of Earth Surface Processes and Resource Ecology, Faculty of Geographical Science, Beijing Normal University, Beijing 100875, PR China

P0163 Mitigating the Conflicts Between Environmental, Economic and Social Benefits - Examining Ecosystem Services from an Ecological Wisdom Perspective Yi Luo¹, Bo Yang², Shujuan Li^{2 1}University of Florida ²University of Arizona

Symposium 20

P0054 Habitat Quality Modeling of Wild Sheep (Ovis orientalis) in Central parts of IRAN Using InVEST and MaxEnt Models Azita Rezvani¹, ShekoufehNematollahi¹, Sima Fakheran¹ Department of Natural Resources, Isfahan University of Technology

P0132 Grazing and fire on the reversibility and management of woody shrub encroachment: A modeling approach Junran Li¹, Guan Wang¹, Ravi Sujith^{2 1}The University of Tulsa, OK, USA ²Temple University, PA, USA

P0159 Investigate the impact of road traffic for bird monitoring in an urban park in central Iran Gilda Shahnaseri

Symposium 22

P0012 Commune land use planning in Cambodia: Concept, methodology and approaches Khu Bunnath¹ ¹Research and Development SBK (ADB/MLMUPC/CLUP Project

P0079 Collateral Values: The Natural Capital Created by Landscapes of War Todd Lookingbill¹, Peter Smallwood¹¹University of Richmond

P0142 Historical floras: a cultural heritage and a data source to detect past landscape features. A case study from late 19th century (Bologna, northern Italy) Giovanna Pezzi¹, Alessandro Alessandrini², Enrico Muzzi³, Fabrizio Buldrini^{1 1}Department of Biological, Geological and Environmental Sciences, Università di Bologna ²Istituto per i beni artistici, culturali e naturali - Regione Emilia-Romagna³Department of Agricultural and Food Sciences, Università di Bologna

P0181 The influence of land abandonment on disturbance regimes of forest ecosystems: a review Giulia Mantero¹, Donato Morresi¹, Renzo Motta¹, Raffaella Marzano¹, David Mladenoff², Matteo Garbarino¹ ¹Università di Torino (DISAFA) ²University of Wisconsin, Madison

P0197 The transition of the relationship between human and nature in Satoyama landscape in Japan. -**Project management for collaborative restoration of regional social-ecological system-** Hayato Hasegawa¹, Tomomi Sudo¹, Keitaro Ito¹¹Laboratory of Environmental Design, Department of Civil Engineering, Kyushu Institute of Technology

P0215 Effects of historical land use and land pattern changes on the landscape structure and its functioning – case studies from the middle-taiga upland plains of the southern Arkhangelsk region Elena Nagornaya¹¹Faculty of Geography, Lomonosov Moscow State University

T0399 The fast-paced expansion of dust source areas: A major threat changing the face of iranian southeastern arid landscapes

Hossein Moradi

T0023 Historic land-use and fire exclusion influence oak regeneration and mesophytic expansion Robert Scheller¹, Christopher Gerstle¹, Zachary Robbins¹, Louise Loudermilk^{2 1}North Carolina State University ²USDA Forest Service

T0070 Relations between nature conservation and land-use legacies in the Białowieża Forest (Poland): the influence on a landscape and its evolution Barbara Bożętka¹¹Nicolaus Copernicus University, Toruń, Poland

T0512 Landscape and forest legacies in the Czech Republic: how it was influenced by land use changes during the 20th century and protection for future Markéta Šantrůčková¹ Research Institute for Landscape and Ornamental Gardening

T0803 Spatial structure of forest plantations in the Araucanía region, Chile by means of landscape metrics, factor analysis and principal components Fernando Peña-Cortés¹, Cristian Vergara-Fernández¹, Francisco Aguilera-Benaventeb², Gonzalo Rebolledo^{1 1}Universidad Católica de Temuco. Laboratorio de Planificación Territorial ²Universidad de Alcalá

Symposium 24

P_0239 Social agriculture turns eco-social – case studies from the Southern Alps Sara Nicli¹, Stefan Zerbe¹, Sergio Angeli¹¹Free University of Bolzano

P0092 Co-designing insect-friendly farming systems – the project concept of FInAL Maria Busse¹, Felix Zoll¹, Rosemarie Siebert¹, Ulrich Stachow¹¹Leibniz Centre for Agricultural Landscape Research (ZALF)

P0191 Farmland contributions to urban green infrastructure Werner Rolf¹¹*Chair for Strategic Landscape Planning and Management, Technical University of Munich, Germany; Institute of Environmental Science and Geography, Land Science, University of Potsdam, Germany*

Symposium 26

P0020 Multitemporal NDVI classification of coastal dune habitats of central Italy with Sentinel 2 data Flavio Marzialetti¹, Maria Laura Carranza¹, Silvia Giulio², Marta Gaia Sperandii², Alicia Teresa Romario Acosta^{2 1}ENVIX-LAB, Dipartimento Di Bioscienze e Territorio, Università degli studi del Molise ²Dipartimento di Scienze, Università degli studi di Roma Tre

P0097 Influence of topography and vegetation dynamics on coffee sting bugs population across an altitudinal gradient in heterogeneous landscape Gladys Mosomtai¹, John Odindi², Tobias Landmann³, Elfatih Abdel-Rahman¹, Abdelmutalab Azrag¹, Régis Babin¹¹International Centre for Insect Physiology and Ecology ²School of Agricultural, Earth and Environment Sciences, University of KwaZulu-Natal ³Remote Sensing Solutions

P0115 Assessment of Monitoring of Coastal zone erosion by Airborne laser scanning system Sajjad Roshandel¹ ¹SCSC Laboratory of Xiamen university

P0126 Analysis of changes in forest habitat connectivity in the disaster damaged Sendai Bay area of northeast Japan Hidetake Hirayama¹ Mizuki Tomita² Keitarou Hara² ¹Graduate School of Tokyo University of Information Sciences ²Department of Informatics, Tokyo University of Information Sciences

P0182 Analysis of land surface phenology using densified Landsat 8 OLI – Sentinel 2 MSI time series: a case study for Kanivs'kyj Nature Reserve area, Ukraine

Daria Svidzinska

Symposium 27

P0011 Flowing Lives. Understanding landscape as a tool of social change and ecological coexistence. Claudia de Sas Trujillo, Juanita Leal Ochoa

P0013 Working with Natural Processes for flood control and nature restoration in Shiga, Japan Tsunao Watanabe¹, Katsue Fukamachi^{2 1}United Nations University/Senior Programme Coordinator ²Kyoto University/associate professor

T0872 Co-production within Working With Natural Processes (WWNP) Projects: lessons from Natural Flood Management projects in the England and Italy Chris Short¹, Fabio Carnelli², Chris Uttley³, John Hollis³, Silvia Mugnano^{2 1}University of Gloucestershire ²University of Milan-Bicocca ³Environment Agency **T0877** Incorporating farmer and local knowledge into the development of policies sympathetic to Working With Natural Processes Chris Short¹, Jess Neumann², Joanna Clark^{2 1}University of Gloucestershire ²University of Reading

Symposium 28

P0171 The effects of catastrophic wind disturbance and subsequent salvage logging on the species composition of seedlings, juveniles, and adults are still apparent more than 50 years after the event Junko Morimoto¹, Haruka Komatsu², Wataru Hotta², Satoshi N. Suzuki³, Toshiaki Owari^{3 1}Graduate School of Agriculture, Hokkaido University ²Faculty of Agriculture, Hokkaido University ³The University of Tokyo Chichibu Forest, Graduate School of Agricultural and Life Sciences, The University of Tokyo

Symposium 29

P0190 An innovative governance practice to face the Anthropocene challenges in the Alpine area: the activity of EUSALP AG7 regarding the development of Green Infrastructure

Serena D'Ambrogi¹, Alessandro Gretter², Luisa Pedrazzini³, Maria Quarta⁴, Tina Trampuš⁵, Michaela Küenzl⁶ Elena Guella^{7 1}ISPRA, ²Fondazione Edmund Mach (Italy), Institute of Geography University of Innsbruck (Austria), FAMA University of Trento (Italy), ³Regione Lombardia, ⁴Regione Piamonte, ⁵Institute of the Republic of Slovenia for Nature Conservation, ⁶Bavarian State Ministry of the Environment and Consumer Protection, ⁷Provincia Autonoma di Trento

Symposium 30

P0014 Effects of semi-natural habitats on the abundance and distribution of insect pollinators in sunflower fields in Hungary Károly Lajos¹, Áron Bihaly¹, Miklós Sárospataki^{1 1}Szent István University, Department of Zoology and Animal Ecology

P0091 Identifying landscape structures to enhance wild bee diversity in agricultural areas Sophie Kratschmer¹, Esther Ockermüller¹, Johann Neumayer¹, Christa Hainz-Renetzeder², Kathrin Pascher³ ¹Institute for Integrative Nature Conservation Research, University of Natural Resources and Life Science (BOKU), Vienna, Austria ²Institute of Landscape Development, Recreation and Conservation Planning (ILEN), University of Natural Resources and Life Sciences (BOKU), Vienna, Austria ³Institute of Zoology, University of Natural Resources and Life Sciences (BOKU), Vienna, Austria

P0107 Creating a spatially and temporally-explicit model of floral resources for pollinators in the agricultural landscape of Central New York, USA Kevin Li¹, Aagon Iverson^{2 1}University of Goettingen ²Cornell University

P0168 A comparative landscape genetic approach to assessing landscape effects on agricultural native bees in Alberta, Canada Celia Hein¹, Cameron Carlyle², Jessamyn Manson³, Paul Galpern⁴, Helene Wagner¹ ¹University of Toronto Mississauga ²University of Alberta ³University of Virginia ⁴University of Calgary Symposium 31

P0139 Assessing the delivery of ecosystem services in a climate change context: using ecological reasonable indicators Laura Basconi¹¹Ca' Foscari University, Venice

P0157 Landscape Ecological Exhibition Experience Using Tidal-flat Biocultural Resources Sun-Kee Hong¹, Yong-Tae Won¹, Kyong-A Lee¹¹ Mokpo National University

Symposium 35

P0037 Urban green areas for the enhancement of ecosystem services and human well-being: the case study of Turin (Italy) Enrico Pomatto¹, Luca Battisti¹, Federica Larcher¹¹Department of Agricultural, Forest and Food Sciences, University of Turin

P0087 Smart Green City in China: a New Agenda for Urbanization Feng Zhen¹¹Nanjing university

P0113 Linking the urban health to the quality of the blue infrastructure: a proof of concept for understanding the environmental dimension of antibiotic resistance Ileana Pătru-Stupariu¹, Mariana-Carmen Chifiriuc¹, Luminița Măruțescu¹, Mihai-Sorin Stupariu¹ University of Bucharest

P0156 Landscape ecology - an evolutionary analysis of the design practice. Caroline Ferreira Fernandes¹, Luis Pedro de Mello César¹¹UnB - University of Brasília

Symposium 38

P0065 Effects of land use on stream water quality: How do landscape composition metrics influence predictions?

Linda Staponites

P0111 Visual models as predictive tools for assessing future ecological landscapes and supporting management decisions: validation vs. reality Liat Hadar Ben-Asher¹, Daniel E. Orenstein², Yohay Carmel², Yagil Osem^{3 1}Ramat Hanadiv & The Technion - Israel Institute of Technology ²Technion - Israel Institute of Technology ³Agricultural Research Organization, Volcani Center

P0114 3D printing of landscapes: from technical advances to expectations of end-users Mihai-Sorin Stupariu¹, Andrei Dumitriu¹, Ileana Pătru-Stupariu¹, Christine Fürst^{2 1}University of Bucharest ²Martin Luther University Halle-Wittenberg

Symposium 39

P0090 Exploring the potentialities of a new integrated system of grey, green and blue infrastructures for improving flood protection and wastewater remediation Daniele Masseroni¹, Marco Callerio², Gian Battista Bischetti¹¹Dipartimento di Scienze Agrarie ed Ambientali, Università degli Studi di Milano ²CAP Holding Ltd

P0094 Linking natural and social capital through green infrastructures to foster urban well-being Donatella Valente¹, Maria Rita Pasimeni¹, Irene Petrosillo¹, Giovanni Zurlini¹¹Lab. of Landscape Ecology, Dept. of Biological and Environmental Sciences and Technologies, University of Salento

P0122 Providing ecosystem services through urban forestation planning – A green infrastructure approach for the metropolitan city of Sao Paulo, Brazil Cleandho M. de Souza¹, Laís Padilha Leite¹, Paulo Renato Mesquita Pellegrino¹¹University of Sao Paulo

P0151 Assessing Mismatches in the Provision of Urban Ecosystem Services: a Methodological Approach to Support the Design of Green Infrastructure - Maria Susana Orta Ortiz¹, Davide Geneletti¹¹University of Trento, Department of Environmental, Civil and Mechanical Engineering

P0203 Oxygen to Human. Introducing an advanced natural approach in landscape ecology design Olga Beatrice Carcassi¹, Andrea Giglio¹, Stefano Gomarasca², Ingrid Paoletti¹¹*Politecnico di Milano* ₂*Università degli Studi di Milano*

T0653 Urban ecological design in the era of the Anthropocene: a process of landscape reclamation Eleni Stefania Kalapoda¹¹Architect Engineer NTUA, Department of Architecture, National Technical University of Athens, Greece

Symposium 40

P0024 Land use and climate interactions and their impacts on beekeeping livelihoods in the taita hills Kenya Rebecca Newman¹, Robert Marchant¹, Charis Enns², Claudia Capitani^{3 1}University of York ²University of Sheffield ³EU Joint Research Commission

P0077 Social-Ecological Beekeeping Units: Approaching bees as natural resource and component of human well-being in two different geographical sites in Galicia (NW Spain). Emilio R. Diaz-Varela¹, Maria Amparo Ferreira-Golpe¹, Ana Isabel Garcia-Arias¹ ¹ECOAGRASOC - University of Santiago de Compostela

P0085 An agent-based model to assess the effects of deforestation and landscape changes on pollination networks Danilo Boscolo¹, Adrian C. Newton², Patricia Alves Ferreira¹, Luciano E. Lopes³, Paul Evans² ¹University of São Paulo ²Faculty of Science and Technology, Bournemouth University ³Federal University of São Carlos

P0089 Estimating effects of changes in human disturbance regime on honey production using native honey bee at landscape scale in tropical forests of Siem Reap Province, Cambodia. Yasushi Mitsuda¹, Ryoko Hirata¹ ¹University of Miyazaki

Symposium 42

P_0227 Survey on community livelihoods and landscape change along the Nzhelele and Levubu river catchments in the Limpopo Province, South Africa

Walter Musakwa¹, Shuai Wang², Fangli Wei², Lerato Malapane³, Eric Mashimbye⁴, Sydney Mavengahama⁵ ¹Department of Town and Regional Planning, University of Johannebsurg,²Beijing Normal University, ³University of Johannesburg, ⁴Stellenbosch University, ⁵North West University,

P_9075 Flood hazard at coastal regions: Change detection and dominant influencing factors identification Qi Mao¹, Jian Peng¹, Yanglin Wang¹¹*Peking University*

P0033 Landscape Dynamics Typology Tool (LDTtool) – A new way to assess landscape dynamics Rui Machado¹, Sérgio Godinho¹, Janez Pirnat², Nuno Neves^{3,4}, Pedro Santos^{4 1}ICAAM - Instituto de Ciências Agrárias e Ambientais Mediterrânicas; Universidade de Évora,²Biotechnical Faculty, Department for Forestry and Renewable Forest Resources, Universtity of Ljubljana,³e-GEO, Research Centre for Geography and Regional Planning, Faculdade de Ciências Sociais e Humanas, Universidade Nova de Lisboa, ⁴Departamento de Paisagem, Ambiente e Ordenamento, Escola de Ciências e Tecnologia, Instituto de Ciências Agrárias e Ambientais Mediterrânicas, Instituto de Investigação e Formação Avançada, Universidade de Évora

P0206 Time-series Change of Ecological Services at the Area of Complex Earthquake Disasters by Analysis using InVEST

Minghui Tang¹, Naoko Fujita² ¹Kyushu University, ²University of Tsukuba

Symposium 43

P0004Sustainable landscape planning and development pattern based on Internet of Things Shuanning Zheng¹, Rencai Dong^{1b1}Institute of Urban Environment, Chinese Academy of Sciences

P0183 The Isar-Plan: Design of a socio-ecologically resilient waterscape through polycentrism and living labs

Juliette Genevieve Crescentia Martin¹, Aude Zingraff-Hamed², Gerd Lupp¹, JoAnne Linneroth-Bayer¹, Stephan Pauleit^{2 1}International Institute for Applied System Analysis (IIASA), Risk and Resilience Program, ²Technical University of Munich, Chair for Strategic Landscape Planning and Management

T0045 Shaping Human Behavior, Saving Forest Genetic Resources: The Case of Forest Landscape in the Philippines

Adriane Tobias

T0333 Place attachment through interaction with urban green space: a cross-cultural study Mahsa Bazrafshan¹, Felix Kienast¹¹Swiss Federal Research Institute for Forest, Snow and Landscape Research/WSL, 8903 Birmensdorf, Switzerland

T0868 Territorial fragilities in Italy. Which role for the landscape design Lavinia Maria Dondi

T0576 Analysis of the perceived preference for different landscape features

Henry Ojobo

Symposium 45

P_8178 Spreading patterns of breeding birds in the urban woods of Nagoya City, Japan, Hiroshi Hashimoto¹

Symposium 46

1

P0121 Effects of colonisation on an Indigenous landscape in southeastern Australia

Aedeen Cremin¹, Peter Bindon² ¹Australasian Society for Historical Archaeology, ²Australian Ethnographic Institute

T0684 Antica Trasversale Sicula's project: an interdisciplinary approach for the reconstruction of the transhumance road system and the "victims of the Anthropocene"

Giuseppe Labisi

Symposium 47

T_1002 Ecosystem Services Changes between 2000 and 2015 in the Loess Plateau, China Dan Wu, Naifeng Lin

T0351 Carbon Quantification in a Mining Forest towards Valuing Ecosystem Services

Elenita Racelis¹, Diomedes Racelis^{2 1}TREES, College of Forestry and Natural Resources, University of the Philippines Los Banos, ²IRNR, College of Forestry and Natural Resources, University of the Philippines Los Banos

Symposium 48

P0068 Soil moisture decline following the plantation of Robinia pseudoacacia forests: Evidence from the Loess Plateau

Haibin Liang¹, Zongshan Li¹¹Research Center for Eco-Environmental Sciences, Chinese Academy of Sciences

P0192 Socio-ecological perspective on prioritising semi-natural grassland restoration sites and actions: the experience of LIFE project GrassLIFE (Latvia)

Solvita Rūsiņa¹, Ainārs Auniņš², Andrejs Briedis³, Lauma Gustiņa¹, Inga Račinska³, Baiba Strazdiņa^{3 1}Faculty of Geography and Earth Sciences, University of Latvia, ²Faculty of Biology, University of Latvia, ³Latvian Fund for Nature

Symposium 49

P0187bDesigning soil in the Antropocene Era: Territorial upgrade through the reinterpretation of "soil consumption" in the framework of landscape resilience

Vittoria Mencarini¹, Luca Emanueli¹, Gianni Lobosco¹, Massimo Tondello¹¹University of Ferrara, Department of Architecture - IDAUP International Research Doctorate in Architecture and Urban Planning - PhD Student Symposium 50

T0450 Simulating ecosystem services re-distribution under ecosystem-services-based mitigation programs in a landscape subject to urban expansion

Francesco Accatino

P_0225 An Integrated Geographic Information System for the conservation of biodiversity on Mediterranean coastal dunes. The case of CALLIOPE (LIFE17-NAT_IT_000565)

Maria Laura Carranza¹, Ludovico Frate¹, Irene Prisco¹, Flavio Marzialetti¹, Angela Stansici¹, Maria Carla Di Francesco¹ ¹University of Molise/ Dip BiT/ EnvixLab

P_8189 Wetlands changes in the landscape of lowlands and uplands of the Czech Republic over the last 180 years.

Pavel Richter¹, Tomáš Fojtík¹, Jan Skaloš² ¹T. G. Masaryk Water Research Institute, public research institution, Branch of Water Protection and Informatics, Podbabská 2582/30, Prague 160 00, Czech Republic, ²Czech University of Life Sciences, Faculty of Environmental Sciences, Kamýcká 1176, Prague 165 21, Czech Republic

P0096 Utilization of mangroves in Grand-Popo District, a hotspot of mangroves in Benin, West-Africa Constant Gnansounou¹, Mireille Toyi², Valère Salako¹, Oscar Ahossou², Jean Didier Akpona¹, Achille Assogbadjo^{2 1}Laboratoire de Biomathématiques et d'Estimations Forestières, ²Laboratory of Applied Ecology

P0100 Spatial and temporal transformation of radioactive contamination of agroecosystems during post-Chernobyl period

Valentin Yatsukhno¹, Nikolai Tsybulko^{2 1}Belarusian State Untversity. Landscape Ecology Lab.,²Institute of Soil Science and Agrochemistry

P0118 On the distribution of soil C, N, P in the salination-affected plant communities of the Yellow River Delta, China

Shuying Jiao¹, Junran Li², Yongqiang Li¹, Ye Li¹, Zixu Zhang¹, Baishu Kong¹

¹College of Resources and Environment, National Engineering Laboratory for Efficient Utilization of Soil and Fertilizer Resources, Shandong Agricultural University, Tai'an, Shandong 271018, China, ²Department of Geosciences, the University of Tulsa, Tulsa, OK 74104

P0123 Demo-genetic modeling of the effect of forest fragmentation on plant population viability: parameterizing a HexSim model with 10 years of field data

Adam Hadley¹, Madeleine Oman¹, Matthew Betts², Helene Wagner¹

¹University of Toronto

²Oregon State University

T0021 The effects of landscape pattern evolution in Liaohe estuary to changes on water quality Jing Kang

T0302A model study of terraced riverbeds as novel ecosystems

Hezi Yizhaq¹, Moshe Shachak¹, Ehud Meron¹

¹Ben Gurion University

Symposium 51

P0112 Population mechanistic models allow the identification of priority areas for restoration in Mediterranean pine forest landscapes affected by different fire regimes

Susana Suárez-Seoane¹, Jose Manuel Fernández-Guisuraga¹, Víctor Fernández-García², Angela Taboada², Elena Marcos², Leonor Calvo^{2 1}University of León,²Area of Ecology, Faculty of Biological and Environmental Sciences, 24071 León

P0199 Integrated Biodiversity Conservation and Carbon Sequestration in the Changing Environment (IBC-CARBON)

Anu Akujärvi¹, Irina Bergström¹, Martin Forsius¹, Francesco Minunno², Annikki Mäkelä², Risto K. Heikkinen¹ ¹Finnish Environment Institute,²University of Helsinki

T0254 Fire driven changes in gallery forests communities in northern South America.

Dolors Armenteras¹, Maria Constanza Meza Elizalde¹, Tania Marisol Gonzalez Delgado¹¹Universidad Nacional de Colombia

Symposium 52

P003 From urban sprawl to compact green cities – how much do we know, how much do we agree? Martina Artmann

Symposium 53

P0047vLand Sharing Initiative for preservation of traditional cultural landscapes

Iztok Erjavec¹, Klemen Risto Bizjak¹¹Institute InTeRCeR - Institute for Sustanable Development and Holistic Solutions

P0101 Agroecology and policy instruments for sustainable multifunctional agricultural landscapes Jeff Norville¹, Floriane Colas², Corentin Barbu³, Vincent Martinet¹¹/INRA (Institut national de la recherche agronomique), UMR210 Economie Publique, ²UMR SADAPT, INRA, AgroParisTech, Université Paris-Saclay, ³INRA UMR211 Agronomie

P0137 Social innovation as a driving force supporting revival of traditional farming in UNESCO site Vlkolinec, Slovakia

Maria Kozova¹, Martin Spacek², Mariana Melnykovych³, Tatiana Kluvankova⁴, Elena Górriz Mifsud³, Valentino Marini Govigli^{3 1}Catholic University in Ruzomberok, ²CETIP Network s.r.o.,³European Forest Institute (EFIMED),⁴Slovak Academy of Sciences, Institute of Forest Ecology

Symposium 55

P0102 A mixed-methods approach to historical-ecological analysis of pre-Soviet, Soviet and post-Soviet steppe landscape transformations. A case study from southern Ukraine

Maria Zachwatowicz¹, Brian Kuns², Ivan Moysiyenko³, Barbara Sudnik-Wójcikowska¹, Polina Dayneko³, Mats Widgren^{2 1}University of Warsaw, Faculty of Biology, ²Stockholm University, Department of Human Geography, ³Kherson State University, Department of Botany

P0162 Ecological Transformation in Institutional Landscapes: from Savannah Grassland to Urban Forest Ecosystem at JKUAT, Kenya

Caleb Toroitich¹, Mugwima Njuguna¹, Dennis Karanja¹¹Jomo Kenyatta University of Agriculture and Technology

P0194 Identifying drivers of agricultural marginality through remote sensing and statistical analysis Davide Longato

P0207 Assessing landscape perception differences of agricultural landscapes using Google Street View and panoramic photographs

Daria Sikorska^{1,2}, Piotr Sikorski², Jarosław Chormański²

¹European Regional Centre for Ecohydrology of the Polish Academy Of Sciences, ²Warsaw University of Life Sciences - SGGW

P0218 Combining models with socio-ecological studies for understanding the future of agricultural landscapes in Central Europe, and options for NBS implementations.

Kinga Krauze¹, Katarzyna Izydorczyk¹, Renata Wlodarczyk-Marciniak¹, Wojciech Fratczak²

¹European Regional Centre for Ecohydrology PAS,²Urzad Marszalkowski w Lodzi

Symposium 56

P0224 Risk evaluation for Brazilian Spotted Fever occurrence in the Metropolitan Region of São Paulo. Claudia Araujo Scinachi¹, Gabriela Takeda², Luís Filipe Mucci², Adriano Pinter^{2 1} Faculdade de Saúde Pública,² Superintendência de Controle de Endemias

T0931 Matrix type and patch size as drivers of avian-cross habitat spillover

Carolina Montealegre-Talero¹, Andrea Larissa Boesing¹, Jean Paul Metzger¹ ¹Department of Ecology, University of São Paulo

Symposium 57

P0071Evaluation of Biodiversity and Ecosystem Services of Open Space for Green Infrastructure Planning Shiori Takahashi¹, Jun Nishihiro^{2 1}/*DEA Consultants, Inc.,* ²*Toho University*

P0175 Evaluation of flood exposure risk using anticipated inundation area map and land use map in Japan.

Yota Imai

Symposium 58

P0110 Anthropocene concept of urban environment: integrative assessment of depletion and degradation of natural forest and biodiversity to the benefit of city landscape

Christian Toochi EGBUCHE

P0117 Spectral indices for understanding green infrastructures – case study Bucharest Romania Ana-Maria Popa¹, Cristian Iojă², Mihai Niță², Gabriel Vânău², Ionuț Șandric¹

¹Faculty of Geography, University of Bucharest, ²Centre for Environmental Research and Impact Studies, University of Bucharest

T0137 Methods for monitoring patterns of urbanisation: How suitable is Shannon's entropy as a measure of urban sprawl?

Jochen Jaeger

T0483 Sustainable Urban Transitions for Coastal Indian cities

Navara A

Symposium 59

P0169 Conceptual framework and uncertainty analysis for large-scale, species-agnostic models of landscape connectivity: the case study of Alberta, Canada

Ronan Marrec¹, Hossam Abdel Moniem², Majid Iravani³, Branko Hricko³, Jahan Kariyeva³, Helene Wagner¹ ¹EDYSAN, UMR 7058 CNRS-UPJV, ²University of Toronto, ³Alberta Biodiversity Monitoring Institute, University of Alberta

P0180 A SWOT analysis of the ecosystem services at the local scale in specific protected area – Vlkolínec (Slovakia)

Eva Pauditšová¹, Eva Pauditsova¹, Maria Kozova², Ingrid Krajnakova¹ Faculty of Natural Sciences, Comenius University in Bratislava, Dept. of Landscape Ecology, ²Catholic University in Ruzomberok, Faculty of Education

P0188 Ecological network in spatial planning in the countries of the Carpathians

István Valánszki¹, Krisztina Filep-Kovács¹, László Kollányi¹, Gabriella Nagy², Klaudia Máté¹, Ágnes Sallay¹ ¹Szent István University, Faculty of Landscape Architecture and Urbanism, Department of Landscape Planning and Regional Development, ²CEEweb for Biodiversity

T_9011 Stochastic geometry and graph-based modeling of agricultural landscapes: towards better understanding of population dynamics in biological control

Patrizia Zamberletti¹, Julien Papaix¹, Edith Gabriel², Thomas Opitz¹¹INRA, BioSP, ²Université Avignon

T0244 Mapping ecological connectivity in the European Alps

Rachel Luethi¹, Rudolf Haller¹, Irena Bertoncelj², Yann Kohler³, Aleš Poljanec⁴, Franziska Pöpperl⁵ ¹Swiss National Park, ²Agricultural Institute of Slovenia, ³ALPARC, ⁴Slovenia Forest Service, ⁵National Park Kalkalpen

T0505 Coming back home: recolonization of abandoned dens by crested porcupines and Eurasian badgers after wood-cutting and riparian vegetation mowing events

Emiliano Mori¹, Giacomo Assandri²¹Università degli Studi di Siena, ²Department of Earth and Environmental Sciences, University of Pavia

T0708 Location of Biological Corridor of Fragmented Habitat by Roads and its Effect Evaluation on the Giant Panda Migration Based on Agent Based Model——Case Study of the Wolong Natural Reserve in Chi Dihua li

Symposium 65

PXX99 Getting out in the field: learning through experience in an unfamiliar landscape

Annelies Van Caenegem¹, Isabel Loupa Ramos², Maria da Graça Saraiva², Veerle Van Eetvelde¹ ¹Ghent University – Department of Geography, ²University of Lisbon - Instituto Superior Técnico Lisboa

P0084 From Rochester to Malmö: An international cross-institutional urban ecology course Elizabeth Hane¹, Karl Korfmacher¹ *Rochester Institute of Technology*

P0134 Perceiving landscape as a special place through total immersive experiences. Annastella Gambini¹, Serena Ciulla¹¹UNIMIB

P0146 Landscapemetrics: introducing a new R tool to characterise landscapes Maximillian Hesselbarth¹, Marco Sciaini¹, Jakub Nowosad², Sebastian Hanss^{1 1} University of Gottingen; ²Adam Mickiewicz University

P0184 In search of Nature: Teaching ecosystem services concept into primary school

Martina Fava¹, Claudia Canedoli², Emilio Padoa-Schioppa^{2 1}Department of Human Sciences for Education University Milano Bicocca, ²Department of Earth and Environmental science, University of Milano-Bicocca

P0234 Mobartech: experiencing local heritage and cultural landscape in a Unesco site.

Franca Zuccoli¹, Valeria Pecorelli¹, Alessandra De Nicola¹¹University of Milano Bicocca

T0369 Supporting learning on the ecosystem services approach through role playing game simulation in secondary schools

Elena Gissi¹, Mattias Gaglio², Elisa Anna Fano^{2 1}Iuav University of Venice,²University of Ferrara Symposium 70

P0130 Exploring the joint application of seascape ecology, food-web modeling and ecosystem services for the implementation of the Water Framework directive in the Venice lagoon (Italy)

Silvia Rova¹, Marco Anelli Monti¹, Fabio Pranovi¹ ¹Environmental Sciences, Informatics and Statistics Dept., University Ca' Foscari of Venice

P0165 Assessing the delivery of ecosystem services in a climate change context: using ecological reasonable indicators

Laura Basconi¹ ¹Ca' Foscari University

P0217 Landscape study of "Utrish" reserve marine area

Polina Makalova¹¹Lomonosov Moscow State University

Symposium 71

P0149 Abundance of submerged aquatic vegetation and water quality as drivers of waterfowl distribution across an oligohaline bay and coastal wetland system

Carly Sibilia¹, Lauren Mowbray², Chad Boyce³, Jesus Aguirre Gutierrez¹, Yadvinder Malhi¹¹University of Oxford School of Geography and the Environment, ²U.S. Fish and Wildlife Service, Back Bay National Wildlife Refuge, ³Virginia Department of Game and Inland Fisheries

T0721 Maintaining longleaf pine habitat for red-cockaded woodpeckers under climate change

Melissa Lucash¹, Paul Pettus¹, Robert Scheller² *Portland State University*, *North Carolina State University* Symposium 72

P0136 Landscape restoration based on ecosystem services and historical recollections after the Great East Japan Earthquake of 2011

Keitaru Hara

P_8220 Fluvial Morphotypes for Basin Planning

Alexander Palummo

P0076 Significance of spatial interactions between patches of ecosystems with different ecological maturity and spatial position in the functioning of the landscape

Pilar Martín de Agar¹, Adrian Lazaro Lobo², Carlos L. De Pablo¹

¹Departament of Biodiversity, ecology and evolution. Complutense University of Madrid, ²Mississippi State University

Symposium 74

P0017 Let's Democratize Drones! Using the Ryze Tello Drone as a Tool for Ecological Farm Design & Landscape Ecology Research

Jabez Joshua Flores¹, Ara Kathleen Bagunu²

¹School of Environmental Science and Management, University of the Philippines Los Banos, ²Permaculture Research PH

P0026 Enhancing coping mechanisms to hydrometeorological hazards of Manamoc Island, Cuyo, Palawan, Philippines

Mylene Martinez¹, Inocencio Jr. Buot² ¹University of the Philippines Los Banos, ²Institute of Biological Sciences, College of Arts and Sciences, University of the Philippines Los

P0040 Finding potentially suitable sites for restoring endangered lily (Lilium japonicum) in Ishima island, Tokushima, Japan

Yuichi Nada¹, Naoki Iiyama², Masako Watanabe², Mahito Kamada¹

¹Department of Civil and Environmental Engineering, Graduate School of Advanced Technology and Science, Tokushima University, ²Research Center for Management of Disaster and Environment, Tokushima University

P0041 Local festival as a key for sustaining coastal pine forest of biocultural landscape

Fumika Asanami¹, Mahito Kamada¹ ¹Department of Civil and Environmental Engineering, Graduate School of Advanced Technology and Science, Tokushima University

P0062 Threshold interactions in socio-ecological systems across spatial scales. Rural landscape development in Poland.

Renata Włodarczyk-Marciniak¹, Kinga Krauze¹, Piotr Frankiewicz²

¹European Regional Centre for Ecohydrology of the Polish Academy of Sciences, ²Department of Applied Ecology, Faculty of Biology and Environmental Protection, University of Lodz

P0119 Ecological restoration of a quarry and spiritual landscapes in motion for a Buddhist monastery Gianluigi Pirrera¹, Carla Freccero²

¹A.I.P.I.N. (Associazione Italiana per l'Ingegneria Naturalistica), ²Associazione Sangha Onlus

P0173 Ritual plant utilization in Balinese ceremonial facilities

Made Pradnyan Dana Natawiguna¹, Furuya Katsunori² ¹Bogor Agricultural University, ² Graduate School of Horticulture Chiba University

P0208 Evaluation of Bio-Cultural Landscape in Tsushima Island, Nagasaki, Japan Hideki Kobayashi¹, Naoko Fujita^{2 1}*Kyushu University,*²*University of Tsukuba*

T0486 Bio-cultural landscape values as perceived at community level – a case of disappearing steppe landscapes, southern Ukraine

Maria Zachwatowicz¹, Brian Kuns², Ivan Moysiyenko³, Mykola Homanyuk³, Polina Dayneko³, Mats Widgren² ¹University of Warsaw, Faculty of Biology, ²Stockholm University, Department of Human Geography, ³Kherson State University, Department of Botany

Session Biodiversity Conservation

T0931 Matrix type and patch size as drivers of avian-cross habitat spillover

Carolina Montealegre-Talero¹, Andrea Larissa Boesing¹, Jean Paul Metzger¹ ¹Department of Ecology, University of São Paulo

Open Session Poster

P_0232 Identification of transport pathways and potential sources of PM2.5 in Panjin dring 2015 Fei Chen

P_0233 Evaluation the Role of Urban Green Spaces and Urban Open Spaces on decrease of Noise pollution: A landscape ecology approach

Maryam Hatami¹, Abolfazl Jamali ¹Abangah co.

P0021 The expressing efficiency of landscape indices on mangrove heath status monitoring in Coastal mangrove wetlands

Fang Li^{1 1}National Marine Environment Monitoring Center

P0056 Noise level and water availability drive resident and migratory bird species richness within a Brazilian megacity

Karlla Vanessa de Camargo Barbosa¹, Amanda D. Rodewald², Milton Cezar Ribeiro³, Alex E. Jahn⁴ ¹Universidade Estadual Paulista, ²Cornell Lab of Ornithology and Department of Natural Resources, Cornell University, ³Departamento de Ecologia, Laboratório de Ecologia Espacial e Conservação (LEEC), Rio Claro, ⁴Environmental Resilience Institute, Indiana University

P0067 Conceptual patterns of movement by birds between habitat patches in forest landscape Ryoko Hirata¹, Satoshi Ito¹, Yasushi Mitsuda¹ ¹University of Miyazaki

P0078 A comprehensive assessment of the aesthetic quality of urban riparian landscapes Na Zhang¹, Xin Wang¹, Xiaorou Zheng^{1 1}University of Chinese Academy of Sciences

P0131 Effect of variation in habitat selection and gut passage time on seed dispersal in a fragmented landscape in Costa Rica

Luis Antonio Arias Medellín¹, Adam Hadley¹, Sarah Frey², Matthew Betts², Helene Wagner¹ ¹University of Toronto Mississauga, ²Oregon State University

P0141 Designing ecological networks using focal species: area-limited vs dispersal-limited species Olivia Dondina¹, Valerio Orioli¹, Luciano Bani¹¹University of Milano-Bicocca

P0143 Effects of unplanned occupation and Brazilian legislation on Atlantic Forest conservation in an urban matrix

Elisa Hardt¹, Thais Martins Issii¹, Amanda Caetano Romero¹, Erico Fernando Lopes Pereira-Silva² ¹Federal University of São Paulo – UNIFESP Department of Environmental Sciences, ²University of São Paulo – USP Department of Ecology

P0148 Characterizing patterns and drivers of seasonal elevational movement of birds using citizen science data

Mao-Ning Tuanmu¹, Chie-Jen Ko², Ya-Jung Lu¹, Chia Hsieh¹, Pei-Yu Tsai¹ ¹Biodiversity Research Center, Academia Sinica, ²Endemic Species Research Institute

P0164 Improving water retention in urban setting by ecohydrological segmentation: case study from Czechia

Pavel Raška¹, Martin Dolejš¹¹Department of Geography, Faculty of Science, J. E. Purkyně in Ústí nad Labem, Czech Republic

P0172 Does grizzly bear habitat quality reflect biodiversity and the provision of ecosystem services in western Canada?

Majid Iravani¹, Jerome Cranston¹, Amy Nixon¹, Tom Habib¹, Carrie Selin¹ ¹Alberta Biodiversity Monitoring Institute, University of Alberta, Canada

P0176 The rural landscape of "Val di Non" (Trentino - Northern Italy): storytelling, images and design of places

Michele Odorizzi¹ ¹University of Trento

P0186 Tourism Village as One Effort of Community-based Environmental Conservation Education Ray March Syahadat¹, Ismail Saleh², Priambudi Trie Putra¹, Cici Nurfatimah¹, Rina DwicaDesyana³ ¹Department of Landscape Architecture, National Institute of Science and Technology, ²Department of

Agrotechnology Department, Swadaya Gunung Jati University, ³Indonesian Society of Landscape Architects P0205 Cultural ecosystem services in an urban park: the case of Parco Nord (Milan) in integrating scientific

research with management Claudia Canedoli¹, Luca Mazzini¹, Emilio Padoa-Schioppa^{1 1}Department of Earth and Environmental sciences, University of Milano-Bicocca

P0223 Effect of landscape configuration on the community structure of waterbird in a conservation gradient of western south coast of Cuba

Susana Aguilar¹, Lourdes Mugica², Martin Acosta², Karen Aguilar³, Rodolfo Castro⁴, Lilian Tonelli¹ ¹Universidade Federal do Paraná, Setor de Ciências Biológicas, ²Havana University, Faculty of Biology, ³Havana University, Faculty of Geography, ⁴National Institute of Agricultural Sciences

P_8185 Within-community beta-diversity of breeding birds driven by environmental factors Chia Hsieh¹ ¹Biodiversity Research Center, Academia Sinica, Taiwan

P0177 Relationship between historical land use and the current state of soils in agrosilvopastoral systems in Southwest Spain Judit Rubio-Delgado¹, Schnabel Susanne², Alvaro Gomez-Gutierrez², ¹INDEHESA, Forest Research group, University of Estremadura, ²INTERRA,, Geoenviromental Research Group, University of Estremadura

P_0185 Within-community beta-diversity of breeding birds driven by environmental factors Chia Hsieh¹, Mao-Ning Tuanmu¹ ¹Biodiversity Research Center, Academia Sinica

LIST OF PARALLEL SYMPOSIA AND SESSIONS

Symposium 01 - Disappearing snow and altered ecosystems: Observations, experiments, and outcomes. Brian Buma Day Thursday 4th Room U6-1a

Symposium 02 - From conservation priority area to ecological security pattern. Jian Peng, Jeroen Meersmans Day Tuesday 2th Room U6-1c

Symposium 03 - Integrating food systems into landscape research. Maria Garcia-Martin, Tobias Plieninger, Mario Torralba *Day Thursday* 4th *Room U6-07*

Symposium 04 - Reconstructing past landscapes to simulate future sustainable scenarios through multidisciplinary approaches. Rebecca Kariuki, Colin Courtney-Mustaphi, Claudia Capitani Day Thursday 4th Room U6-1d

Symposium 05 - The ecological role of sound in terrestrial and aquatic landscapes: theories, methods and application of ecoacoustics. Almo Farina, Susan Fuller, Sandra Muller, Alice Eldridge, Gianni Pavan Day Thursday 4th Room U6-1b

Symposium 07 - Anthropocene or Urbanocene? The need of a new theory of global sustainability, including urban metabolism. Massimo Palme, Luis Inostroza, Daniele La Rosa *Day Friday 5th Room U6-1c*

Symposium 08 - Towards a 'traits' framework that is both ecologically and socio-culturally relevant: Functional traits beyond life history characteristics. Join a discussion on theory and application. Erik Andersson, Dagmar Haase, Timon McPhearson, Johannes Langemeyer Day Tuesday 2th Room U6-1d

Symposium 09 - Scoping with future challenges in mountain landscapes. Uta Schirpke, Ulrike Tappeiner, Georg Leitinger *Day Tuesday 2th Room U6-04 Aula Martini*

Symposium 10 - Using landscape simulation models to help balance conflicting goals in a changing forest: from timber production to carbon sequestration and biodiversity conservation. Anouschka Hof, Miguel Montoro Girona, Caren Dymond *Day Tuesday 2th Room U6-03*

Symposium 11 - From urban agriculture to edible cities – challenges and chances for approaching sustainable urban socio-ecological systems. Martina Artmann, Jan Vávra, Rommel Marius Day Tuesday 2th Room U6-08

Symposium 12 - Landscape resilience and ecological governance in Anthropocene. Yangfan Li, Yi Li Day Thursday 4th Room U6-08

Symposium 13 - Addressing the challenges of the Anthropocene with strategic planning: novel ways to couple ecological sciences and territorial governance. Hersperger Anna M., Grădinaru Simona R., Pierri Daunt Beatriz Day Tuesday 2th Room U6-07

Symposium 14 - Linking natural and anthropogenic forces: landscape pattern and processes in global urbanized deltas and lowlands. Zhifeng Wu, Paolo Tarolli, Xiuzhen Li Day Tuesday 2th Room U6-18

Symposium 15 -Toward a landscape-scale management of large carnivores in human-dominated areas. Olivia Dondina, Valerio Orioli, Alberto Meriggi Day Friday 5th Room U6-05

Symposium 16 - Data Science in environmental research, planning and evaluation – for a scalable multi-source environmental monitoring network. Lausch Angela Day Thursday 4th Room U6-1a

Symposium 17 - Metropolitan Landscapes. Resilient articulation of the interface between city, agriculture and nature promoting the quality of dwelling and ensure the human well-being within the metropolis. Antonella Contin, Domingo Sanchez Fuentes, Ramon Reyes *Day Tuesday 2nd Room U6-1a*

Symposium 18 - Temporal dynamics in landscape science: New applications and opportunities in social-ecological systems. Alexander Killion, Mario Torralba, Patrick Behrer, Jessica Gilbert, Adam Dixon Day Thursday 4th Room U6-05

Symposium 19 - Promoting Ecosystem Services for Sustainable Development Goals. Wenwu Zhao, Manish Kumar Goyal, Yihe Lu, Paolo Tarolli, Stefani Daryanto *Day Tuesday 2nd and Thursday 4th Room Aula Magna*

Symposium 20 - Challenges of Arid and Semi-Arid Landscapes in the Anthropocene: Searching for New approaches for Adaptation, Conservation, Planning and Management. Sima Fakheran, Wenjiang Liu, Xi Chen, Josef Senn Day Friday 5th Room Aula Magna

Symposium 22 (togheter with 48) - Land-use legacies and forest change: understanding the past to forecast the future. Matteo Garbarino, Peter Weisberg *Day Tuesday 2th Room U6-09* **Symposium 24 - Multiple roles for landscape ecology in future farming systems.** Diane Pearson, Richard Aspinall, Julian Gorman *Day Thursday 4th Room U6-10*

Symposium 26 - Application of novel remote sensing data and techniques to habitat and biological assessments. Bronwyn Price, Christian Ginzler, Janine Bolliger *Day Thursday 4th Room U6-09*

Symposium 27 - Working with Natural Processes: Co-benefits at the Landscape Scale. Jessica Neumann, Chris Short, Emma Shuttleworth Day Friday 5th Room U6-1d

Symposium 28 - Forest disturbances as drivers of tree species range shifts under global change. Juha Honkaniemi, Brian Buma Day Friday 5th Room U6-02

Symposium 29 - Good anthropocene practices in contributing landscape ecology. Discourses and perspectives on governance process towards resilience and adaptation of complex systems. Angela Colucci, Emma Puerari, Luca Sára Bródy Day Friday 5th Room U6-08

Symposium 30 - Mapping and monitoring farmland biodiversity and ecosystem services. Felix Herzog, Yunhui Liu, Majid Iravani, Tian Xiang Yue *Day Tuesday 2nd and Thursday 4th Room U6-02*

Symposium 31 - Biocultural Seascapes of the Anthropocene. Gloria Pungetti, Sun-Kee Hong Day Thursday 4th Room U6-06

Symposium 32 - Past, present, and future resilience of forest landscapes: Unpacking effects of multi-scale climate change. Rupert Seidl, Winslow D. Hansen *Day Friday 5th Room U6-1e*

Symposium 35 - Planning and design for sustainable and healthy cities: mainstreaming urban ecological measures beyond demonstration projects. Ina Saumel, Federica Larcher Day Friday 5th Room U6-1b

Symposium 36 - The importance of coppice forests for landscape diversity and the factors influencing the proportion and distribution of young growth stages. Debbie Bartlett, Valeriu-Norocel Nicolescu *Day Thursday 4th Room U6-1e*

Symposium 38 - 3-D landscape metrics and visualization techniques - applications in spatial planning, environmental assessment and participatory decision processes. Christine Fürst, Mihai Stupariu, Ileana Stupariu Day Friday 5th Room U6-06

Symposium 39 - The design of the contemporary cities through a green and blue infrastructure for Ecosystem services provision. Silvia Ronchi, Andrea Arcidiacono, Angela Colucci Day Tuesday 2th Room U6-1a

Symposium 40 - Challenge and opportunity in the creation of bee landscapes. Sabine van Rooij, Eveliene Steingrover, Arjen de Groot, Lawrence Jones-Walters *Day Thursday 4th Room U6-08*

Symposium 41 - Ecology, water and the city: strengthening water-sensitive planning with Nature-Based Solutions in urban contexts. Daniele La Rosa, Raffaele Pelorosso Day Friday 5th Room U6-07

Symposium 42 - Landscape monitoring: best practices and new developments for an integrated assessment of landscape change. Flurina Wartmann, Felix Kienast, Marcel Hunziker Day Thursday 4th Room U6-03

Symposium 43 - Planning with nature for sustainable landscape development: lessons-learned from around the world. Christian Albert, Zhifang Wang Day Friday 5th Room U6-04 Aula Martini

Symposium 45 - Conservation in the city. Heather Sander Day Tuesday 2th Room U6-06

Symposium 46 - Landscape trajectories during the long Anthropocene: dialogues between ecology and archaeology. Giuseppe Bazan, Angelo Castrorao Barba *Day Thursday* 4th *Room U6-12*

Symposium 47 - Biophysical Methods for the Quantification, Mapping and Assessment of Ecosystem Services. Bastian Steinhoff-Knopp, Benjamin Burkhard Day Friday 5th Room U6-03

Symposium 48 (together with 22) - The role of landscape experiments to inform large-scale habitat restoration. Kevin Watts, Kirsty Park, Elisa Fuentes-Montemayor Day Tuesday 2th Room U6-09

Symposium 49 - Challenges for subterranean landscape conservation in the world's karst regions. Claudia Canedoli, Chris Groves, Emilio Padoa-Schioppa Day Thursday 4th Room U6-07

Symposium 50 - Disturbance, degradation, and restoration in fragile ecosystems: Implications for resource distribution and ecosystem service. Junran Li, Sujith Ravi, Shiliang Liu, Yihe Lv Day Tuesday 2th Room U6-05

Symposium 51 - Modeling the structure and functioning of forest landscapes under changing climate and disturbance regimes. Giorgio Vacchiano, Heike Lischke, Paola Mairota, Rupert Seidl Day Thursday 4th Room U6-1f

Symposium 52 - Urban Sprawl: From Measurement to Management. Jochen Jaeger Day Thursday 4th Room U6-1d

Symposium 53 - Policy and governance innovation in agricultural landscapes: recent trends and future pathways towards enhanced sustainability and food security. José Muñoz-Rojas, Teresa Pinto-Correia, Rafael Mata-Olmo, Isabel Loupa-Ramos, Lone Kristensen *Day Tuesday 2th Room U6-1b*

Symposium 55 - Assessing the patterns and drivers of land-use intensity change. Robert Pazur, Matthias Bürgi, Alexander Prishchepov *Day Tuesday 2th Room U6-12*

Symposium 56 - Biodiversity spillover in fragmented landscapes and effects on ecosystem services provision and regulation. Andrea Larissa Boesing, Paula Ribeiro Prist *Day Tuesday 2th Room U6-1b*

Symposium 57 - Green Infrastructure as a way to rethink Ecological Landscape Planning. Camila Sant' Anna, Maria do Carmo De Lima Bezerra Day Friday 5th Room U6-09

Symposium 58 - Urbanisation. Concepts, methods and spatially explicit indicators. Luis Inostroza, Steward Pickett Day Thursday 4th Room U6-18

Symposium 59 - Understanding the capacity of Landscape connectivity and ecosystem integrity to supply multiple ecosystem services: insights into sustainable landscapes. Luque Sandra, Le Louarn Marine, van Dijk Jiska Day Thursday 4th Room U6-04

Symposium 60 - Implementing the Green Infrastructure Approach in Central Europe and beyond. Marco Neubert, Thomas Wrbka, Hana Skokanova, Henriette John *Day Thursday 4th Room U6-09*

Symposium 62 - The European Landscape Convention 20 years after: Achievements, Progresses, and Opportunities. Wei-Ning Xiang, Daniele La Rosa, Christian Albert *Day Thursday* 4th Room U6-1b

Symposium 63 – How is landscape ecology shaped by research policies?. Werner Rolf, Isabel Loupa-Ramos, Jonathan Porter, Veerle Van Eetvelde, Wenche Dramstad *Day Thursday 4th Room Aula Magna*

Symposium 64 - Deciphering environmental gradients in landscapes for a better understanding of biodiversity dynamics. Jacques Baudry, Angela Lausch, Paola Mairota Day Thursday 4th Room U6-10

Symposium 65 - **Innovating teaching and learning landscape ecology to address the challenges of the Anthropocene.** Veerle Van Eetvelde, Simona Grădinaru, Wenche Dramstad, Werner Rolf, Ileana Stupariu *Day Tuesday 2th Room U6-10*

Symposium 66 - The landscape approach - key to enhance sustainable land use in Europe and North-America as well? Bas Pedroli, Wenche Dramstad *Day Thursday 4th Room U6-1e*

Symposium 67 - Towards visionary peri-urban landscapes? Environmental governance mixes for sustainable periurbanization. Marcin Spyra, Christine Fürst, Tereza Aubrechtova, Alina Schürmann Day Tuesday 2th Room U6-1e

Symposium 69 - Satellite and UAV (Drone) systems for assessing and monitoring of ecological landscapes of Africa. Moses Azong, Henry Bulley, Jane Bemigisha, Yazidhi Bamutaze, Aniko Polo-Akpisso Day Thursday 4th Room U6-02

Symposium 70 - Seascape Ecology. Alessandra Savini, Simone Farina, Luca Fallati, Daniele Grech Day Tuesday 2th Room U6-1f

Symposium 71 - Synergistic Effects of Climate and Management on Biodiversity. Robert Scheller, Matthew Betts, Melissa Lucash Day Tuesday 2th Room U6-1e

Symposium 72 - Theoretical and practical challenges for planning landscape restoration. Cristian Echeverria *Day Thursday* 4th *Room U6-04*

Symposium 73 – Social theory and landscape ecology – Interpreting, explaining and modelling landscape management practices and decision-making in the Anthropocene. Andreas Aagaard Christensen, Veerle Van Eetvelde, Anna Hersperger, Terry Marsden, Matthias Buchecker *Day Friday 5th Room U6-10*

Symposium 74 - Biocultural Landscapes During the Anthropocene. Inocencio Jr. Buot, Regan Leonardus Kaswanto *Day Thursday 4th Room U6-06*

Session Anthropogenic Landscapes

Day Tuesday 2th Room U6-1d

Session Biodiversity Conservation

Day Tuesday 2th Room U6-03

Session Dynamic and Disturbances in Landscapes Day Friday 5th Room U6-1f Session Habitat Fragmentation and Landscape Connectivity Day Tuesday 2th Room U6-08 Session Landscape Metrics Day Thursday 4th Room U6-1c **Session Public Participation** Day Friday 5th Room U6-18 Session Remote Sensing and Landscape Ecology Day Friday 5th Room U6-1a Session Soil, Vegetation and Biodiversity Day Friday 5th Room U6-12 **Session Urban Forestry** Day Tuesday 2th Room U6-09 **Session Urban Planning** Day Thursday 4th Room U6-1f

								MONDAY	MONDAY 1 st JULY. 2019	019									
ROOM ->	Aula Magna	U6-02	N6-03	Aula Martini (U6-04)	0-05	06-06	U6-07	U6-08	60-9N	U6-10	U6-12	U6-13	U6-1a	U6-1b	U6-1c	U6-1d	U6-1e	U6-1f	U6-18
Morning 10:30 14:00									SIEP-IALE General assembly			Biocultural landscapes WG (12:00- 14:00)			IALE COUNCIL (13:00- 14:00)				
Morning 11:30 14:30/									Regis	Regist ration opening	ning								
4:30	Official congress opening																		
Afternoon 15:00 15:45	Plenary 1 Nagendra																		
15:45 16:15									U	COFFEE BREAK									
Afternoon 16:15 17:00	Plenary 2 Ellis																		
Afternoon 17:00 18:30	Opening cerimony IALE																		
18:30 19:00									Pd	Poster session 1	1								
18:00 19:00										APERITIF									
								TUES	TUESDAY 2 nd JULY, 2019	JLY, 2019									
ROOM ->	Aula Magna	U6-02	U6-03	Aula Martini (U6-04)	U6-05	U6-06	U6-07	U6-08	60-9N	U6-10	U6-12	U6-13	U6-1a	U6-1b	U6-1c	U6-1d	U6-1e	U6-1f	U6-18
Morning 08:30 10:00	Plenary																		
10:00 10:30									0	COFFEE BREAK	V								
Morning 10:30 12:30/12:45	Symp 19	Symp 30	Symp 10	Symp 09	Symp 50	Symp 45	Symp 13	Symp 11 S	Symp 22 (8.48)		Symp 55	Symp 14	Symp 17	Symp 53	Symp 02	Symp08	Symp 71	Symp 70	
12:30 14:00										LUNCH									Ecological processes journal meeting
Afternoon 14:00 15:30	Symp 19	Symp 30	Symp 10	Symp 09	Symp 50	Symp 45	Symp 13	Symp 11	Symp 22 (& 48)	Symp 65	Symp 55	Symp 14	Symp 39	Symp 56	Symp 02	Session Anthropogenic Landscapes	Symp 67		
15:30 16:00									0	COFFEE BREAK	~								
Afternoon 16:00 17:30/17:45	Symp 19	Symp 30	Session biodiversity conservation	Symp 09	Symp 50		Symp 13	Session Habitat Fragmentation	Session Urban forestry	Symp 65		Symp 14	Symp 39	Symp 56		Session Anthropogenic Landscapes	Symp 67		
17:30 19:00									Pd	Poster session 2	2								
Other events								IALE General Assembly (19:00/20:30)		Landscape ecology Journa Meeting (17:30- 19:30)									

																			1
								FRI	FRIDAY 5 th JULY, 2019	LY, 2019									
ROOM ->	Aula Magna	U6-02	U6-03	Aula Martini (U6-04)	U6-05	U6-06	U6-07	U6-08	U6-09	U6-10	U6-12	U6-13	U6-1a	U6-1b	U6-1c	U6-1d	U6-1e	U6-1f	U6-18
Morning 08:45 10:00	Plenary																		
10:00 10:30									0	COFFEE BREAK	ĸ								
Morning 10:30 12:30/12:45	Symp 20	Symp 28	Symp 47	Symp 43 Symp 15	Symp 15	Symp 38	Symp 41	Symp 29	Symp 57	Symp 73	Session soil, vegetation and biodiveristy	Session public participation Introduction	Session Remote sensing	Symp 35	Symp 07	Symp 27	Symp 32	Session Dynamic and disturbance	
										LUNCH									
Afternoon 14:00 15:30	Symp 20		Symp 47	Symp 43		Symp 38	Symp 41							Symp 35	Symp 07				
Afternoon 15:30 -16:00	Conclusion																		

	19:30	Other events	17:30 18:30	Afternoon 16:00 17:30/17.45	15:30 16:00	Afternoon 14:00 15:30	12:30 14:00	Morning 10:30 12:30/12.45	10:00 10:30	Morning 08:30 10:00	ROOM ->	
			Poster session 3	Symp 63	COFFEE BREAK	Symp 63	LUNCH	Symp 19		Plenary	Aula Magna	THURSDAY 4 th JULY, 2019
						Symp 69		Symp 30			U6-02	
				Symp 42		Symp 42		Symp 42			U6-03	
						Symp 72		Symp 59			Aula Martini (U6-04)	
				Symp 18		Symp 18		Symp 18 Symp 74			U6-05	
				Symp 31		Symp 74		Symp 74			U6-06	
	SOCIAL	5		Symp 03		Symp 03		Symp 49			U6-07	
		IALE Europe Meeting (17:30 -18:45)		Symp 12		Symp 12		Symp 40	COFFEE BREAK		U6-08	
	DINNER (At			Symp 60		Symp 60		Symp 26			U6-09	
	SOCIAL DINNER (At ALCATRAZ - Preservation required)			Symp 64		Symp 64		Symp 24			U6-10	
	reservation r					Symp 46		Symp 46			U6-12	
	equired)							Symp 58			U6-13	
				Symp 01		Symp 01		Symp 16			U6-1a	
				Symp 62		Symp05		Symp05			U6-1b	
								Session Landscape metrics			U6-1c	
				Symp 52		Symp 52		Symp 04			U6-1d	
				Symp 36		Symp 66		Symp 66			U6-1e	
				Symp 36 Symp 51		Symp 51		Session Urban planning			U6-1f	
11											U6-18	